C	C		C	
	STATE OF ALASKA DEPARTMENT OF HIGHWAYS	PAGE 98		
	EXISTING TRAIL SYSTEM			
	RAIL 1		·····	
	KATALLA-YAKTOGA SEE CONTINUING TRAIL 65-1 & 64 BEGINS IN T21S, R17E.	1		
and the second se	(1) A.R.C. MAP OF COPPER RIVER DISTRICT 1:500,0	AN 1924 (CORRECTED		
COUNCE	UP TO JAN 1943) (2) A.R.C.ANNUAL REPORT 1930; P	P 53.		
	THE TRAIL BEGINS AT CAPE YAKATAGA, MOVES SOUTHE COASTLINE CROSSING THE KALIAKH R., TSIVAT R., S GOING DOWN ALONG CAPE SUCKLING WHERE IT TURNS A FOLLOWING THE COAST CROSSING BY OKALEE SPIT, RU	EAL RIVER, ND MOVES N.E., STILL		
	CONTROLLER BAY TO CHILKAT, THEN CROSSING OVER T	O KATALLA		
QUADRANGLE 47 T	RAIL 2			
	LAWRENCE CREEK TO CLAYBLUFF PT. SEE CONTINUING	TRAIL 65-3		
IDENTIFICATION	1225, R20E-R23E			
	QUAD MAPS: BERING GLACIER 1959;1: 250,000 ICY B 1961;I: 250,000.	YAY		
	THE TRAIL BEGINS AT LAWRENCE CREEK (UMBRELLA RE COASTLINE SOUTHWEST MOVING INLAND TO CROSS BIG RIVER (AT THE LANDING AREA,) THEN TURNS UP NORT WATSON CREEK TO CLAYBLUFF POINT ( DRILLHOLE & C	RIVER AND PRIEST H WEST CROSSING		-
				_
<u> </u>			E	
			G	

0

C

C	C		C	
D	STATE OF ALASKA DEPARTMENT OF HIGHWAYS	PAGE 99		
Ε	XISTING TRAIL SYSTEM			
QUADRANGLE 50 TRAIL 1				
NAME NONE				
IDENTIFICATION TIOS R14W SM SOURCE				
	OM PORT CHATHAM ON THE WEST TO W	INDY BAY EAST.		
QUADRANGLE 50 TRAIL 2 NAME UNKNOWN				
IDENTIFICATION T65 R14W SM	SEC 12,13			
	US SURV. GEN. OFF. JUNEAU 5-17-1	19	and the second sec	
DESCRIPTION NOT SHOWN ON	QUAD.			
QUADRANGLE 50 TRAIL 3				
NAME NONE				
IDENTIFICATION T85 R14W SM				
SOURCE				
DESCRIPTION TRAIL RUNS FR DIRECTION.	OM SELDOVIA SLOUGH JUST SOUTH OF	TOWN IN A SOUTHERLY		
	1			
	German			

C	C		C	
	STATE OF ALASKA DEPARTMENT OF HIGHWAYS	PAGE 100	No.	
	EXISTING TRAIL SYSTEM			
QUADRANGLE 50 TRA	IL 4			
	ACTOR TRAIL			
IDENTIFICATION T4	,55 R12,13,14W_SM			
SOURCE				
DESCRIPTION TR	AIL FOLLOWS ANCHOR RIVER IN A NE DIRECTION			-
QUADRANGLE 50 TRA	IL 5			
NAME NO	NE			
IDENTIFICATION T5	S R13W SM			
SOURCE				
DESCRIPTION TR	AIL BEGINS AT TRACTOR TRAIL AND JOINS WITH UN WARD MOUNTAIN.	NIMPROVED DIRT ROAD		
	IL 6			
NAME NO	NE			
IDENTIFICATION T5	S R13W SM			
SOURCE				
DESCRIPTION TR	AIL FROM TRACTOR TRAIL TO BEAVER CREEK FLATS.			
(=	(		()	

C	C		C	
	STATE OF ALASKA DEPARTMENT OF HIGHWAYS	PAGE 101		
	EXISTING TRAIL SYSTEM			
QUADRANGLE 50	TDATI 7			
NAME	CARIBOU LAKE TRAIL			
	N T3,4S R10,11W SM			
SOURCE				
DESCRIPTION	TRAIL BEGINS IN MARSH WEST OF MOOSE CREEK AND ENDING AT CARIBOU LAKE.	RUNS IN A NE DIRECTION		· · · · · · · · · · · · · · · · · · ·
QUADRANGLE 50	TRAIL 8			
NAME	TRAIL TO LANDING STRIP			
IDENTIFICATIO	N_T4S_R10W			
SOURCE				
DESCRIPTION	TRAIL RUNS FROM EMERGENCY LANDING STRIP SW PAR FOX RIVER. TRAIL LEADS TO ISOLATED CABINS SOL	RALLELING WEST BANK OF		
QUADRANGLE 50	TRAIL 9			
NAME	NONE			
SOURCE	N T5S R14W SM			
DESCRIPTION	TRAIL FROM UNIMPROVED DIRT ROAD RUNNING NORTH	TO EPPERSON KNOB		
- 10 - 10 - 10 - 10 - 10 - 10 - 10 - 10				
(	9			

STATE OF ALASKA PAGE 102 DEPARTMENT OF HIGHWAYS EXISTING TRAIL SYSTEM QUADRANGLE 50 TRAIL 10 NAME HUMPY CREEK IDENTIFICATION T6S R11W SM (SELDOVIA C-4, C-3) SOURCE BUREAU OF SPORT FISHERIES DESCRIPTION FROM MOUTH OF HUMPY CREEK SOUTHEAST TO A LAKE AT 1136' FLEV. FOLLOWS HUMPY CREEK 5 + MILES QUADRANGLE 50 TRAIL 11 NAME UNKNOWN IDENTIFICATION SECT 25,26.30,35,36 T7S R13W SM SOURCE BUREAU OF SPORT FISHERIES DESCRIPTION EAST FROM ELDRED PASSAGE (SEC 35) TO MUD FLATS SOUTHEAST OF NEPTUNE BAY (SEC 30) 2 MILES QUADRANGLE 50 TRAIL 12 NAME UNKNOWN IDENTIFICATION SECT 11,12,1 T7S R12W SM SOURCE BUREAU OF SPORT FISHERIES DESCRIPTION LEAVES BIGHT IN NORTHEAST SHORE OF PETERSON BAY AND TRAVELS TO THE NARROWS BETWEEN ISMAILOF ISLAND & EHT MAINLAND 1.5 MILES

C	C		C	
	STATE OF ALASKA	PAGE 103	6	
	DEPARTMENT OF HIGHWAYS EXISTING TRAIL SYSTEM			
QUADRANGLE 50	TRAIL 13			
NAME	UNKNOWN			
IDENTIFICATIO	IN SECT 7 & 18 T7S R11W SM			
SOURCE	BUREAU SPORT FISHERIES			
DESCRIPTION	SOUTH ALONG SECTION LINE FROM LARGE BIGHT IN S	EC. 7 TO 1380' ELEV.	the same a second a to a second as a second as	
QUADRANGLE 50	TRAIL 14			
NAME	UNKNOWN			
	IN SECT 4,3 T7S R11W SM			
SOURCE	BUREAU OF SPORT FISHERIES			
DESCRIPTION	LEAVES EAST SHORE OF HALIBUT COVE AND TRAVELS	NORTHEAST 1 MILE		
QUADRANGLE 50	TRAIL 15			
NAME	UNKNOWN			
IDENTIFICATIO	N T7S RIIW SM			
SOURCE	BUREAU OF SPORT FISHERIES			
DESCRIPTION	BEGINS BY CABIN RUINS AT END OF HALIBUT COVE LA EAST. HEADS INTO HIGH COUNTRY 6-7 MILES	AGOON, DEPARTS SE BY	· · · · · · · · · · · · · · · · · · ·	
(	(		Ê	

Cier	STATE OF ALASKA	PAGE 104	C
	DEPARTMENT OF HIGHWAYS	PAGE 104	
	EXISTING TRAIL SYSTEM		
QUADRANGLE 50	TRAIL 16		
NAME	UNKNOWN		
IDENTIFICATION	T7S R11W SM (SECT 4)		
SOURCE	N. ELLIOTT		
DESCRIPTION	LEAVES NORTHEAST SHORE OF HALIBUT COVE GOES N	ORTHEAST 3/4 MILES.	
QUADRANGLE 50	TRAIL 17		
NAME	EAST KACHEMAK BAY #1		
IDENTIFICATION			
SOURCE	BUREAU OF SPORT FISHERIES	Carson Standard Car	
DESCRIPTION	BEGINS AT BEAR COVE (SEC 20) & HEADS NORTH TO SEC 17 & 20 1 MILE	SMALL LAKE FOUND IN	
QUADRANGLE 50	TRAIL 18		
NAME	NONE		
IDENTIFICATION	T3S R14W SM		
SOURCE			
DESCRIPTION	TRAIL LIES SOUTHEAST OF HAPPY VALLEY IN THE MA STARISKI CREEK	ARSH JUST NORTH OF	
			(

C.	C	
DEPARTMENT OF HIGHWAYS	GE 105	
EXISTING TRAIL SYSTEM		
50 TRAIL 20		
NUKA BAY TRAIL 1 1/4 MILES TRAIL		1 1. 1. <u>1</u> . <u>1</u> . <u>1</u> . <u>1</u> . <u>1</u> . <u>1</u> . <u>1</u>
CATION		
ARC - DISTRICT OPERATIONS 1926 REPORT (FIFTY YEARS OF HIGHWAY	S-PG 53	
ION ANNUAL REPORT OF ARC-1954, P 76 FROM TIDEWATER AT NUKA BAY (80 MILES SW OF SEWARD) UP LEFT LI	MIT OF	
LUKA RIVER TO ALASKA HILLS MINING CO. SUITABLE FOR PACK HORS DOUBLE ENDERS. BUILT 7 FOOT WIDE	ES &	
	DEPARTMENT OF HIGHWAYS EXISTING TRAIL SYSTEM 50 TRAIL 20 NUKA BAY TRAIL 1 1/4 MILES TRAIL CATION ARC - DISTRICT OPERATIONS 1926 REPORT (FIFTY YEARS OF HIGHWAY ION ANNUAL REPORT OF ARC-1954, P 76 FROM TIDEWATER AT NUKA BAY (80 MILES SW OF SEWARD) UP LEFT LI LUKA RIVER TO ALASKA HILLS MINING CO. SUITABLE FOR PACK HORS	DEPARTMENT OF HIGHWAYS EXISTING TRAIL SYSTEM 50 TRAIL 20 NUKA BAY TRAIL 1 1/4 MILES TRAIL CATION ARC - DISTRICT OPERATIONS 1926 REPORT (FIFTY YEARS OF HIGHWAYS-PO 53 ION ANNUAL REPORT OF ARC-1954, P 76 OF NITOEMATER AT NUKA BAY (80 MILES SW OF SEWARD) UP LEFT LIMIT OF LUKA RIVER TO ALASKA HILLS MINING CO. SUITABLE FOR PACK HORSES & DOUBLE ENDERS. BUILT 7 FOOT WIDE

C	C		C	
	STATE OF ALASKA DEPARTMENT OF HIGHWAYS	PAGE 106		
	EXISTING TRAIL SYSTEM			
QUADRANGLE 51 TRA	IL 1			
NAME IN	ISKIN PENN ROAD			
IDENTIFICATION T5	S, R22W, SM			
SOURCE IL	IAMNA QUAD (1946 - 1947)			
DESCRIPTION FR	OM CHINITNA BAY TO INISKIN OIL WELL SITE - H	HAUL ROAD		
QUADRANGLE 51 TRA	IL 2			
NAME NO	NDALTON TO NEWHALEN RIVER & NEWHALEN			
IDENTIFICATION T3	S., R32W. SM. ILIAMNA QUAD			
SOURCE 19	52 USGS QUAD			
DESCRIPTION FR	OM NONDALTON VIA WEST BANK OF NEWHALEN RIVER D THEN VIA PIONEER ROAD TO THE VILLAGE OF NE	R TO THE RIVER PORTAGE EWHALEN		
QUADRANGLE 51 TRA	IL 3			
NAME NOI	NDALTON - ILIAMNA TRAIL		and the second sec	
IDENTIFICATION T33	&4S, R32W SM			
SOURCE IL.	IAMNA QUAD (1952)			
DESCRIPTION FRO	OM NONDALTON TO ILIAMNA VIA EAST SIDE OF NEW	JHALEN RIVER		
	7		100	

(			C	
	STATE OF ALASKA DEPARTMENT OF HIGHWAYS	PAGE 107		
	EXISTING TRAIL SYSTEM			
QUADRANGLE 51 TRA	IL 4			
	IAMNA - PILE BAY	······································	, all destablished the second second	
IDENTIFICATION T4				
	IAMNA QUAD (1952)			
DESCRIPTION FR	OM ILIAMNA VIA NORTH SHORE OF LAKE ILIAMNA A	ND PEDRO TO PILE BAY		
QUADRANGLE 51 TRA	IL 5			
NAME PA	INT RIVER TRAIL			
IDENTIFICATION T1	2S, R30,31&32W SM			
SOURCE IL	IAMNA QUAD (1952)	and a second		
DESCRIPTION FR	OM KAMISHAK AT THE MOUTH OF THE MCNEIL RIVER E PAINT RIVER	TO THE HEAD OF		
QUADRANGLE 51 TRA	IL 6			
NAME PO	RTAGE CREEK TRAIL			
IDENTIFICATION T5	S, R24W SM			
	IAMNA QUAD (1952)	and and a second se		
DESCRIPTION FR	OM INISKIN BAY VIA PORTAGE CREEK TO CHINITNA	BAY		
			-	
	·			

C

C

C

C.

Ç

C

Ç,

C

E

STATE OF ALASKA PAGE 108 DEPARTMENT OF HIGHWAYS EXISTING TRAIL SYSTEM (-) QUADRANGLE 51 TRAIL 7 NAME NONDALTON TO OLD VILLAGE AT LAKE TELAQUANA SEE TRAIL 61-4 ( ) IDENTIFICATION T25, R33W SM TO TION, R27W SM SOURCE ILIAMNA & LAKE CLARK QUADS (1946) ()DESCRIPTION FROM THE VILLAGE OF NONDALTON, NORTHERLY TO LONG LAKE, KOKSETNA RIVER TO CONNECT TO NATIVE TRAIL TO OLD VILLAGE QUADRANGLE 51 TRAIL 8 NAME NONE IDENTIFICATION T.105. R.37,38W. SM SOURCE U.S.G.S. ILIAMNA QUAD DESCRIPTION FROM ILIAMNA LAKE S.E. ALONG PECKS CREEK QUADRANGLE 51 TRAIL 9 NAME NONE SEE TRAIL 52-3 IDENTIFICATION T.105. R.39,40W. SM SOURCE USGS ILIAMNA QUAD 1957 DESCRIPTION TRAIL BEGINS AT ILIAMNA LAKE AND RUNS SW ALONG KVICHAK RIVER. 0

PAGE 109 DEPARTMENT OF HIGHMAYS EXISTING TRAIL SYSTEM           QUADRANOLE       52       TRAIL       1         NAME       MANKKOTAK TO DILLINGHAM MINTER TRAIL SEE TRAIL 53-6         IDENTIFICATION       TISS, RS7M 5.M.         SOURCE       QUAD & LOCAL RESIDENTS         DESCRIPTION       MANKKA TO DILLINGHAM KINTER TRAIL SEE TRAIL 43-6         QUADRANGLE       52       TRAIL         QUADRANGLE       52       TRAIL         NAME       DILLINGHAM TO NAKNEK MINTER TRAIL SEE TRAIL 41-1         IDENTIFICATION       DILLINGHAM TO NAKNEK MINTER TRAIL SEE TRAIL 41-1         IDESCRIPTION       DILLINGHAM VIA PORTAGE CREEK, NAKEEN, KOGGIUNG TO NAKNEK         QUADRANGLE       52       TRAIL         MAME       MAKEEN TO IOLUGIG MINTER TRAIL SEE TRAILS 41-5 51-9         IDENTIFICATION       DILLINGHAM QUAD         SOURCE       QUAD & LOCAL RESIDENTS         DESCRIPTION       FROM NAKEEN VIA LEVELOCK TO IOLUGIG	C		C		C	
QUADRANGLE         52         TRAIL         1           NAME         MANDKOTAK TO DILLINGHAM WINTER TRAIL SEE TRAIL 53-6	N		STATE OF ALASKA DEPARTMENT OF HIGHWAYS	PAGE 109	No.	
NAME       MANOKOTAK TO DILLINGHAM WINTER TRAIL SEE TRAIL 53-6         IDENTIFICATION       TISS. R57M S.M.         SOURCE       QUAD & LOCAL RESIDENTS         DESCRIPTION       MANOKOTAK TO DILLINGHAM         QUADRANGLE       52       TRAIL 2         NAME       DILLINGHAM YAKNEK WINTER TRAIL SEE TRAIL 41-1         IDENTIFICATION       DILLINGHAM YAKNEK QUADS         SOURCE       QUADRAMOLE         52       TRAIL 3         NAME       NAKEEN TO IGLIGIG WINTER TRAIL SEE TRAILS 41-5 51-9         IDENTIFICATION       DILLINGHAM QUAD         SOURCE       QUAD A LOCAL RESIDENTS         DESCRIPTION       FROM MAKEEN VIA LEVELOCK TO IGIUGIG						
NAME       MANOKOTAK TO DILLINGHAM WINTER TRAIL SEE TRAIL 53-6         IDENTIFICATION       TISS. R57M S.M.         SOURCE       QUAD & LOCAL RESIDENTS         DESCRIPTION       MANOKOTAK TO DILLINGHAM         QUADRANGLE       52       TRAIL 2         NAME       DILLINGHAM YAKNEK WINTER TRAIL SEE TRAIL 41-1         IDENTIFICATION       DILLINGHAM YAKNEK QUADS         SOURCE       QUADRAMOLE         52       TRAIL 3         NAME       NAKEEN TO IGLIGIG WINTER TRAIL SEE TRAILS 41-5 51-9         IDENTIFICATION       DILLINGHAM QUAD         SOURCE       QUAD A LOCAL RESIDENTS         DESCRIPTION       FROM MAKEEN VIA LEVELOCK TO IGIUGIG	QUADRAN	GLF 52	TRATE			
IDENTIFICATION TI3S, R57M S.M. SOURCE QUAD & LOCAL RESIDENTS DESCRIPTION MANDOTAK TO DILLINGHAM QUADRANGLE 52 TRAIL 2 NAME DILLINGHAM TO NAKNEK MINTER TRAIL SEE TRAIL 41-1 IDENTIFICATION DILLINGHAM VIA MAKNEK QUADS SOURCE QUADS DESCRIPTION DILLINGHAM VIA PORTAGE CREEK, NAKEEN, KOGGIUNG TO NAKNEK QUADRANGLE 52 TRAIL 3 NAME NAKEEN TO IGIUGIG MINTER TRAIL SEE TRAILS 41-5 51-9 IDENTIFICATION DILLINGHAM QUAD SOURCE QUAD & LOCAL RESIDENTS DESCRIPTION FROM NAKEEN VIA LEVELOCK TO IGIUGIG				-6		
DESCRIPTION       MANDKOTAK ID DILLINGHAM         QUADRANGLE       52       TRAIL       2         NAME       DILLINGHAM IO NAKNEK WINTER TRAIL SEE TRAIL 41-1       IDENTIFICATION       DILLINGHAM & NAKNEK QUADS         SOURCE       QUADS       DESCRIPTION       DILLINGHAM VIA PORTAGE CREEK, NAKEEN, KOGGIUNG TO NAKNEK         QUADRANGLE       52       TRAIL       3         NAME       NAKEEN TO IGIUGIO WINTER TRAIL SEE TRAILS 41-5 51-9         IDENTIFICATION       DILLINGHAM QUAD         SOURCE       QUAD & LOCAL RESIDENTS         DESCRIPTION       FROM NAKEEN VIA LEVELOCK TO IGIUGIG		IDENTIFICATION		-		
QUADRANGLE       52       TRAIL 2         NAME       DILLINGHAM 10 NAKNEK WINTER TRAIL SEE TRAIL 41-1         IDENTIFICATION       DILLINGHAM 2 NAKNEK QUADS         SOURCE       QUADS         DESCRIPTION       DILLINGHAM VIA PORTAGE CREEK, NAKEEN, KOGGIUNG TO NAKNEK         QUADRANGLE       52       TRAIL 3         NAME       NAKEEN TO IGIUGIG MINTER TRAIL SEE TRAILS 41-5 51-9         IDENTIFICATION       DILLINGHAM QUAD         SOURCE       QUAD & LOCAL RESIDENTS         DESCRIPTION       FROM NAKEEN VIA LEVELOCK TO IGIUGIG		SOURCE	QUAD & LOCAL RESIDENTS			
NAME       DILLINGHAM TO NAKNEK WINTER TRAIL SEE TRAIL 41-1         IDENTIFICATION       DILLINGHAM & NAKNEK QUADS         SOURCE       QUADS         DESCRIPTION       DILLINGHAM VIA PORTAGE CREEK, NAKEEN, KOGGIUNG TO NAKNEK         QUADRANGLE       52         TRAIL       3         NAME       NAKEEN TO IGIUGIG MINTER TRAIL SEE TRAILS 41-5 51-9         IDENTIFICATION       DILLINGHAM QUAD         SOURCE       QUAD & LOCAL RESIDENTS         DESCRIPTION       FROM NAKEEN VIA LEVELOCK TO IGIUGIG		DESCRIPTION	MANOKOTAK TO DILLINGHAM			
IDENTIFICATION DILLINGHAM & NAKNEK QUADS SOURCE QUADS DESCRIPTION DILLINGHAM VIA PORTAGE CREEK, NAKEEN, KOGGIUNG TO NAKNEK QUADRANGLE 52 TRAIL 3 NAME NAKEEN IO IGIUGIG WINTER TRAIL SEE TRAILS 41-5 51-9 IDENTIFICATION DILLINGHAM QUAD SOURCE QUAD & LOCAL RESIDENTS DESCRIPTION FROM NAKEEN VIA LEVELOCK TO IGIUGIG	QUADRAN	GLE 52	TRAIL 2			
SOURCE     QUADS       DESCRIPTION     DILLINGHAM VIA PORTAGE CREEK, NAKEEN, KOGGIUNG TO NAKNEK       QUADRANGLE     52     TRAIL     3       NAME     NAKEEN TO IGIUGIG WINTER TRAIL SEE TRAILS 41-5 51-9       IDENTIFICATION     DILLINGHAM QUAD       SOURCE     QUAD & LOCAL RESIDENTS       DESCRIPTION     FROM NAKEEN VIA LEVELOCK TO IGIUGIG		NAME	DILLINGHAM TO NAKNEK WINTER TRAIL SEE TRAIL 41-1			
DESCRIPTION DILLINGHAM VIA PORTAGE CREEK, NAKEEN, KOGGIUNG TO NAKNEK          QUADRANGLE       52       TRAIL       3         NAME       NAKEEN TO IGIUGIG WINTER TRAIL SEE TRAILS 41-5 51-9         IDENTIFICATION       DILLINGHAM QUAD         SOURCE       QUAD & LOCAL RESIDENTS         DESCRIPTION       FROM NAKEEN VIA LEVELOCK TO IGIUGIG		IDENTIFICATION	DILLINGHAM & NAKNEK QUADS			
QUADRANGLE 52 TRAIL 3 NAME NAKEEN ID IGIUGIG WINTER TRAIL SEE TRAILS 41-5 51-9 IDENTIFICATION DILLINGHAM QUAD SOURCE QUAD & LOCAL RESIDENTS DESCRIPTION FROM NAKEEN VIA LEVELOCK TO IGIUGIG						
NAME       NAKEEN ID IGIUGIG WINTER TRAIL SEE TRAILS 41-5.51-9         IDENTIFICATION       DILLINGHAM QUAD         SOURCE       QUAD & LOCAL RESIDENTS         DESCRIPTION       FROM NAKEEN VIA LEVELOCK TO IGIUGIG		DESCRIPTION	DILLINGHAM VIA PORTAGE CREEK, NAKEEN, KOGGIUNG TO	NAKNEK		
IDENTIFICATION DILLINGHAM QUAD SOURCE QUAD & LOCAL RESIDENTS DESCRIPTION FROM NAKEEN VIA LEVELOCK TO IGIUGIG	QUADRAN	GLE 52	TRAIL 3			
SOURCE QUAD & LOCAL RESIDENTS DESCRIPTION FROM NAKEEN VIA LEVELOCK TO IGIUGIG		NAME	NAKEEN TO IGIUGIG WINTER TRAIL SEE TRAILS 41-5 51-	-9		
DESCRIPTION FROM NAKEEN VIA LEVELOCK TO IGIUGIG		IDENTIFICATION	DILLINGHAM QUAD			
		SOURCE	QUAD & LOCAL RESIDENTS			
		DESCRIPTION	FROM NAKEEN VIA LEVELOCK TO IGIUGIG			
	a na anna 1770 anna 1					
	(		(***		A	

C	C.		C	
	STATE OF ALASKA DEPARTMENT OF HIGHWAYS	PAGE 110	have -	
	EXISTING TRAIL SYSTEM			
QUADRANGLE 52 NAME	NONE	·····		
	ION T,105. R,56W.			
SOURCE	U.S.G.S. DILLINGHAM QUAD			
DESCRIPTION	TRAIL FROM LANDING AREA TO LAKE			
QUADRANGLE 52	TRAIL 5			
NAME	NONE SEE TRAIL 41-6			
IDENTIFICATI	ON			
SOURCE	USGS 1952			
DESCRIPTION	TRAILS BEGINS AT THE CANNERY ON COFFEE CREEK CH NORTHERLY ALONG THE EAST BANK OF THE KVICHEK RI	ANNEL AND RUNS		
(	(		(=	

C.	C		C	
	STATE OF ALASKA DEPARTMENT OF HIGHWAYS	PAGE 111		
	EXISTING TRAIL SYSTEM			
QUADRANGLE 53 T	RAIL 1			
NAME	BETHEL - GOODNEWS BAY - WINTER TRAIL SEE TRAIL !	54-2		
IDENTIFICATION	GOODNEWS QUAD		,	
SOURCE	QUAD & LOCAL RESIDENTS, 1927 ARC REPORT ARC ANNUAL REPORT 1954 PAGE 74			
DESCRIPTION	BETHEL TO GOODNEWS ALSO BETHEL TO QUINHAGAK TO	GOODNEWS BAY		
QUADRANGLE 53 T	RAIL 2			
	JACKSMITH BAY - GOODNEWS - SUMMER TRAIL			
IDENTIFICATION	GOODNEWS QUAD			
SOURCE	DAU			
DESCRIPTION	FROM JACKSMITH BAY VIA TWIN MIN TO GOODNEWS TRA	۱L		
QUADRANGLE 53 T	RAIL 3			
NAME	GOODNEWS TO PLATINUM WINTER TRAIL			
IDENTIFICATION	GOODNEWS QUAD			
SOURCE	QUAD ARC ANNUAL REPORT 1954 PAGE 74		9 - 1995 - 999 - 999 - 999 - 999 - 999 - 999 - 999 - 999 - 999 - 999 - 999 - 999 - 999 - 999 - 999 - 999 - 999	
DESCRIPTION	ROM GOODNEWS TO PLATINUM			
and the second				
(			(	

Ċ

()

C

C

0

0

C

C

C

Ģ

C	C		C	
	STATE OF ALASKA DEPARTMENT OF HIGHWAYS	PAGE 112		
	EXISTING TRAIL SYSTEM	· · · · · · · · · · · · · · · · · · ·		
QUADRANGLE 53	TRAIL 4			
NAME	GOODNEWS TO AROLIK RIVER MINING AREA			
IDENTIFICATION	GOODNEWS QUAD		annagend - y tyle official -	
SOURCE	QUAD			
DESCRIPTION	FROM GOODNEWS TO BARNUM VIA WAGON ROAD AND ON TO AREA VIA SUMMER & WINTER TRAIL	AROLIK RIVER MINING		
QUADRANGLE 53	TRAIL 5			
NAME	BARNUM - SLATE CREEK			
IDENTIFICATION	GOODNEWS QUAD			
SOURCE	QAUQ			
DESCRIPTION	FROM BARNUM TO SLATE CR. MINING AREA			
QUADRANGLE 53	TRAIL 6			
NAME	GOODNEWS - TOGIAK - MANOKOTAK WINTER TRAIL SEE	TRAILS 40-2, 52-1		
IDENTIFICATION	GOODNEWS QUAD			
SOURCE	QUAD & 1927 ARC ANNUAL REPORT ARC ANNUAL REPORT			
DESCRIPTION	FROM GOODNEWS BAY VIA TOGIAK AND TWIN HILLS TO I SPUR TO MANOKOTAK	DILLINGHAM WITH A		
( and see	(		(	

C	C	C	C
	STATE OF ALASKA PAGE 113 DEPARTMENT OF HIGHWAYS		(
	EXISTING TRAIL SYSTEM		
QUADRANGLE	53 TRAIL 7		(
NAM	E TOGIAK TO UNGALIKTHLUK WINTER TRAIL SEE TRAIL 39-2		(
	NTIFICATION GOODNEWS QUAD		
SOUL	RCE QUAD CRIPTION TOGIAK TO UNGALIKTHLUK		(
			. (
			(
			(
			(
			(
20 - 10 - 10 - 10 - 10 - 10 - 10 - 10 -			(
			(
			(
			(
			(
		0	

C	STATE OF ALASKA	PAGE 114	
	DEPARTMENT OF HIGHWAYS		
	EXISTING TRAIL SYSTEM		
QUADRANGLE	54 TRAIL 1		3
NAME	NIGHTMUTE TO BETHEL SEE TRAILS 58-3 58-4		
	ATION KUSKOKWIN BAY QUAD		
SOURCE	LOCAL RESIDENTS & MISSIONARY FROM CHEFORNAK		
DESCRIPTI	DN FROM NIGHTMUTE VIA CHEFORNAK, KIPNUK, KWIGILLINGO TUNTUTULIAK TO BETHEL-WINTER TRAIL	K, KONGIGANAK &	
QUADRANGLE	54 TRAIL 2		
NAME	BETHEL-GOODNEWS BAY WINTER TRAIL SEE TRAILS 58-6	53-1	
IDENTIFIC	TION T3S R74W		
SOURCE	QUAD		
DESCRIPTI	DN BETHEL TO GOODNEWS BAY		
	-		

6			r	
	STATE OF ALASKA	PAGE 115		
	DEPARTMENT OF HIGHWAYS			
	EXISTING TRAIL SYSTEM		· · · · · · · · · · · · · · · · · · ·	
QUADRANGLE 55 TRAIL	1			
NAME NONE				
IDENTIFICATION T4,55	R98W SM			
SOURCE USGS CA	PE MENDENHALL QUAD			
DESCRIPTION TRAIL F SW TO M	ROM TWO LAKES T5S R98W NE TO DUCHIKT	HLUK BAY MOUTH THEN		
SW 10 14	акол			
QUADRANGLE 55 TRAIL	2			
NAME NONE				
IDENTIFICATION T2,3,5	R96W SM			
SOURCE USGS CA	PE MENDENHALL QUAD			
DESCRIPTION TRAIL R	UNS NORTH-SOUTH DIRECTION BETWEEN UNNAI	MED LAKES AND RIVERS.		
QUADRANGLE 55 TRAIL	3			
NAME NONE				
IDENTIFICATION T3S R9	6W SM			
SOURCE USGS CA	PE MENDENHALL QUAD			
DESCRIPTION TRAIL R	UNS NORTH-SOUTH CONNECTING UNNAMED LAK	ES.		
	(		(	
- Comment	Constant of Consta		and the second s	

	C	C		C	(
		STATE OF ALASKA DEPARTMENT OF HIGHWAYS	PAGE 116	-	(
		EXISTING TRAIL SYSTEM		-	
QUA	DRANGLE 55 T	RAIL 4			
		NONE			
		T35 R95,96W SM			
		USGS CAPE MENDENHALL QUAD			
QUA		TRAIL RUNS SW TO NE CONNECTING UNNAMED LAKES IN RAIL 5	LAKEA.		
		NONE			
	IDENTIFICATION	T3S R96W SM			
		USGS CAPE MENDENHALL QUAD			*** fan i re
	DESCRIPTION	TRAIL RUNS EAST-WEST CONNECTING UNNAMED LAKES I NAKOOYTOOLEKMINT SITE.	N AREA JUST NORTH OF		
				(	

C	C		C	
	STATE OF ALASKA DEPARTMENT OF HIGHWAYS	PAGE 117		
	EXISTING TRAIL SYSTEM			
QUADRANGLE 57	TRAIL 1			
NAME	TANUNAK TO TOKSOOK BAY			
IDENTIFICATION	T6N R89W SM			
SOURCE	AREA RESIDENTS			
DESCRIPTION	FROM THE VILLAGE TO TANUNAK TO THE VILLAGE OF T SEASON TRAIL	OKSOOK BAY, ALL		
QUADRANGLE 57	IRAIL 2			
NAME	TOKSOOK BAY TO NIGHTMUTE SEE TRAIL 58-1			
IDENTIFICATION	T5N R89W SM			
SOURCE	LOCAL RESIDENTS			
DESCRIPTION	FROM TOKSOOK BAY TO NIGHTMUTE SUMMER AND WINTER	TRAIL		
QUADRANGLE 57	TRAIL 3			
NAME	NONE		ne e <sup>n</sup> d'a construction de la construcción de	-
IDENTIFICATION	T3N R98,99W SM			
SOURCE	USGS NUNIVAK IS QUAD 1954			
DESCRIPTION	TRAIL LEADS FROM LANDING AREA EAST BY NE TO SHO	AL BAY.		
				+
122			100	

C	STATE OF ALASKA	PAGE 118	C	
	DEPARTMENT OF HIGHWAYS EXISTING TRAIL SYSTEM			
QUADRANGLE 57 NAME	NONE			
IDENTIFICATION SOURCE	T1,2S R95,96W USGS NUNIVAK IS QUAD 1954			
DESCRIPTION	TRAIL BEGINS AT INGRIMIUT CAMP SITE TIS R96W RU	INS_SOUTH_PAST_TWIN		
	MTN THEN SE TO ETOLIN STRAIT ENDING IN T2S R95W	4		
(==			(	

C	C		C	
	STATE OF ALASKA DEPARTMENT OF HIGHWAYS	PAGE 119	August -	
	EXISTING TRAIL SYSTEM			
QUADRANGLE 58 TRAI	L1			
NAME TOK	SOOK BAY TO NIGHTMUTE SEE TRAIL 57-2			
IDENTIFICATION T5N	R89 W SM			
SOURCE LOC	AL RESIDENTS			
DESCRIPTION FRO	<u>M_TOKSOOK_TO_NIGHTMUTE_SUMMER_&amp;_WINTER_TRAI</u>	L	ануу нуу таан аймаан араан уулуу таймаан аймаан	
QUADRANGLE 58 TRAI	L 2			
NAME NIG	HTMUTE TO NEWTOK			
IDENTIFICATION T5N	R86,87W SM			
SOURCE USG	S BAIRD INLET QUAD			
	IL BEGINS AT NIGHTMUTE AND RUNS GENERALLY IN NEWTOK CROSSING THE NINGLICK RIVER.	N NE TO NW DIRECTION		
QUADRANGLE 58 TRAI	L 3			
NAME NIG	HTMUTE TO BETHEL SEE TRAILS 54-1			
IDENTIFICATION BAI	RD INLET QUAD			
SOURCE LOC 195	AL RESIDENTS AND MISSIONARY FROM CHEFORNAK 4 PAGE 75 REFERS TO SECTION OF TRAIL FROM P	ARC ANNUAL REPORT KINAK-KIPNUK		
DESCRIPTION FRO	M NIGHTMUTE VIA CHEFORNAK, KIPNUK, KWIGILLIM TUTULIAK TO BETHEL-WINTER TRAIL	NGOK, KONGIGANAK AND		
101	TOTOLIAR TO DETREE WIRTER TRAIL			
(******	(1.1.1.1.1.1.1.1.1.1.1.1.1.1.1.1.1.1.1.			

STATE OF ALASKA PAGE 120 DEPARTMENT OF HIGHWAYS EXISTING TRAIL SYSTEM QUADRANGLE 58 TRAIL 4 NAME CHEFORNAK TO TUNTUTULIAK W/SPUR TO KIPNUK SEE TRAIL 54-1 IDENTIFICATION BAIRD INLET QUAD SOURCE LOCAL RESIDENTS & MISSIONARY @ CHEFORNAK ARC ANNUAL REPORT 1954 PAGE DESCRIPTION 75 FOR SECTION OF TRAIL FROM TUNTUTULIAK TO KIPNUK. FROM CHEFORNAK TO TUNTUTULIAK WITH A SPUR TO KIPNUK-WINTER TRAIL. QUADRANGLE 58 TRAIL 5 NAME KASIGLUK TO BETHEL SEE TRAIL 59-2 IDENTIFICATION BAIRD INLET QUAD T9N, R74W SM SOURCE LOCAL RESIDENTS & QUAD ARC ANNUAL REPORT 1954 PAGE 75 DESCRIPTION FROM KASIGLUK VIA NUNAPITCHUK TO BETHEL-WINTER TRAIL QUADRANGLE 58 TRAIL 6 NAME BETHEL-GOODNEWS BAY WINTER TRAIL SEE TRAILS 54-2 59-3 IDENTIFICATION BAIRD INLET QUAD SOURCE LOCAL RESIDENTS & QUAD ARC ANNUAL REPORT 1923 PART II PAGES 38 & 40 DESCRIPTION FROM BETHEL VIA NAPARSKAK EEK AND QUINHAGAK TO GOODNEWS BAY

C	C		C
	STATE OF ALASKA DEPARTMENT OF HIGHWAYS	PAGE 121	
	EXISTING TRAIL SYSTEM		
QUADRANGLE 59 TRAIL 1			
NAME TUNTUTULI.	AK TO BETHEL SEE TRAIL 58-3		
IDENTIFICATION T7N R71W	SM		
SOURCE LOCAL RES	IDENTS & QUAD ARC ANNUAL REPORT 19	54 P 75 FOR SECTION OF	
DESCRIPTION TRAIL FROM FROM TUNTI	<u>M JOHNSON RIVER-KINAK TRAIL 92T</u> UTULIAK TO BETHEL-WINTER TRAIL		
QUADRANGLE 59 TRAIL 2			
NAME BETHEL TO	KASIGLUK SEE TRAIL 58-5		
IDENTIFICATION BETHEL QU	AD		1111 - F
SOURCE LOCAL RES	IDENTS & QUAD		
DESCRIPTION BETHEL TO	KASIGLUK		
QUADRANGLE 59 TRAIL 3			
NAME BETHEL TO	GOODNEWS BAY WINTER TRAIL SEE TRAIL	58-6	,
IDENTIFICATION BETHEL, BA	AIRD INLET & GOODNEWS QUAD		
SOURCE LOCAL RESI	IDENTS & QUADS		
DESCRIPTION BETHEL TO	GOODNEWS		
		,	
		State of the state	

C	C		C	
	STATE OF ALASKA DEPARTMENT OF HIGHWAYS	PAGE 122		
	EXISTING TRAIL SYSTEM			
QUADRANGLE 59	TRAIL 4			
NAME IDENTIFICATIO	BETHEL-TULUKSAK SEE TRAIL 73-4 44 MILES TRAIL			
SOURCE DESCRIPTION	ARC ANNUAL REPORT 1927, P 40-44 MILES USGS 1:250 Bethel to tuluksak	,000 ED 1950		
QUADRANGLE 59	TRAIL 5			
NAME IDENTIFICATIO	TULUKSAK-BEAR CREEK SEE TRAIL 73-5			
SOURCE DESCRIPTION	ARC ANNUAL REPORT 1927 P 40 ROUTE 920 USGS 1:25 9 MILES EAST TUKUKSAK ON THE TUKUKSAK RIVER ( AT			
QUADRANGLE 59	BUILDING) EASTERLY TO NYAC. 32 MILES TRAIL 6			
NAME	UPPER LANDING BEAR CREEK SEE TRAIL 73-6 N ARC ANNUAL REPORT 1954 P75, ROUTE 92Q USGS 1:63	360 ED 1954		
SOURCE DESCRIPTION	13 MILES E, SE TUKUKSAK ON THE TUKUKSAK RIVER, U			
	JOIN #05 IN TION R62W SM			
				-
				-

C			C	
	STATE OF ALASKA DEPARTMENT OF HIGHWAYS	PAGE 123	Access to the second se	
•	EXISTING TRAIL SYSTEM			
QUADRANGLE 59				
NAME IDENTIFICATI	MARVEL CREEK TRAIL SEE TRAIL 73-7			
SOURCE Description	ARC ANNUAL REPORT 1954 P 74, ROUTE 92MA USGS 1:	250,000 ED 1950		
QUADRANGLE 59	TRAIL 8			
NAME	AKIAK - CANYON CREEK 45 MILES TRAIL			
IDENTIFICATI				1
SOURCE	ARC ANNUAL REPORT 1927, P40. ROUTE 92N (LOCATION AS PER MAP IN ABOVE REPORT) ARC ANNUAL REPORT 1954, P74. ROUTE 92N			
DESCRIPTION				
QUADRANGLE 59	TRAIL 9			
NAME IDENTIFICATI	AKIAKCHAK-OHOGAMUTE SEE TRAIL 73-9			
	ARC ANNUAL REPORT 1954, P74, RTE 92C USGS 1:250	,000, ED 1950		
DESCRIPTION		•		
		/		
				2
		1		
(	(		(	

	C	STATE OF ALASKA	PAGE 124	. C	(
		DEPARTMENT OF HIGHWAYS	FAGE 124		(
		EXISTING TRAIL SYSTEM	and a construction of the second s		
ହା	ADRANGLE 59	TRAIL 10			
	NAME IDENTIFICATION	AKIAK-RUSSIAN MISSION SEE TRAIL 73-8 75 MILES			
	SOURCE	ARC ANNUAL REPORT 1927, P40, RTE 92C USGS 1:25	0,000, ED 1950		
	DESCRIPTION	AKIAK ON KUSKOKWIM RIVER TO RUSSION MISSION ON	YUKON RIVER		
			,		
				· Contraction of the second se	

STATE OF ALASKA PAGE 125 DEPARTMENT OF HIGHWAYS EXISTING TRAIL SYSTEM QUADRANGLE 60 TRAIL 1 NAME SLEETMUTE-TAYLOR MTS MINE TRAIL APPROX 70 MI WINTER TRAIL SEE TRAIL 72-4 IDENTIFICATION TION R45W SOURCE USGS QUADS TAYLOR MTS 1954, SLEETMUTE 1954 DESCRIPTION TAYLOR MTS. MINE IS THE SOUTHERN TERMINUS. TRAIL GOES STRAIGHT NORTH TO SLEETMUTE. QUADRANGLE 60 TRAIL 2 NAME TIMBER CREEK-BEAVER CREEK SEE TRAIL 72-8 IDENTIFICATION T8N R54W SM SOURCE USGS QUADS TAYLOR MTS. 1951, 1954 DESCRIPTION FROM BEAVER CR LANDING AREAS NORTH AROUND FLAT TOP MTN ON ITS WEST SLOPE TO TIMBER CREEK. DOWN TIMBER CR TO THE ANIAH RIVER. THE TRAIL TERMINATES WHEN IT INTERSECTS THE MARVEL CR TRAIL (#07) IN THE RUSSIAN MISSION QUAD. #81.

C	C		C	
	STATE OF ALASKA DEPARTMENT OF HIGHWAYS	PAGE 126		
	EXISTING TRAIL SYSTEM			
QUADRANGLE 61	TRAIL 1			
NAME	NATIVE TRAIL TO OLD VILLAGE			
IDENTIFICATION	T.3,4,5,6,7,8,9,10N. R.26,27,28W. SM		······································	
SOURCE	USGS LAKE CLARK QUAD.			
DESCRIPTION	TRAIL BEGINS AT CABINS ON WEST BANK OF PORTAGE OF CREEK T.3N R.27W. AND RUNS IN A GENERAL NOR OLD VILLAGE ON WEST SHORE OF LAKE TELAQUANA WH T.10N. R.27W.	RTHERLY DIRECTION TO		
QUADRANGLE 61	TRAIL 2			
NAME	NATIVE TRAIL			
IDENTIFICATION	T.8,9N. R.27W. SM			
SOURCE	USGS LAKE CLARK QUAD 1958			
DESCRIPTION	TRAIL FORMS A LOOP AND CONNECTS TO NATIVE TRAI AT T.9N. R.27W. THE LOOP IS ABOUT 10 MILES LON	IL AT T.8N. R.27W. AND		
	(		(	

 $\mathbf{C}$ 

G

C

0

C

C

C

()

	C	C		C	
		STATE OF ALASKA DEPARTMENT OF HIGHWAYS	PAGE 127	Neg.	
		EXISTING TRAIL SYSTEM			
QUAL	DRANGLE 61	TRAIL 3			
	NAME	NATIVE TRAIL			
	IDENTIFICATION	T.3,4,5,6N R.28,29,30,31,32W. SM			
	SOURCE	USGS LAKE CLARK QUAD 1958			
	DESCRIPTION	SOUTH TO SW DIRECTION CLOSE TO THE KOKESTNA RIVI	28W. AND RUNS IN A ER AND ENDS AT A		
		POINT IN T.3N. R.32W.			
QUAI	DRANGLE 61	TRAIL 4			
	NAME	NONE SEE TRAIL 51-7			
		T.3,2,1N. R.32,33,34 W T.1,25. R.33,34 W			
	SOURCE	USGS LAKE CLARK QUAD 1968			
	DESCRIPTION	TRAIL CONNECTS TO TRAIL 03 T.3N R.32 W. AND RUN WEST SHORE OF LONG LAKE THEN CONTINUES SE TO NON R.33 W. WHERE TRAIL ENDS	S SOUTH AROUND NDALTON T.2S.		
				Janai.	
				C	

har	STATE OF ALASKA	PAGE 128	L.
	DEPARTMENT OF HIGHWAYS EXISTING TRAIL SYSTEM		
QUADRANGLE 62	TRAIL 1		
NAME	TRAIL IS UNNAMED-		
IDENTIFICATION	T.1,2,S. R.13,14W. SM		
SOURCE	USGS KENAI QUAD 1958		
DESCRIPTION	TRAIL BEGINS EAST OF STERLING HWY SE OF TOWN O IN A SE DIRECTION FOLLOWING THE SOUTH BANK OF FOR ABOUT 2 1/2 MILES. TRAIL ENDS JUST BEYOUND	THE NINILCHIK RIVER	
QUADRANGLE 62	TRAIL 2		·····
NAME	SEVEN LAKE TRAIL		
IDENTIFICATION	T.4,5N. R.6W. SM		
SOURCE	BUREAU OF SPORT FISH & WILDLIFE		
DESCRIPTION	TRAIL BEGINS ON NORTH SIDE OF IMPROVED DIRT RO GENERAL NORTH TO NW DIRECTION PASSING ON WEST AND ENDS AT SOUTH SHORE OF HIKERS LAKE. LENGTH TRAIL IS UNMARKED	SHORE OF ENGINEER LAKE	
	(many)		(

C	C	C	
	STATE OF ALASKA PAGE 129 DEPARTMENT OF HIGHWAYS		
	EXISTING TRAIL SYSTEM		
QUADRANGLE 62	TRAIL 3		
NAME	UNNAMED TRAIL		
IDENTIFICATION	T.3N. R.12W. SM		
SOURCE	BUREAU OF SPORT FISH AND WILDLIFE		
DESCRIPTION	TRAIL BEGINS SOUTH OF THE JUNCTION OF COHOE RD AND WEBB RD. TRAIL CONNECTS BOTH ROADS TOGETHER		
QUADRANGLE 62	TRAIL 4		
NAME	UNNAMED TRAIL		
IDENTIFICATION	T.3N. R.11W. SM		
SOURCE	USGS KENAI QUAD 1958		
DESCRIPTION	TRAIL BEGINS AT UNIMPROVED DIRT ROAD EAST OF STERLING HIGHWAY AND RUNS SE PASSING EAST OF JOHNSON LAKE AND ENDING SOUTH OF SILVER SALMON RAPIDS.		
QUADRANGLE 62	TRAIL 5		
NAME			
IDENTIFICATION	T4N R11W SM SEC. 14,27,22,28,33		
SOURCE	TOWNSHIP PLATE USGS GLO. WASH. D.C. 4-7-41		
DESCRIPTION			
			-
			-
(			

C	C		C	
	STATE OF ALASKA DEPARTMENT OF HIGHWAYS	PAGE 130	******	
	EXISTING TRAIL SYSTEM			
	TRAIL 6			
NAME	TRACTOR TRAIL - WINTER TRAIL SEE TRAIL 63-28			
IDENTIFICATION	T.7,8,9,10N. R.4,5W. SM			
SOURCE	USGS KENAI QUAD 1958			
DESCRIPTION	TRAIL BEGINS T.10N. R.4W CHICKALOON BAY, RUNS S BEYOND A LANDING AREA IN T.7N. R.5W. EAST OF CH	W AND THEN SE IICKALOON RIVER.		
QUADRANGLE 62	TRAIL 7			
NAME	TRAIL #9			
IDENTIFICATION	T.5N. R.8W. SM			
SOURCE	TOWNSHIP PLAT USDA GLO WASH. D.C. JUNEA 24, 194	3		
DESCRIPTION	TRAIL BEGINS SOUTH OF NAPTOWNE LANDING STRIP ON RIVER. ONE BRANCH OF TRAIL RUNS ALONG SOUTH BAN WHILE SECOND BRANCH RUNS DUE SOUTH AWAY FROM RI	K IN SE DIRECTION		
QUADRANGLE 62	TRAIL 8			····
NAME	TRAIL #10			
IDENTIFICATION	T.5N. R.8W. SEC. 21,22,27			
SOURCE	TOWNSHIP PLAT USDA GLO WASH. D.C. JUNE 24, 1943			
DESCRIPTION	TRAIL BEGINS EAST OF KENAI RIVER AND RUNS PARAL S.E. DIRECTION.	LEL TO RIVER IN A	provent a second second second from the second s	
an a				
<u> </u>	(		(	

E

C

e

С

Q

C

C

C

O

C	-
STATE OF ALASKA PAGE 131 DEPARTMENT OF HIGHWAYS	0
EXISTING TRAIL SYSTEM	×4, *
	C
QUADRANGLE 62 TRAIL 9	
NAME KENAI - MOOSE PASS TRAIL #8	Q
IDENTIFICATION R.5N. R.8W. SM SEC. 7,6 SOURCE TOWNSHIP PLAT USDA GLO WASH. D.C. JUNE 24, 1943	
	Q
DESCRIPTION TRAIL BEGINS AT TOWN OF STERLING AND RUNS NE ALONG MOOSE RIVER.	
QUADRANGLE 62 TRAIL 10	- ()
NAME #2 A.R.C. TRAIL	E
IDENTIFICATION T.5,6N. R.10,11W. SM	O
SOURCE USGS KENAI QUAD 1958	0
DESCRIPTION TRAIL BEGINS SOUTH OF KENAI SPUR T.6N. R.11W. AND RUNS IN AN EASTERLY DIRECTION PARALLEL WITH KENAI SPUR ROAD AND ENDS IN	- Cul
T.5N. R.10W.	0
QUADRANGLE 62 TRAIL 11	U
NAME #3 DOG TEAM TRAIL	0
IDENTIFICATION T.6N R.10,11W.	\
SOURCE TOWNSHIP PLAT U.S. DEPT. OF INT GLO WASH. D.C. MAY 6, 1941	C
DESCRIPTION TRAIL STARTS AT KENAI SPUR AND RUNS IN A NE DIRECTION T.6N. R.10W	
	0
	, »ter*.
	0
	0
	· 0
	C.

C	C		C	
	STATE OF ALASKA DEPARTMENT OF HIGHWAYS	PAGE 132		
	EXISTING TRAIL SYSTEM			
QUADRANGLE 62	TRAIL 12			
NAME	UNNAMED TRAIL (PART OF #2 A.R.C. TRAIL?)			
IDENTIFICATION	T.5N. R.11W. SM			
SOURCE	KENAI QUAD USGS 1958			
DESCRIPTION	TRAIL BEGINS SOUTH OF MILITARY RESERVATION AND BEAVER LOOP ROAD FOR A SHORT DISTANCE.	RUNS SE ALONG		
QUADRANGLE 62	TRAIL 13			
NAME	NONE			
IDENTIFICATION	T.7N. R.12W. SM			
SOURCE	USGS KENAI QUAD 1958			
DESCRIPTION	FROM NIKISHKA NO. 1 TO BERNICE LAKE AND RETURN.			
QUADRANGLE 62	TRAIL 14			
NAME	NONE			
	T.7N. R.12W. SM			
SOURCE	USGS KENAI QUAD 1958			
DESCRIPTION	TRAIL RUNS ALONG SALAMATOF BEACH			
			,,,,,,,,,,,,,,,,,,,,,,,,,,,,,,,,,,,,,,	
1	(		(	

...

. (	C		C	C
"haar"	STATE OF ALASKA DEPARTMENT OF HIGHWAYS	PAGE 133		C
na y tha china an a	EXISTING TRAIL SYSTEM			
QUADRANGLE 62	TRAIL 15			(
NAME	PACK TRAIL			C
IDENTIFICATIO	N T.3,4N. R.8,9,W.			
SOURCE	USGS KENAI QUAD 1958			e
DESCRIPTION	TRAIL BEGINS AT KENAI RIVER AND RUNS SE. TOWARI	D_FUNNY_RIVER.		
QUADRANGLE 62	TRAIL 16			(
NAME	NONE			
IDENTIFICATIO	N T.4N. R.12W. SM SEC. 36			(
SOURCE	TOWNSHIP PLAT, US SURVEYOR GENERALS OFFICE, JUN	NEAU, ALASKA		
DESCRIPTION	JUST EAST OF MOUTH OF KASILOF RIVER.			(
QUADRANGLE 62	TRAIL 17			(
NAME	NONE			
IDENTIFICATIO	N T5N. R11W. SM SEC. 7,17,20			(
SOURCE	TOWNSHIP PLAT U.S. DEPT. INT. GLO WASH DC MAY 6	5, 1941		
DESCRIPTION	FROM KALIFONSKY BEACH - ENDS IN SWAMP.			(
				(
				(
				(
				(
1	<u></u>		1000	
(			Constant of	. (

C	C		C
	STATE OF ALASKA DEPARTMENT OF HIGHWAYS	PAGE 134	Nerten -
	EXISTING TRAIL SYSTEM		
QUADRANGLE 62	TRAIL 18		
NAME	COTTONWOOD CREEK TRAIL		
IDENTIFICATION			and the second
SOURCE	BUR SPORT FISH		
DESCRIPTION	SOUTH SIDE SKILAK LAKE NEAR (WEST SIDE) MOUTH OF COTTO LEADS UP COTTONWOOD CREEK TO ALPINE. 2 MILE	DNWOOD_CREEK.	
QUADRANGLE 62	TRAIL 19		
NAME	SURPRISE MOUNTAIN TRAIL		
IDENTIFICATION	T4&5N R5W SM		
SOURCE	BUR SPORT FISHERIES		
DESCRIPTION	SOUTH SIDE OF KENAI RIVER. SOUTH OF SKILAK LOOP RD. 0. EAST JCT. WITH THE STERLING HWY & CROSS RIVER TO START 3.5 MILES	3_MILE_FROM	
QUADRANGLE 62	TRAIL 20		
NAME	FULLER LAKE TRAIL		
IDENTIFICATION	T5N R4&5W SM		
SOURCE	BUR SPORT FISHERIES		
DESCRIPTION	STARTS AT GRAVEL PIT ON NORTH SIDE OF STERLING HWY MP GRAVEL PIT TO FULLER LAKE NEAR TIMBER LINE 2.5 MILES	57.2. FROM	
a seconda de la completa de la comp			
(mark)	(		

<u>(</u>	STATE OF ALASKA	DACE 175	(	
	DEPARTMENT OF HIGHWAYS	PAGE 135		
	EXISTING TRAIL SYSTEM			
QUADRANGLE 62 TRAI	L 21			
NAME FUN	NY RIVER HORSE TRAIL			
IDENTIFICATION (KE	NAI B2 & B3)			
SOURCE BUR	EAU OF SPORT FISHERIES			
DESCRIPTION SOL ALP	IH SIDE OF FUNNY RIVER ROAD MI 6.9. LEADS UP F INE 19.5 MILES.	UNNY RIVER TO		
QUADRANGLE 62 TRAI	L 22			
NAME MOD	SEHORN TRAIL			
IDENTIFICATION				
SOURCE BUR	EAU OF SPORT FISHERIES			
OF	RIS AT MI. 14 FUNNY RIVER HORSE TRAIL OR 0.5 M KING COUNTY CREEK AT SKILAK LAKE. CONNECTS FUN IL & SKILAK LAKE	ILE WEST OF MOUTH NY RIVER HORSE		
QUADRANGLE 62 TRAI	L 23			
NAME SKI	LAK LAKE TRAIL			
IDENTIFICATION				
SOURCE BUR	SPORT FISH			
DESCRIPTION SOU STE	TH SIDE SKILAK LOOP ROAD 4.5 MILE FROM ITS EAS RLING HWY. FROM ROAD TO SKILAK LAKE. 1.5 MILES	T JCT. WITH		
1	7-2		12	

C	C		C	
	STATE OF ALASKA DEPARTMENT OF HIGHWAYS	PAGE 136		
	EXISTING TRAIL SYSTEM			1
QUADRANGLE 62	TRATE OF			
NAME	SKILAK LAKE LOOKOUT TRAIL			
IDENTIFICATION				
SOURCE	BUR SPORT FISHERIES			
DESCRIPTION	ABOUT 5.5 MI. ON SKILAK LOOP ROAD FROM EAST JC SOUTH FROM ROAD TO LOOKOUT IN SUB-ALPINE OVERL 2.5 MILES	CT WITH STERLING HWY. OOKING SKILAK LAKE.		
QUADRANGLE 62	TRAIL 25		······································	
NAME	BEAR MOUNTAIN & HIDDEN LAKE LOOKOUT TRAIL			
IDENTIFICATION				
SOURCE	BUREAU OF SPORT FISHERIES			
DESCRIPTION	STARTS ON NORTH SIDE OF SKILAK LOOP RD. ABOUT JCT. OF STERLING HWY. BEAR MTN. TRAIL BRANCHES AFTER START. BOTH TRAILS LEAD NORTH TOWARD HID BEAR MOUNTAIN 1 MILE HIDDEN LAKE 1.5 MILE	OFF TO RIGHT SHORTLY		
			1	

	C	C		C	(
		STATE OF ALASKA DEPARTMENT OF HIGHWAYS	PAGE 137		(
		EXISTING TRAIL SYSTEM			······
	QUADRANGLE 62 TRA	11 26			(
	NAME				(
	IDENTIFICATION 14	N RIIW SM SEC. 2,1			
	SOURCE TO DESCRIPTION	WWNSHIP PLAT GLO. 4-7-41			(
					(
					(
					(
<del></del>					(
			ana a magaalaa a shee a shee a sa ay ahaa ahaana maraana		
	(	(married)		finite and the second sec	
	- Comment	Sure -			(

STATE OF ALASKA PAGE 138 DEPARTMENT OF HIGHWAYS EXISTING TRAIL SYSTEM G QUADRANGLE 63 TRAIL 1 NAME UNNAMED TRAIL - BEAR LAKE AREA IDENTIFICATION TIN, RIE, RIW SM SOURCE USGS SEWARD QUAD 1953 DESCRIPTION TRAIL BEGINS AT SOUTH TIP OF BEAR LAKE AT SAWMILL. ONE BRANCH OF TRAIL RUNS NE ALONG SHORE OF BEAR LAKE-THE OTHER BRANCH BEGINS AT SAWMILL AND RUNS IN A SE DIRECTION ENDING AT LITTLE BEAR LAKE. QUADRANGLE TRAIL 2 63 NAME UNNAMED TRAIL IDENTIFICATION TIS, RIW, SM SOURCE USGS SEWARD QUAD 1953 DESCRIPTION TRAIL LEADS FROM WEST OF CITY OF SEWARD, NORTH OF LOWELL CREEK, AND RUNS IN A NW DIRECTION TOWARD MARATHON MT. A SECOND BRANCH OF THE TRAIL LEADS DIRECTLY WEST TO SAME MOUNTAIN QUADRANGLE 63 TRAIL 3 NAME LOST LAKE TRAIL IDENTIFICATION TIN RIW SM (SEWARD A-7, B-7) SOURCE BUREAU OF SPORT FISHERIES DESCRIPTION LEAVES SEWARD HWY & GOES NORTH TO SOUTH END OF LOST LAKE

C.	C		C	
	STATE OF ALASKA DEPARTMENT OF HIGHWAYS	PAGE 139		
	EXISTING TRAIL SYSTEM			
QUADRANGLE 63	TRAIL 4			
NAME	TRAIL TO ABONDONED MINE			
IDENTIFICATION	T3N RIDE SM			
SOURCE	USGS SEWARD QUAD 1953			
DESCRIPTION	TRAIL BEGINS AT RUA COVE NORTH OF CABIN AND SWI MINE.	INGS NW TO ABANDONED		
	THE.			
	TRAIL 5			
NAME	PTARMIGAN CREEK, PTARMIGAN LAKE & PARADISE VAL	LEY TRAIL SYSTEM		
	SEWARD MAP T2, 3, 4N - R1, 2E SM			
SOURCE	U.S. FOREST SERVICE			
DESCRIPTION	TRAIL BEGINS AT GAGING STA EAST OF ANCHORAGE-SI THEN FOLLOWS NORTH SHORE OF PTARMIGAN LAKE, EX AROUND SHEEP MTN. T3N, R2E, CONTINUING AROUND S T2, 3N, R2E, THEN TURNS NW T2N, R1E, & ENDS BY TOTAL LENGTH OF TRAIL IS 11.3 MILES - TRAIL HE	TENDS SE TO SOUTH SHEEP MTN IN A SW DIR. THE ALASKA RR TRACKS		
(				-

General	STATE OF ALASKA	PAGE 140	C	
	DEPARTMENT OF HIGHWAYS EXISTING TRAIL SYSTEM			
QUADRANGLE 63	TRAIL 6			
NAME	UNNAMED TRAIL TO FALLS CREEK MINE PART OF TRAIL TO CAL. ALA. MINING CO. CIRCA 193	10		
IDENTIFICATION	T4N, RIE, SM			
SOURCE	(1) D.H. SLEEMS MAP COPYRIGHTED 1910			
DESCRIPTION	TRAIL BEGINS EAST OF ANCHORAGE-SEWARD HWY NORTH AND RUNS NE DIRECTION AND MERGES WITH AN UNIMPR FOLLOWS ROAD NE TO E TO FALLS CREEK MINE.	H OF PTARMIGAN CREEK Roved dirt road, then		
QUADRANGLE 63	TRAIL 7			
NAME	CRESCENT LAKE TRAIL			
IDENTIFICATION	T4N, R1W SM			
SOURCE	USGS SEWARD QUAD 1953			
DESCRIPTION	TRAIL BEGINS ON NORTH SHORE OF KENAI LAKE AT CA A SLIGHTLY NE DIRECTION TO THE LAKE ENDING ON S LAKE.	ABIN AND CONTINUES IN 5 SHORE OF CRESCENT		
				-
				-
			1	

C

0

C

0

C

C

0

C

C

C

0

C.

STATE OF ALASKA PAGE 141 DEPARTMENT OF HIGHWAYS EXISTING TRAIL SYSTEM QUADRANGLE 63 TRAIL 8 NAME GRANT LAKE TRAIL IDENTIFICATION SEWARD T5N, R1E, SM SOURCE USGS SEWARD QUAD 1953 TRAIL BEGINS ON EAST BANK OF UPPER TRAIL LAKE, BEARS SE TO GRANT DESCRIPTION LAKE, CONTINUES NORTH ALONG WEST BANK OF GRANT LAKE THEN NE TO CASE MINE WHERE THE TRAIL ENDS QUADRANGLE 63 TRAIL 9 NAME UNNAMED TRAIL - VICTOR CREEK IDENTIFICATION T3N, R1E, SM SOURCE USGS SEWARD QUAD 1953 TRAIL BEGINS AT MOUTH OF VICTOR CREEK JUST EAST OF ANCHORAGE-SEWARD DESCRIPTION HIGHWAY. SOUTH BRANCH OF TRAIL FOLLOWS VICTOR CREEK ALMOST DUE EAST TERMINATING AT A POINT WHERE A SMALL STREAM INTERSECTS THE CREEK FROM THE NORTH. NORTH BRANCH OF THE TRAIL BEGINS EAST OF HWY AND RUNS IN A SE DIRECTION WHERE IT MERGES WITH SOUTH BRANCH AND VICTOR CREEK.

C	C		C	
	STATE OF ALASKA DEPARTMENT OF HIGHWAYS	PAGE 142		
	EXISTING TRAIL SYSTEM			
QUADRANGLE 63	TRAIL 10			
NAME	UNNAMED TRAIL - UP PORCUPINE CR TO PRIMROSE MI	NE		
IDENTIFICATION	T3N, R1W, SM			
SOURCE	USGS SEWARD QUAD 1953			
DESCRIPTION	TRAIL BEGINS AT THE MOUTH OF PORCUPINE CREEK TH DIRECTION TO POINT OF JUNCTION OF TWO STREAMS TERMINATING POINT AT PRIMROSE MINE.	HEN RUNS IN A SW THEN WEST TO		
QUADRANGLE 63	TRAIL 11			
NAME	JUNEAU CREEK TRAIL PART OF OLD 1910 TRAIL (1)			
IDENTIFICATION	T5, 6N, R3, 4W SM			
SOURCE	U.S. FOREST SERVICE (1) D.H. SLEEM'S MAP, COPY	RIGHT 1910		
DESCRIPTION	TRAIL BEGINS ON NORTH BANK OF KENAI RIVER JUST LANDING T5N, R3W, RUNS IN A NORTHERLY DIRECTION TRAIL ENDS. TRAIL IS ABOUT 10 MILES LONG.	OPPOSITE COOPER N TO SWAN LAKE WHERE		
-				
	Ċ			

C	C		C	
	STATE OF ALASKA DEPARTMENT OF HIGHWAYS	PAGE 143	June -	
	EXISTING TRAIL SYSTEM			
QUADRANGLE 63	TRAIL 12			
NAME	STETSON CREEK TRAIL			
IDENTIFICATIO	N T4, 5N R3W SM			
SOURCE	U.S. FOREST SERVICE			
DESCRIPTION	TRAIL BEGINS ON SIERLING HIGHWAY BETWEEN COOPE AND GWINS LODGE ON THE WEST T5N-R3W ONE BRANCH SOUTH ENDING UP STETSON CREEK WHILE THE OTHER TRAIL IN A SE DIRECTION TERMINATING AT NW SHOR T4N-R3W	BRANCH ANGLES OFF MAIN		
QUADRANGLE 63	TRAIL 13			
NAME	RUSSIAN RIVER TRAIL		· · · · · · · · · · · · · · · · · · ·	
IDENTIFICATIO	N T5N R4W SM			
SOURCE	BUREAU OF SPORT FISHERIES			
DESCRIPTION	MP 52.5 STERLING HWY TO LOWER AND TO UPPER RUS	SIAN LAKES 13 MILES		
e				

STATE OF ALASKA PAGE 144 DEPARTMENT OF HIGHWAYS EXISTING TRAIL SYSTEM  $\Theta$ QUADRANGLE 63 TRAIL 14 NAME SCHOONER BEND TRAIL IDENTIFICATION T4,5,N R4W SM SOURCE U.S. FOREST SERVICE 0 DESCRIPTION TRAIL BEGINS AT SCHOONER BEND SOUTH OF STERLING HIGHWAY T5N R4W, RUNS IN A SOUTHERLY DIRECTION TOWARD LOWER RUSSIAN LAKE THEN FOLLOWS EAST SHORE OF THE LAKE FOR SOME DISTANCE AND FINALLY ENDING SW OF ( )LAKE IN TAN - RAW LENGTH OF TRAIL OVER 7 MILES. QUADRANGLE 63 TRAIL 15 COOPER LAKE TRAIL NAME IDENTIFICATION T3,4,N R2,3,W SM 0 SOURCE USGS SEWARD QUAD 1953 DESCRIPTION TRAIL BEGINS MIDWAY ON EAST SHORE OF UPPER RUSSIAN LAKE T3N-R3W, THEN RUNS SEVERAL MILES EAST TO NE TO SOUTHERN TIP OF COOPER LAKE, CONTINUES IN A NE DIRECTION TO A POINT ON THE SW TIP OF KENAI LAKE WITH TRAIL ENDING THERE.  $\Theta$ 

( )

C	STATE OF ALASKA	PAGE 145	C	
	DEPARTMENT OF HIGHWAYS			
	EXISTING TRAIL SYSTEM			
QUADRANGLE 63 TRAI	L_16			
NAME TRA	IL UNNAMED			
IDENTIFICATION 15N				
	S SEWARD QUAD 1953			
DESCRIPTION TRA SOU	IL BEGINS AT CABINS ON NORTH COASTLINE OF SM TH AND EAST ENDING SHORT OF LIGHTHOUSE RESER	AVE POINT.		
QUADRANGLE 63 TRAI	L 17			
NAME BEN	CH CREEK-JOHNSON CREEK TRAIL			
IDENTIFICATION (SE	WARD C-6, C-7)			
	SPORT FISHERIES			
DESCRIPTION MP LAK	63_8_SEWARD-ANCH HWY LEADS TO RAILROAD TRACK E 6 MILES FROM MOOSE PASS.	S_NEAR_UPPER_TRAIL		

STATE OF ALASKA PAGE 146 DEPARTMENT OF HIGHWAYS EXISTING TRAIL SYSTEM QUADRANGLE 63 TRAIL 18 NAME TRAIL TO LYNX CREEK PART OF OLD SUNRISE MILITARY RD (1) IDENTIFICATION T7N RIE SM SOURCE (1) D.H. SLEEM'S MAP COPYRIGHT 1910 DESCRIPTION TRAIL BEGINS AT UNIMPROVED DIRT ROAD JUST SOUTH OF 6 MILE CREEK AT T7N RIE AND RUNS IN A SE DIRECTION TO LYNX CREEK AND THEN FOLLOWING EAST BANK OF CREEK SOUTH TO TERMINATION POINT. LENGTH OF TRAIL IS ABOUT 3 MILES. QUADRANGLE 63 TRAIL 19 NAME IRAIL FROM SUMMIT LAKE TO COLORADO MINE (1) PART OF TRAIL TO RESURRECTION CREEK IDENTIFICATION T6N R1W SM SOURCE (1) ON D.H. SLEEM'S MAP COPYRIGHT 1910 DESCRIPTION TRAIL BEGINS AT SUMMIT LAKE ON SEWARD-ANCHORAGE HIGHWAY TON RIW AND RUNS DUE WEST TO OLD COLORADO MINE WHERE TRAIL ENDS. LENGTH OF TRAIL IS 1 MILE

STATE OF ALASKA PAGE 147 DEPARTMENT OF HIGHWAYS EXISTING TRAIL SYSTEM QUADRANGLE 63 TRAIL 20 NAME TRAIL TO FRENCHY CREEK MINE & GILPATRICK MINE IDENTIFICATION T8N R1W SOURCE USGS SEWARD QUAD 1953 DESCRIPTION TRAIL BEGINS AT SEWARD-ANCHORAGE HIGHWAY AND RUNS SLIGHTLY SW DIR. UP FRENCHY CREEK TO FRENCHY CREEK MINE THEN SOUTH TO GILPATRICK MINE QUADRANGLE 63 TRAIL 21 NAME TRAIL TO FRESNO AND SHELL MINES IDENTIFICATION T7N R1,2W SM SOURCE USGS SEWARD QUAD 1953 DESCRIPTION TRAIL BEGINS AT NORTH SHORE OF LOWER SUMMIT LAKE ON ANCH-SEWARD HWY T7N R1W THEN GOES IN A NW DIRECTION FOR ABOUT 1.5 MILES THEN TURNS SOUTH AND NW TO TERMINATING POINT AT THE OLD SHELL MINE. T7N R2W 0

STATE OF ALASKA PAGE 148 DEPARTMENT OF HIGHWAYS EXISTING TRAIL SYSTEM . QUADRANGLE TRAIL 22 63 NAME MOOSE PASS TO UPPER TRAIL LAKE PART OF OLD MILITARY ROAD CIRCU 1910 IDENTIFICATION T5N R1W SM SOURCE (1) D.H. SLEEM'S MAP COPYRIGHT 1910 TRAIL BEGINS NW OF MOOSE PASS ON ANCHORAGE-SEWARD HWY. TRAIL FOLLOW HIGHWAY IN SE DIRECTION THROUGH MOOSE PASS ENDING AT UPPER TRAIL DESCRIPTION LAKE. QUADRANGLE 63 TRAIL 23 NAME DEVILS CREEK TRAIL TOPUTTETALTION COULDE TE (N DOLL OM

0

0

O

G

0

()

IDENI	IFICATION	SEWARD 15,6N RZW SM	
SOURC	E	U.S. FOREST SERVICE	
DESCR	IPTION	LENGTH OF TRAIL IS 9 MILES. TRAIL IS WELL MARKED WITH MILE MARKERS. TRAIL BEGINS AT DEVILS PASS T6N, R2W RUNS SE TO QUARTZ CREEK THEN NE TO JEROME LAKE WHERE TRAIL ENDS JUST WEST OF ANCHORAGE-SEWARD HWY T5N, R2W.	
(			(

STATE OF ALASKA PAGE 149 DEPARTMENT OF HIGHWAYS EXISTING TRAIL SYSTEM QUADRANGLE 63 TRAIL 24 NAME TRAIL TO GRANITE MINE IDENTIFICATION TION R7E SM SOURCE USGS SEWARD QUAD 1953 DESCRIPTION TRAIL BEGINS ON THE COAST NE OF HOBO BAY AND RUNS IN A NW DIRECTION. TO GRANITE MINE WHERE TRAIL ENDS. TRAIL IS APPROX 1 MILE IN LENGTH QUADRANGLE TRAIL 25 63 NAME TRAIL UNNAMED IDENTIFICATION T8N R4E SM SOURCE USGS SEWARD QUAD 1953 TRAIL BEGINS ON THE NORTH BANK OF PORTAGE CREEK THEN RUNS EAST ALONG. THE NORTH SHORE OF PORTAGE LAKE CONTINUING IN A NORTHERLY DIRECTION DESCRIPTION TOWARD ALASKA RR. THEN SWINGS EAST PARALLELING RAILROAD TRACKS FOA A DISTANCE BEFORE ENDING AT CABIN. LENGTH OF TRAIL IS ABOUT 1 MILE. 0

0

C	C		C	(
	STATE OF ALASKA DEPARTMENT OF HIGHWAYS	PAGE 150		. (
	EXISTING TRAIL SYSTEM			······
QUADRANGLE 63	TRAIL 26			(
NAME	INDIAN CREEK TRAIL SEE CONTINUING TRAIL 69-2 TION RIW SM			(
SOURCE	USGS SEWARD QUAD 1953			
DESCRIPTION	TRAIL BEGINS ON THE NORTH SIDE OF ANCH-SEWARD NORTHERLY DIRECTION ALONG INDIAN CREEK			
QUADRANGLE 63 NAME	TRAIL 27 BIRD CREEK TRAIL SEE TRAIL 69-72			
IDENTIFICATION	TION RIW SM			
SOURCE	USGS SEWARD QUAD 1953			
DESCRIPTION	TRAIL BEGINS NORTH OF ANCH-SEWARD HWY ON BIRD PARALLEL TO CREEK IN A NE DIRECTION.	REEK THEN RUNS		
	e			

DEFARTMENT OF HIGHAYS         HAL ISA           EXISTING TRAIL SYSTEM         EXISTING TRAIL SYSTEM           QUADRANGLE         63         TRAIL 28           NAME         SNORMOBILE TRAIL SEE TRAIL 62-6 ALSO REFER TO KENIA MAP 94-06 FOR CONTINUATION OF TRAIL           IDENTIFICATION         T9, JON R2, J, 4N SH           SOURCE         USGS SENARD QUAD 1953           DESCRIPTION         TRAIL BCRIS AT TOON OF HOPE TION R2M AND RUNS NM TO MEST FOLLOWING TURKAGAIN ARM FOR A DISTANCE OF ABOUT 9 MILES THEM PROCEEDS IN A SM DIRECTION FOR ABOUT ANOTHER 7 MILES TERMINATING IN 19N R4W.           QUADRANGLE         63           QUADRANGLE         63           QUADRANGLE         63           MAME         TRAIL 129           NAME         TRAIL 129           NAME         TRAIL 129           DESCRIPTION         TAS ARE SM           SOURCE         (1) D.H. SLEEMS MAP. COPYRIGHT 1910           DESCRIPTION         TAAL BEGINS MEST OF RESURRECTION CREEK OFF OF AN UNIMPROVED DIRT ROPESOUTION FORDING MEAN MINE TON REX. THEN CROSSES ENERGEX REPORT OF TRAIL ABOUT 2 MILES.	C	STATE OF ALASKA	PAGE 151	C.	
QUADRANGLE       63       TRAIL 28         NAME       SNOWMOBILE TRAIL SEE TRAIL 62-6 ALSO REFER TO KENAI MAP 94-06 FOR CONTINUATION OF TRAIL         IDENTIFICATION       T9.10N R2.3,4W SM         SOURCE       USGS SEWARD QUAD 1953         DESCRIPTION       TRAIL BEGINS AT TOWN OF HOPE TION R2W AND RUNS NW TO WEST FOLLOWING TURNAGAIN ARM FOR A DISTANCE OF ABOUT 9 MILES THEN PROCEEDS IN A SW DIRECTION FOR ABOUT ANOTHER 7 MILES TERMINATING IN T9N R4W.         QUADRANGLE       63       TRAIL 29         NAME       TRAIL 10 WOLF CREEK RESURRECTION CREEK ROAD (1)         IDENTIFICATION       T8.9,N R2W SM         SOURCE       (1) D.H. SLEEMS MAP, COPYRIGHT 1910         DESCRIPTION       TRAIL BEGINS WEST OF RESURRECTION CREEK OFF OF AN UNIMPROVED DIRT ROAD SOUTH OF ROBINSON-BOWMAN MINE T9N R2W. THEN CROSSES RIMROCK CREEK HEADING, SOUTH PASIL GOLD GUICH AND ENDING AT WOIF ROAD		DEPARTMENT OF HIGHWAYS	PAGE ISI		
NAME       SNOWMOBILE TRAIL SEE TRAIL 62-6 ALSO REFER TO KENAI MAP 94-06 FOR CONTINUATION OF TRAIL         IDENTIFICATION       T9,10N R2,3,4W SM         SOURCE       USGS SEWARD QUAD 1953         DESCRIPTION       TRAIL BEGINS AT TOWN OF HOPE TION R2W AND RUNS NW TO WEST FOLLOWING TURNAGAIN ARM FOR A DISTANCE OF ABOUT 9 MILES THEN PROCEEDS IN A SW DIRECTION FOR ABOUT ANOTHER 7 MILES TERMINATING IN T9N R4W.         QUADRANGLE       63         TRAIL 29         NAME       TRAIL 10 WOLF CREEK RESURRECTION CREEK ROAD (1)         IDENTIFICATION       T8,9,N R2W SM         SOURCE       (1) D.H. SLEEMS MAP, COPYRIGHT 1910         DESCRIPTION       TRAIL BEGINS WEST OF RESURRECTION CREEK OFF OF AN UNIMPROVED DIRT ROAD SOUTH OF ROBINSON-BOMMAN MINE T9N R2W. THEN CROSSES RIMROCK CREEK HEADING SOUTH PAST GOLD GULCH AND ENDING AT WOLF GASTES RIMROCK CREEK HEADING SOUTH PAST GOLD GULCH AND ENDING AT WOLF GASTES RIMROCK		EXISTING TRAIL SYSTEM			
NAME       SNOWMOBILE TRAIL SEE TRAIL 62-6 ALSO REFER TO KENAI MAP 94-06 FOR CONTINUATION OF TRAIL         IDENTIFICATION       T9,10N R2,3,4W SM         SOURCE       USGS SEWARD QUAD 1953         DESCRIPTION       TRAIL BEGINS AT TOWN OF HOPE TION R2W AND RUNS NW TO WEST FOLLOWING TURNAGAIN ARM FOR A DISTANCE OF ABOUT 9 MILES THEN PROCEEDS IN A SW DIRECTION FOR ABOUT ANOTHER 7 MILES TERMINATING IN T9N R4W.         QUADRANGLE       63         TRAIL 29         NAME       TRAIL 10 WOLF CREEK RESURRECTION CREEK ROAD (1)         IDENTIFICATION       T8,9,N R2W SM         SOURCE       (1) D.H. SLEEMS MAP, COPYRIGHT 1910         DESCRIPTION       TRAIL BEGINS WEST OF RESURRECTION CREEK OFF OF AN UNIMPROVED DIRT ROAD SOUTH OF ROBINSON-BOMMAN MINE T9N R2W. THEN CROSSES RIMROCK CREEK HEADING SOUTH PAST GOLD GULCH AND ENDING AT WOLF GASTES RIMROCK CREEK HEADING SOUTH PAST GOLD GULCH AND ENDING AT WOLF GASTES RIMROCK	QUADRANGLE 63	TRAIL 28			
SOURCE     USGS SEWARD QUAD 1953       DESCRIPTION     TRAIL BEGINS AT TOWN OF HOPE TION R2W AND RUNS NW TO WEST FOLLOWING TURNAGAIN ARM FOR A DISTANCE OF ABOUT 9 MILES THEN PROCEEDS IN A SW DIRECTION FOR ABOUT ANOTHER 7 MILES TERMINATING IN T9N R4W.       QUADRANGLE     63       TRAIL 29       NAME     TRAIL TO WOLF CREEK RESURRECTION CREEK ROAD (1)       IDENTIFICATION     T8,9,N R2W SM       SOURCE     (1) D.H. SLEEMS MAP, COPYRIGHT 1910       DESCRIPTION     TRAIL BEGINS WEST OF RESURRECTION CREEK OFF OF AN UNIMPROVED DIRT ROAD SOUTH OF ROBINSON-BOWMAN MINE T9N R2W. THEN CROSSES RIMROCK CREEK HEADING SOUTH PAST GOLD GULCH AND ENDING AT WOLF CREEK T8N R2W	NAME	SNOWMOBILE TRAIL SEE TRAIL 62-6	OF TRAIL		
DESCRIPTION       TRAIL BEGINS AT TOWN OF HOPE TION R2W AND RUNS NW TO WEST FOLLOWING TURNAGAIN ARM FOR A DISTANCE OF ABOUT 9 MILES THEN PROCEEDS IN A SW DIRECTION FOR ABOUT ANOTHER 7 MILES TERMINATING IN T9N R4W.         QUADRANGLE       63       TRAIL 29         NAME       TRAIL TO WOLF CREEK RESURRECTION CREEK ROAD (1)         IDENTIFICATION       T8,9,N R2W SM         SOURCE       (1) D.H. SLEEMS MAP, COPYRIGHT 1910         DESCRIPTION       TRAIL BEGINS WEST OF RESURRECTION CREEK OFF OF AN UNIMPROVED DIRT ROAD SOUTH OF ROBINSON-BOWMAN MINE T9N R2W. THEN CROSSES RIMROCK CREEK HEADING SOUTH PAST GOLD GULCH AND ENDING AT WOLF CREEK T8N R2W	IDENTIFICATION	T9,10N R2,3,4W SM		and a second	
TURNAGAIN ARM FOR A DISTANCE OF ABOUT 9 MILES THEN PROCEEDS IN A SW         QUADRANGLE       63         TRAIL 29         NAME       TRAIL TO WOLF CREEK RESURRECTION CREEK ROAD (1)         IDENTIFICATION       T8,9,N R2W SM         SOURCE       (1) D.H. SLEEMS MAP, COPYRIGHT 1910         DESCRIPTION       TRAIL BEGINS WEST OF RESURRECTION CREEK OFF OF AN UNIMPROVED DIRT         ROAD SOUTH OF ROBINSON-BOWMAN MINE T9N R2W. THEN CROSSES RIMROCK         CREEK HEADING SOUTH PAST GOLD GULCH AND ENDING AT WOLF CREEK T8N R2W	SOURCE	USGS SEWARD QUAD 1953			
NAME       TRAIL TO WOLF CREEK RESURRECTION CREEK ROAD (1)         IDENTIFICATION       T8,9,N R2W SM         SOURCE       (1) D.H. SLEEMS MAP, COPYRIGHT 1910         DESCRIPTION       TRAIL BEGINS WEST OF RESURRECTION CREEK OFF OF AN UNIMPROVED DIRT         ROAD SOUTH OF ROBINSON-BOWMAN MINE T9N R2W. THEN CROSSES RIMROCK         CREEK HEADING SOUTH PAST GOLD GULCH AND ENDING AT WOLF CREEK T8N R2W	DESCRIPTION	TURNAGAIN ARM FOR A DISTANCE OF ABOUT 9 MILES 1	HEN PROCEEDS IN A SW		
IDENTIFICATION T8,9,N R2W SM SOURCE (1) D.H. SLEEMS MAP, COPYRIGHT 1910 DESCRIPTION TRAIL BEGINS WEST OF RESURRECTION CREEK OFF OF AN UNIMPROVED DIRT ROAD SOUTH OF ROBINSON-BOWMAN MINE T9N R2W. THEN CROSSES RIMROCK CREEK HEADING SOUTH PAST GOLD GULCH AND ENDING AT WOLF CREEK T8N R2W	QUADRANGLE 63	TRAIL 29			
SOURCE       (1) D.H. SLEEMS MAP, COPYRIGHT 1910         DESCRIPTION       TRAIL BEGINS WEST OF RESURRECTION CREEK OFF OF AN UNIMPROVED DIRT         ROAD SOUTH OF ROBINSON-BOWMAN MINE T9N R2W.       THEN CROSSES RIMROCK         CREEK HEADING SOUTH PAST GOLD GULCH AND ENDING AT WOLF CREEK T8N R2W	NAME	TRAIL TO WOLF CREEK RESURRECTION CREEK ROAD (1)			
DESCRIPTION TRAIL BEGINS WEST OF RESURRECTION CREEK OFF OF AN UNIMPROVED DIRT ROAD SOUTH OF ROBINSON-BOWMAN MINE T9N R2W. THEN CROSSES RIMROCK CREEK HEADING SOUTH PAST GOLD GULCH AND ENDING AT WOLF CREEK T8N R2W	IDENTIFICATION	T8,9,N R2W SM			
ROAD SOUTH OF ROBINSON-BOWMAN MINE T9N R2W. THEN CROSSES RIMROCK CREEK HEADING SOUTH PAST GOLD GULCH AND ENDING AT WOLF CREEK T8N R2W	SOURCE	(1) D.H. SLEEMS MAP, COPYRIGHT 1910			
	DESCRIPTION	ROAD SOUTH OF ROBINSON-BOWMAN MINE T9N R2W. THE CREEK HEADING SOUTH PAST GOLD GULCH AND ENDING	N CROSSES RIMROCK		
		LENGTH OF TRAIL ABOUT 2 MILES.			
	<u> </u>			1	

C	C		C	
	STATE OF ALASKA DEPARTMENT OF HIGHWAYS	PAGE 152		
	EXISTING TRAIL SYSTEM			
QUADRANGLE 63	TRAIL 30			
NAME	MARATHON MOUNTAIN TRAIL			
IDENTIFICATION	TIS RIW SM			
SOURCE	BUR SPORT FISHERIES			
DESCRIPTION	FROM ROAD (NEAR SEWARD HOSPITAL OR GRAVEL PIT 1 CREEK CANYON ROAD) TO ALPINE RIDGE 1 MILE	VYARDS UP LOWELL		
QUADRANGLE 63	TRAIL 31			
NAME	CARTER-CRESCENT LAKE TRAIL			
IDENTIFICATION	(SEWARD B7 & C7)			
SOURCE	BUR SPORT FISHERIES			
DESCRIPTION	MP 33. STERLING HWY LEADS TO CARTER & ON TO THE	EAST END OF CRESCENT		
	LAKE 3 MILES			
QUADRANGLE 63	TRAIL 32			
NAME	DIVIDE SKI AREA TRAIL			
IDENTIFICATION	T2N RIE SM			
SOURCE	BUR SPORT FISHERIES			
DESCRIPTION	WEST SIDE STERLING HWY AT MP 11.5 TO POWERLINE	CUT THAT GENERALLY		
	PARALLELS HWY FOR SEVERAL MILES 1/4 MILE			

E

0

0

0

0

C

0

C

 $\subseteq$ 

C	C		C	
	STATE OF ALASKA DEPARTMENT OF HIGHWAYS	PAGE 153	No.	
	EXISTING TRAIL SYSTEM			
QUADRANGLE 63	TRAIL 33			
NAME	GRAYLINE LAKE TRAIL			
IDENTIFICATIO	N T2N RIE SM			
SOURCE	BUR SPORT ANCH			
DESCRIPTION	MP 13.3 STERLING HWY TO GRAYLING LAKE 1.25 MI	LES		
QUADRANGLE 63	TRAIL 34			
NAME	CROWN POINT MINE TRAIL			
IDENTIFICATIO	N T4N RIW SM			
SOURCE	BUR SPORT FISHERIES			
DESCRIPTION	FROM MP 25.2 STERLING HWY EAST TO CROWN POINT	MINE IN ALPINE 3 MILES		
QUADRANGLE 63	TRAIL 35			
NAME	WIBEL MINE TRAIL			
IDENTIFICATIO	N (SEWARD D-7, C-7)			
SOURCE	BUR SPORT FISHERIES ON D.H. SLEEMS MAP, COPYRI	GHT_1910		
DESCRIPTION	MP 56.9 SEWARD HWY. FROM ROAD TO OLD WIBEL MIN	E 2.5 MILES		

C	C		C	
	STATE OF ALASKA DEPARTMENT OF HIGHWAYS	PAGE 154		
	EXISTING TRAIL SYSTEM			
QUADRANGLE 63 TR	AIL 36			
	UMMIT CREEK TRAIL			
IDENTIFICATION (	SEWARD C-7 & C-8)			
SOURCE				
DESCRIPTION M	P 43.7 SEWARD-ANCH HWY TO HEADWATERS OF SUMMI REEKS 3.5 MILES	T, COLORADO & EAST		
QUADRANGLE 63 TR	AIL 37			
NAME Q	UARTZ CREEK ROAD EXTENSION			
IDENTIFICATION				
SOURCE B	UR SPORT FISHERIES			
	P 39.5 STERLING HWY & TERN LK CAMPGROUND MP 3 UARTZ CREEK ROAD THAT LEADS TO TERN LAKE CAMP			
QUADRANGLE 6.3 TR				
NAME C	RESCENT CREEK TRAIL		4	
IDENTIFICATION T	5N R2W SM (SEWARD C-7, C-8)			
SOURCE B	UR SPORT FISHERIES			
DESCRIPTION	6 MI PAST CRESENT CREEK CAMPGROUND ON QUARTZ ROM QUARTZ CREEK ROAD TO WEST END OF CRESCENT	CREEK ROAD. EAST		
	KON YOAKTZ CREEK KOAD TO WEST END OF CRESCENT	LAKE. 0 MI.		
	1			
	Ē			

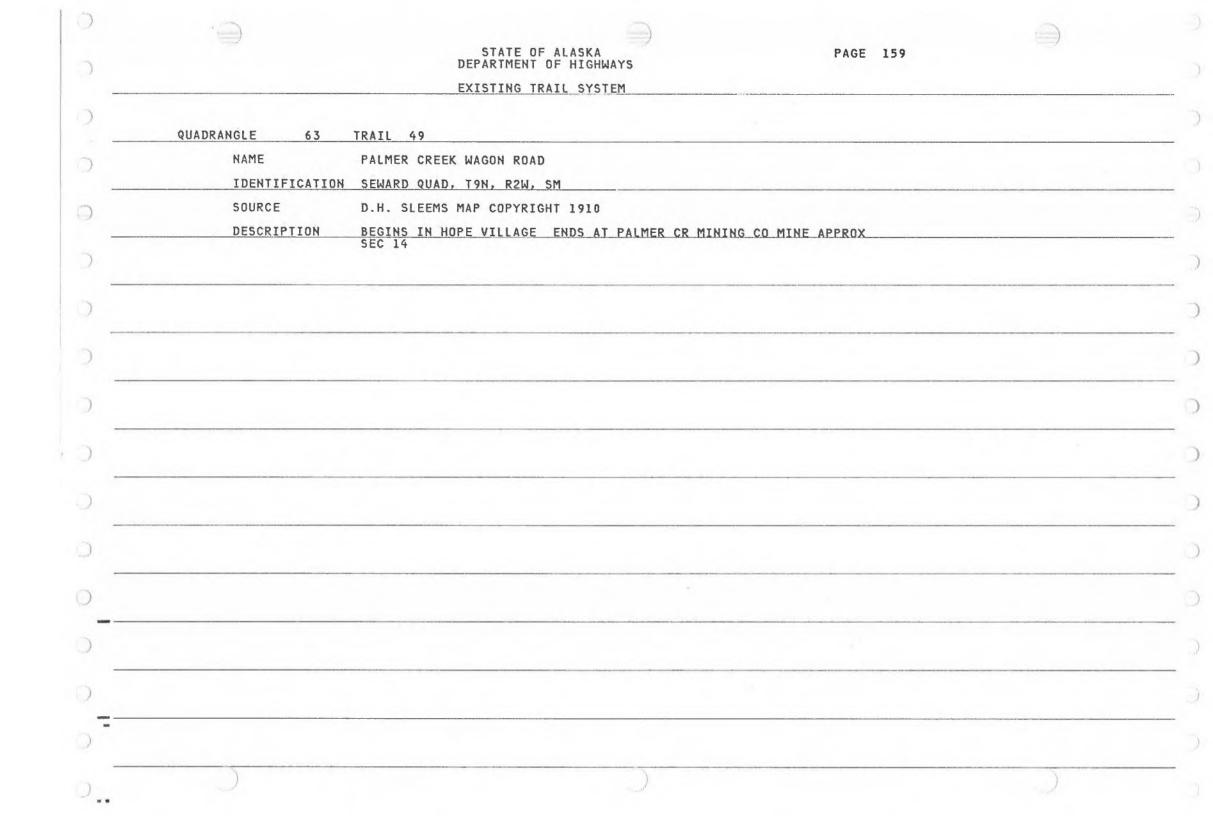
STATE OF ALASKA PAGE 155 DEPARTMENT OF HIGHWAYS EXISTING TRAIL SYSTEM 6 QUADRANGLE 63 TRAIL 39 NAME **RESURRECTION CREEK TRAIL** IDENTIFICATION SOURCE BUR SPORT FISHERIES DESCRIPTION BEGINS AT END OF RESURRECTION CREEK RD FOLLOWS RESURRECTION CREEK & JUNEAU CREEK, JOINS JUNEAU LAKE TRAIL AT SWAN LAKE 18.6 MILES QUADRANGLE 63 TRAIL 40 NAME UNKNOWN IDENTIFICATION SEWARD QUAD. 17,8,N RIE, -18,9N, R2E, SM SOURCE D.H.SLEEMS MAP OPYRIGHT 1910 DESCRIPTION BEGINS ON SUNRISE MILITARY RD NEAR MOUTH OF LYNX CR. IN T7N, RIE ENDS ON TURNAGAIN ARM BY INGRAM CR. T9N, R2E. QUADRANGLE 63 TRAIL 41 NAME PASS CREEK TRAIL IDENTIFICATION SEWARD QUAD T8N, R1,2W, -T7N, R1,2W, SM SOURCE D.H. SLEEMS MAP COPYRIGHT 1910 DESCRIPTION BEGINS AT WYBLES CABIN, TYEE MINING CO. T8N, RIW ENDS ON RESURRECTION CR. TRAIL (95-39) IN T8N, R2W, NEAR PASS CREEK.

 $( \cdot )$ 

		TATE OF ALASKA	PAGE 156		
0	DEPAI	RTMENT OF HIGHWAYS	FAGE 130		
0	EXIS	TING TRAIL SYSTEM			
	QUADRANGLE 63 TRAIL 42				
0	NAME COLORADO-FOX CR.				
~	IDENTIFICATION SEWARD QUAD, T8N SOURCE D.H. SLEEMS MAP (				
0	DESCRIPTION BEGINS BY SUMMIT	LAKE IN TON, RIW			
0		TION CR. TRAIL NEAR FOX CR. IN	T8N, R3W		
0	QUADRANGLE 63 TRAIL 43 NAME SUMMIT CR EAST	T CR. TRAIL			
0	IDENTIFICATION SEWARD QUAD, TON				
0	SOURCE D.H. SLEEMS MAP,	COPYRIGHT 1910			
	DESCRIPTION BEGINS AT SUMMIT ENDS ON RESURRECT	CR. AT MOUNTAIN BASE IN IGN, R TION TRAIL IN T7N, R3W	1W		
0					
0.					
0					
0					
0					
0			21		
0					
0					
				<u> </u>	

-		
	STATE OF ALASKA PAGE 157 DEPARTMENT OF HIGHWAYS	
	EXISTING TRAIL SYSTEM	
QUADRANGLE 63	TRAIL 44	
NAME	QUARTZ CREEK TRAIL	
	SEWARD QUAD T5N, R2,3W,-T6N, R2W, SM	
SOURCE	D.H. SLEEM'S MAP COPYRIGHT 1910	
DESCRIPTION	BEGINS ON OLD MOOSE PASS MILITARY RD OR SEWARD-ANCHORAGE HWY NEAR SLATE CREEK IN T6N, R2W. CONTACTS KENAI LAKE NEAR MOUTH OF QUARTZ CREEK, FOLLOWS KENAI LAKE WESTERLY INTO T5N, R3W, WHERE IT CONTINUES UP JUNEAU CREEK AS 95-11.	
QUADRANGLE 63	TRAIL 45	
NAME	LOW PASS TRAIL?	
IDENTIFICATION	SEWARD QUAD, T7N, R3W, T8N, R3,4W SM	
SOURCE	D.H. SLEEMS MAP COPYRIGHT 1910	
DESCRIPTION	BEGINS ON RESURRECTION CR TRAIL AT MOOSE CR IN T7N, R3W IS SHOWN TO EAST CHICKALOON RIVER IN T8N, R4W.	

2					e C
		STATE OF ALASKA DEPARTMENT OF HIGHWAYS	PAGE 158		
		EXISTING TRAIL SYSTEM			···
QI	UADRANGLE 63	TRAIL 46			
	NAME	CANNONBALL CR. TRAIL			-
	IDENTIFICATION	SEWARD QUAD, T8N, R2,3W SM			·
	SOURCE	D.H. SLEEMS MAP COPYRIGHT 1910			Ģ
	DESCRIPTION	BEGINS ON RESURRECTION CR. TRAIL (95-39) AT CANN END NOT SHOWN SOMEWHERE UP CANNONBALL CR.	IONBALL CR. T8N, R2W		
QI	UADRANGLE 63	TRAIL 47			C
	NAME	SWETMANN MINE AREA			
	IDENTIFICATION				·····
	SOURCE	BUR SPORT FISHERIES			G
	DESCRIPTION	FROM ABOUT MILE 12 PALMER CREEK ROAD UP HILLSIDE ACTIVITY 1 MILE	TO OLD MINING		
					0
QI		TRAIL 48		anna daoinn an ann an ann a	
	NAME	BEAR CREEK WAGON ROAD			1
	SOURCE	SEWARD QUAD T9N, R1,2W, -T10N, R2W, SM D.H. SLEEMS MAP COPYRIGHT 1910			
	DESCRIPTION	BEGINS IN HOPE VILLAGE FOLLOWS N SIDE BEAR CREEK	TO CABINS AT COONS		C
		LEDGE. CONTINUES ON S SIDE BEAR CREEK ON MT. SI T9N, R2W	DE TO APPROX SEC 2,		~
				·	
	)				



0				(internet)
0		STATE OF ALASKA DEPARTMENT OF HIGHWAYS	PAGE 160	
		EXISTING TRAIL SYSTEM		
0	QUADRANGLE 64	TRAIL 1		
0	NAME	KATALLA-YAKATAGA SEE CONTINUING TRAIL 65-1 47-1	L	
	IDENTIFICATION	BEGINS IN T.21S.; R.17E.		
	SOURCE	<pre>(1) A.R.C. MAP OF COPPER RIVER DISTRICT 1: 500, (CORRECTED UP TO JAN. 1943) (2) A.R.C. ANNUAL R ROUTE 56A</pre>	0000; 1924 REPORT 1930; PP. 53	
)	DESCRIPTION	THE TRAIL BEGINS AT CAPE YAKATAGA, MOVES SOUTHW COASTLINE CROSSING THE KALIACH R., TSIVAT R., S ALONG CAPE SUCKLING WHERE IT TURNS AND MOVES N.	BEAL R., GOING DOWN	
С		THE COAST, CROSSING BY OKALEE SPIT, RUNNING THE BAY TO CHILKAT, THEN CROSSING OVER TO KATALLA.	E COAST OF CONTROLLER	
	QUADRANGLE 64	TRAIL 2		
~	NAME	EYAK TRAIL - CORDOVA		
~	IDENTIFICATION	T.16S R.3W R.2W.		
)	SOURCE	CORDOVA (C-5) 1:63,360;1953		
)	DESCRIPTION	THE TRAIL BEGINS AT CRYSTAL FALLS AND RUNS N.E. SLOUGH AND EYAK RIVER ENDING AT EYAK LAKE.	ALONG MOUNTAIN	
5				
0	,			
)				
C				
)				
0			0	
Э.		)		

)			
)		STATE OF ALASKA PAG DEPARTMENT OF HIGHWAYS	GE 161
·		EXISTING TRAIL SYSTEM	
)	QUADRANGLE 64	TRAIL 3	
)	NAME IDENTIFICATION	CORDOVA AIRPORT TO LAKE ELSNER AND CORDOVA AIRPORT TO GLACIER	RIVER
)	SOURCE	CORDOVA B-4; 1951; 1:63,360	
)	DESCRIPTION	THE TRAIL BEGINS AT CORDOVA AIRPORT RUNNING NORTH TO LAKE ELSN WITH A TRAIL BRANCHING OFF N.E. TO GLACIER RIVER	IER
	QUADRANGLE 64	TRAIL 4	
) .	NAME	UNKNOWN (BOTTLE CR. TRAIL)?	
-	IDENTIFICATION	CORDOVA QUAD, TIIS, R8W, CRM	
)	SOURCE	USGS, ALASKA SHEET NO. 29, 1930/37 (VALDEZ & VICINITY)	
	QUADRANGLE 64	BEGINS NEAR CABINS AT MOUTH OF BOITLE CR. ON GALENA BAY CONTIN UP CREEK, LEAVES S. EDGE OF MAP APPROX 1 MI. UP. IRAIL 5	IUES
	NAME	HAWKINS ISLAND	
	IDENTIFICATION	T.165. R.5,6W. CRM	
	SOURCE	CHUGACH NATIONAL FOREST 121 W. FIREWEED	
	DESCRIPTION	TRAIL IS "U" SHAPED - BEGINS AT HIDDEN COVE AND RUNS IN A SLIG NW AND SW DIRECTION THEN SE ENDING SOUTH OF HIDDEN COVE	SHTLY
1			
1			
) 			

)		$\bigcirc$		
)		STATE OF ALASKA DEPARTMENT OF HIGHWAYS EXISTING TRAIL SYSTEM	PAGE 162	
7	an a		A	
	QUADRANGLE 64	TRAIL 6		
)	NAME	CARTER LAKE		
	IDENTIFICATION	T.155. R.3W. CRM		
)	SOURCE	CHUGACH NATIONAL FOREST 121 W FIREWEED		
	DESCRIPTION	TRAIL BEGINS AT LANDING AREA EYAK LAKE AND RUNS NOR WHERE TRAIL ENDS. LENGTH OF TRAIL IS 3.5 MILES.	TH TO CARTER LAKE	
)	QUADRANGLE 64	TRAIL 7		
1	NAME	MILTON LAKE TRAIL		
	IDENTIFICATION	T.145. R.3W. CRM		
)	SOURCE	CHUGACH NATIONAL FOREST 121 W. FIREWEED		
	DESCRIPTION	TRAIL BEGINS ON EAST SHORE OF CHANNEL ISLAND RUNS W COMPLETELY CROSSING THE ISLAND WHERE TRAIL ENDS. LE	IEST TO NW	
)		2.8 MILES.	NOTI OF TRAIL 15	
)				
)				
_			· · · · · · · · · · · · · · · · · · ·	
)				
)				
)				
)				
		······································	ann an thair an an an tha an an tha an an tha an	

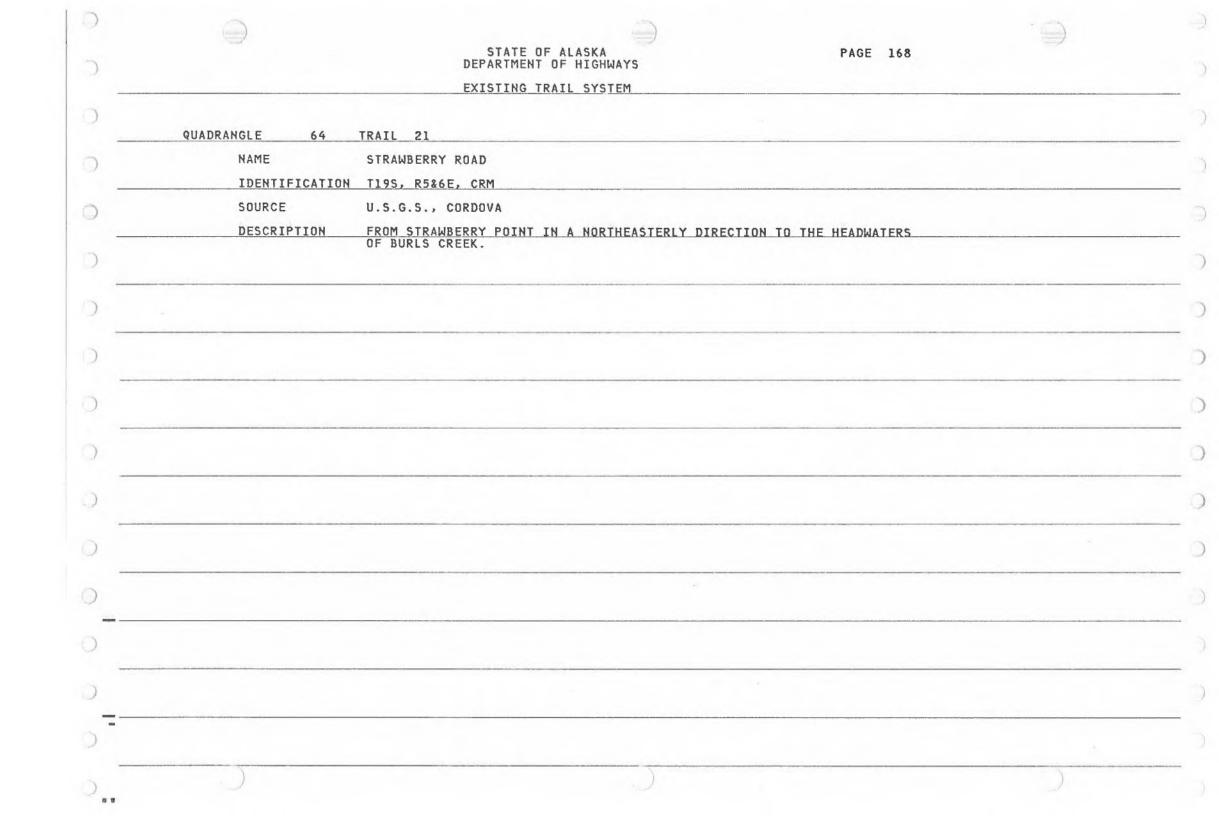
0			
)		STATE OF ALASKA PAGE 163 DEPARTMENT OF HIGHWAYS	
		EXISTING TRAIL SYSTEM	
0	QUADRANGLE 64	TRAIL 8	
0	NAME	MCKINLEY LAKE TRAIL	
	IDENTIFICATION	T.165. R.1F. CRM	
0	SOURCE	CHUGACH NATIONAL FOREST	
0	DESCRIPTION	TRAIL BEGINS AT ALAGANIK AND RUNS NORTH TO MCKINLEY LAKE PASSING ALONG WEST SHORE OF LAKE AND EXTENDING BEYOND NORTH SHORE OF THE LAKE. LENGTH OF TRAIL IS 2.3 MILES	
	QUADRANGLE 64	TRAIL 9	
0	NAME	NONE	
	IDENTIFICATION	T.3N. R5.W CRM	
0	SOURCE	CHUGACH NATIONAL FOREST	
0	DESCRIPTION	TRAIL BEGINS AT POINT BENTINCK AND RUNS IN A WESTERLY DIRECTION OVER STRAWBERRY HILL. TRAIL IS OVER 2 MILES IN LENGTH.	
	QUADRANGLE 64	TRAIL 10	199999-9999 (9999)(1999)
0	NAME	MIRROR SLOUGH TRAIL (?)	
	IDENTIFICATION	T.18 & 195., R4E	
0	SOURCE	QUAD MAPS-CORDOVA 1:63,360;1953	
0	DESCRIPTION	THE TRAIL RUNS FROM THE FARMOST SOUTH BRANCH OF THE MARTIN RIVER, CROSSES MIRROR SLOUGH & RUNS AS FAR AS WINDY POINT	
0			
0			
0			
2			
)	$\sim$	)	)

0	9				
2		STATE OF ALASKA DEPARTMENT OF HIGHWAYS	PAGE 164		
and a second		EXISTING TRAIL SYSTEM			
0					
	QUADRANGLE 64	TRAIL 11			
0	NAME	SHEPHERD CREEK TRAIL			
	IDENTIFICATION	T.17 & 18 S.; R.7E.			
0	SOURCE	(1) CORDOVA 1:250,000 1959 1:63,360 1953			
	DESCRIPTION	THE TRAIL BEGINS AT THE FORK OF SHEPHERD CR. & I RUNS SOUTH TO THE MOUTH OF SHEPHERD CREEK.	CARBON CR. AND		
0		Kons soon to the hooth of shernerb creek.			
	QUADRANGLE 64	IRAIL 12			
0	NAME	BASIN - SPLIT CREEK TRAIL			
	IDENTIFICATION	T.18 & 195., R.6E.			
.)	SOURCE	1:250,000, 1951 CORDOVA			
	DESCRIPTION	THE TRAIL BEGINS AT THE MOUTH OF BASIN CREEK CR ALONG SPLIT CREEK, TURNS UP AND RUNS N.W. TO EAS	OSSES TO & RUNS S.W.		
0		KATALLA RIVER			
·	QUADRANGLE 64	TRAIL 13	And an		
0	NAME	MT. LAZIER TRAIL			
	IDENTIFICATION	T195., R4E.			
Q	SOURCE	1:250,000, 1951 CORDOVA			
	DESCRIPTION	THE TRAIL BEGINS AT POINT MARTIN AND MOVES N.W.	ALONG MT. LAZIER,	анарын Талбулан Талан (ана)	
0		TURNING N.E. TO MIRROR SLOUGH			
Q					
	i politika na sela na s				
0					
0					
-			, , , , , , , , , , , , , , , , , , ,		
2					
	)	)		)	
	See			and the	

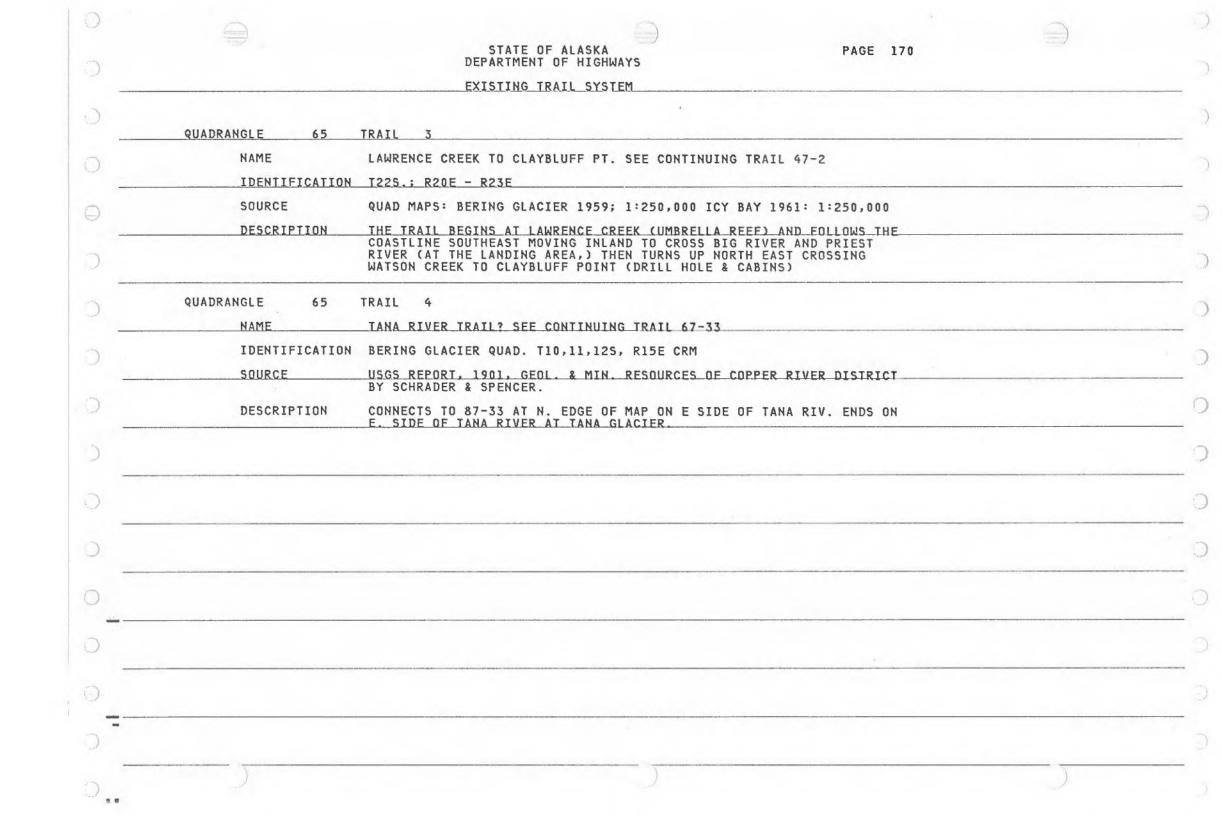
$\ominus$		$\bigcirc$
	STATE OF ALASKA PAGE 165 DEPARTMENT OF HIGHWAYS	
	EXISTING TRAIL SYSTEM	
	4 TRAIL 14	
NAME	LONE BALDY TRAIL	
	TION T.195., R.4E.	And a second
SOURCE	1:250,000 1951	
DESCRIPTIO	N THE TRAIL BEGINS NEAR POINT MARTIN AND RUNS DIRECTLY NORTHEAST TO LONE BALDY MT.	
QUADRANGLE 6	4 TRAIL 15	
NAME	OLD R.R. GRADE	
	TION 1.195. R.5-6E.	
SOURCE	CORDOVA 1953 1:63,360	
DESCRIPTIO		
	UP TO THE MIDDLE OF SPLIT CREEK	
QUADRANGLE 6	4 TRAIL 16	
NAME	CORDOVA TO SHEPHERD PT.	
IDENTIFICA	TION T.14-155., R.3W.	
SOURCE	(1) 1:63 360 1953 (2) 1:250,000 1951	
DESCRIPTIO	N THE TRAIL LEAVES CORDOVA GOING N.E. TO ORCA OUT TO SHEPHERD PT. CANNERY	

	STATE OF ALASKA DEPARTMENT OF HIGHWAYS	PAGE 166	
	EXISTING TRAIL SYSTEM		
QUADRANGLE	64 TRAIL 17		
NAME	CORDOVA TO MT. EYAK		
IDENTIF	ICATION T.155., R.3W.		
SOURCE	1:63,360 QUAD MAP 1953		
DESCRIP	TION THE TRAIL STARTS JUST OUTSIDE OF CORDOVA N.E TO THE PEAK OF MT. EYAK		
QUADRANGLE	64 TRAIL 18	•	
NAME	OLD R.R. GRADE SEE CONTINUING TRAIL 68-24		
IDENTIF	ICATION T.13-105 -		
SOURCE	(1) 1:63,360 195 3 (2) 1:250,0000 50051		
DESCRIP	TION THE GRADE LEAVES THE COPPER RIVER HIGHWAY AT ALONG THE BANK OF THE COPPER RIVER UP TO BRE WHITING FALLS	ALLEN RIVER GOING N.W. MNER AND AS FAR AS	

)					
)		STATE OF ALASKA DEPARTMENT OF HIGHWAYS	PAGE 167		
		EXISTING TRAIL SYSTEM			
	QUADRANGLE 64	TRAIL 19			
	NAME	COPPER RIVER HWY. TO MARTIN RIVER			
	IDENTIFICATION	T.15-16S., R.3-6E.			
	SOURCE	BLUELINES NO. S-0810 BERING RIVER HWY (GRADING, 1 1 TO MILE	DRAINAGE, BRIDGES)		
	DESCRIPTION	THE ROAD BEGINS BY DROPPING OFF SOUTHEAST FROM THE HIGHWAY. CONTINUES GOING SLIGHTLY SOUTHEAST CROSS ENDING AT MARTIN RIVER.	HE COPPER RIVER SING SHEEP CREEK AND		
	QUADRANGLE 64	TRAIL 20			
	NAME	KATALLA SLED ROAD		1	
	IDENTIFICATION	T15 THRU 19S, R3,4&5E CRM			
_	SOURCE	ALASKA ROAD COMMISSION 1926, 1927, & 1928			
	DESCRIPTION	FROM COPPER RIVER R.R. TO KATALLA FROM COPPER RIVER R.R. (MILEPOST 39) GOING IN A S DIRECTION TO MARTIN RIVER, SWINGING EASTERLY AROL	UND RAGGED MT. AND		
		SOUTHERLY TO WINDY PT. AROUND PT. MARTIN TO KATA	LLA.		
_					
-					
	)			)	



0				
0		STATE OF ALASKA DEPARTMENT OF HIGHWAYS	PAGE 169	
		EXISTING TRAIL SYSTEM		 
0	QUADRANGLE 65	TRAIL 1		 
0	NAME	KATALLA-YAKATAGA SEE CONTINUING TRAIL 47-1 & 64	-1	
	IDENTIFICATION	BEGINS IN T.21S., R.17E.		
$\bigcirc$	SOURCE	(1) A.R.C. MAP OF COPPER RIVER DISTRICT 1:500,0 UP TO JAN. 1943) (2) A.R.C. ANNUAL REPORT 1930;	00; 1924 (CORRECTED PP.53 ROUTE 564	
0	DESCRIPTION	THE TRAIL BEGINS AT CAPE YAKATAGA, MOVES SOUTHW COASTLINE CROSSING THE KALIAKH R., TSIVAT R., S ALONG CAPE SUCKLING WHERE IT TURNS AND MOVES N.I THE COAST, CROSSING BY OKALEE SPIT, RUNNING THE BAY TO CHILKAT, THEN CROSSING OVER TO KATALLA	EAL RIVER, GOING DOWN W., STILL FOLLOWING	
0	QUADRANGLE 65	TRAIL 2		
0	NAME	CAPE YAKATAGA TO WHITE RIVER		
	IDENTIFICATION	T.215.; R.18E R.19E.		 
0	SOURCE	BERING GLACIER QUAD. MAP 1959; 1:250,000		
	DESCRIPTION	THE TRAIL BEGINS AT CAPE YAKATAGA AND FOLLOWS TO WHITE RIVER; AT WHITE RIVER IT TURNS NORTH FOLLO	HE COASTLINE EAST TO	 
O		BEND ENDING AT DRILL HOLE, WHITE RIVER GLAICER.		
Ú)				
0				
0				
0	*			
0				 -
9				



	STATE OF ALASKA DEPARTMENT OF HIGHWAYS	PAGE 171		
	EXISTING TRAIL SYSTEM			
QUADRANGLE 67	TRAIL 1			
NAME	NUGGET CREEK EXTENSION			
IDENIIFICATION	MCCARTHY C-8, VALDEZ C-1, T4S, R7, 8, E, -T3S, R8 1912, MAINTAINED BY A.R.C. UNTIL 1938. (1) DESCRI	B. 9E CRM. CONST. IBED IN PART IN 1901	·	
SOURCE	PLOTTED & INVENTORIED BY BLM DIST. OFF. ANCH. 197 (1) USGS REPORT, 1901, GEOL. & MIN. RESOURCES OF SCHRADER & SPENCER ARC ANN. REPORT 1923	73 NO BLM SER. NO. COPPER RIV. DIST.,		_
DESCRIPTION	STARTS ON STRELNA-KUSKALANA RD. IN SEC. 12, T4S, SEC. 35 T2S, R9E, CRM	R7E, CRM ENDS IN		
QUADRANGLE 67	TRAIL 2			
NAME	COPPER RIVER AND NORTHWESTER RAILROAD OR CHITINA- SEE CONTINUING TRAIL 68-18	MCCARTHY JEEP TRAIL		
IDENTIFICATION	VALDEZ & MCCARIHY QUADRANGLES, T4S, R5E, TO T5S,			
SOURCE	PLOTTED & INVENTORIED BY BLM DIST. OFF. ANCH. 197 PART NEAR MCCARTHY TOWN MAY OVERLAY TRAIL DESCRIB REPORT 1923	73 NO BLM SER. NO. BED IN 87-30 ARC ANN		
DESCRIPTION	FROM TOWN OF CHITINA IN T4S, R5E TO TOWN OF MCCA	ARTHY IN T5S, R14E		
			endere state non travit a dit in danisiana	
)	)		)	

	STATE OF ALASKA DEPARTMENT OF HIGHWAYS	PAGE 172	
	EXISTING TRAIL SYSTEM		
	TRATI 7		
QUADRANGLE 67 NAME	DAN CREEK ROAD		
	MCCARTHY B-5, T6S, R15, 16E, C.R.M.		
SOURCE	PLOTTED BY BLM DIST. OFF. ANCH 1973 NO BLM INVE ARC ANN. REPORT 1923	NTORY	
DESCRIPTION	BEGINS AT MAY CREEK IN SEC 15 T6S, R15E ENDS AT DAN CREEK CAMP IN SEC 4, T6S, R16E MAY	BE PART OF (87-27)	
QUADRANGLE 67	TRAIL 4		
NAME	UNKNOWN (REX CREEK TRAIL)		
IDENTIFICATION	MCCARTHY B-5, T6S, R15, 16E,-T7S, R16E CRM		
SOURCE	PLOTTED BY BLM DIST. OFF. ANCH. 1973 NO BLM INV ARC ANN. REP. 1930	ENTORY	
DESCRIPTION	BEGINS AT MAY CREEK IN SEC 15, T6S, R15E ENDS A SEC 27, T6S, R16E UP REX CREEK	T 3500' ELEV. IN	
		·	

	)			
		STATE OF ALASKA DEPARTMENT OF HIGHWAYS	PAGE 173	
		EXISTING TRAIL SYSTEM		and the second
QUADRAN	NGLE 67	TRAIL 5		
	NAME	UNKNOWN (BAULTOFF LAKE RD)		
	IDENTIFICATION	MCCARTHY B-5, T6S, R14, 15E, CRM		
	SOURCE	PLOTTED BY BLM DIST. OFF. ANCH. 1973 NO BLM INV	ENTORY	
	DESCRIPTION	BEGINS ON ANOTHER TRAIL (67-7) IN NE COR. SEC 2 ENDS AT N. END OF LARGER BAULTOFF LAKE IN SEC 1	4, T6S, R14E 9, T6S, R15E	
QUADRAN	NGLE 67	TRAIL 6		
	NAME	MCCARTHY - MAY CREEK ROAD		
	IDENTIFICATION	MCCARTHY B5, B6, T5S, R14E, -T6S, R14, 15E, CRM		
	SOURCE	PLOTTED BY BLM DIST. OFF. ANCH. 1973 NO BLM INV ARC ANN. REPORT 1923	ENTORY	
	DESCRIPTION	BEGINS IN MCCARTHY, SEC 19, T5S, R14E ENDS IN MAY CREEK SEC 15, T6S, R15E CONNECTS TO ANOTHER TRAIL (67-7) IN SEC 7, T6S,	R15E	
<u></u>				······································
	)			(normal second s

0					
0		STATE OF ALASKA DEPARTMENT OF HIGHWAYS	PAGE 174		
		EXISTING TRAIL SYSTEM			
0	QUADRANGLE 67	TRAIL 7			
0	NAME	UNKNOWN (JAKES BAR TRAIL)			
	IDENTIFICATION	MCCARTHY B-5, A-K, T6S, R14, 15E, -T7S, R14E CR	M		
0	SOURCE	PLOTTED BY BLM DIST. OFF. ANCH 1973 NO BLM INVE REPORT 1930 MAY BE DESCRIBED UNDER "RTS. E. OF 1 REPORT, 1901, GEOL. & MIN. RESOURCES OF COPPER 1 SCHRADER & SPENCER	NIZINA RIV" IN USGS		
0	DESCRIPTION	BEGINS ON MCCARTHY-MAY CR. RD (67-6) IN SEC 7, BAR LANDING SIRIP IN SEC 34, T7S, R14E, ANDTHEI SW (67-8)	T6S, R15E, ENDS JAKES R TRAIL CONTINUES		
0	QUADRANGLE 67	TRAIL 8			
0	NAME	UNKNOWN			
	IDENTIFICATION	MCCARTHY A6, A7, A-5, T7S, R14E, -T8S, R12, 13, -TRAIL TO MINE	145, -T95, R11, 125,	n adama in t	
0	SOURCE	PLOTTED BY BLM DIST. OFF ANCH. 1973 NO BLM INVE N. 1/2 OF TRAIL MAY BE DESCRIBED IN USGS REPORT RESOURCES OF COPPER RIV. DIST. BY SCHRADER & SPI	, 1901, GEOL, & MIN.		
0	DESCRIPTION	BEGINS AT JAKES BAR LANDING STRIP IN SEC 34, T7 BREMNER MINE IN SEC 10, T105, R11E			
0					
O					
0					
0					
Q					
0					
	)	)		)	

0		$\rightarrow$	9	
С		STATE OF ALASKA PAGE DEPARTMENT OF HIGHWAYS	175	
		EXISTING TRAIL SYSTEM		
C	QUADRANGLE 67	TRAIL 9		
С	NAME	MCCARTHY - KENNICOTT ROAD		
	IDENTIFICATION	MCCARTHY B-6, T4, 55, R14E CRM MINE ROAD		
)	SOURCE	PLOTTED BY BLM DIST. OFF. ANCH 1973 NO BLM INVENTORY ARC ANN. REPORT 1923		
)	DESCRIPTION	BEGINS IN MCCARTHY SEC 16, T5S,, R14E ENDS IN KENNICOTT SEC 33, T R14E	T4S,	
	QUADRANGLE 67	TRAIL 10		
)	NAME	UNKNOWN		
	IDENTIFICATION	MCCARTHY B4, B5, T6S, R16, 17E, CRM		
0	SOURCE	PRINTED ON MCCARTHY QUAD 1960		
)	DESCRIPTION	BEGINS IN DAN CR. CAMP SEC 4, T6S, R16E, CRM ENDS IN SW 1/4, SEC 1M, T6S, R17E NEAR THE HEADWATERS OF COPPER CREEK	R	
Э _				
)				
) C				
) .				
0				
9				
C				
-	$\sim$	)	)	

)					
)		STATE OF ALASKA DEPARTMENT OF HIGHWAYS EXISTING TRAIL SYSTEM	PAGE 176		
)	QUADRANGLE 67	TRAIL 11			
)		UNKNOWN MCCARTHY B-5 T5, 6S, R16E CRM			
)	SOURCE	PRINTED ON MCCARTHY QUAD 1960			
)	DESCRIPTION	BEGINS IN DAN CR, CAMP. BEGINS IN DAN CR. CAMP. SEC 4 T6S, R16E ENDS UP VAL T5S, R16E	LEY IN SEC 34,		
)		TRAIL 12			
		UNKNOWN MCCARTHY B5, T6S, R1KE CRM		4 	
)	SOURCE	PRINTED ON MCCARTHY QUAD 1960			
)	DESCRIPTION	BEGINS ON TRAIL (67-3) IN NW 1/4 SEC 12 END BY CABIN ON NIZINA RIV. ON WEDGE SEC 1			
)					
)					
)					
)					
)					
)					
	)				

9					
С	12100	STATE OF ALASKA DEPARTMENT OF HIGHWAYS	PAGE 177	and the set	
		EXISTING TRAIL SYSTEM			
) .					
·	QUADRANGLE 67	TRAIL 13			
2	NAME	UNKNOWN			
	IDENTIFICATION	MM MCCARTHY B5, T6S, R14, 15E, -T5S, R15E, CRM		and the second	
9	SOURCE	PRINTED ON MCCARTHY QUAD 1960			
)	DESCRIPTION	BEGINS ON TRAIL (67-6) IN WEDGE SEC 1, T6S, R14 END BY CREEK IN SAWMILL GULCH IN SEC 34, T5S, R	E 15E		
	QUADRANGLE 67	TRAIL 14			
)· ·	NAME	UNKNOWN			
	IDENTIFICATION	MCCARTHY B-7, T6S, R11, 12E, CRM			
<u>)</u>	SOURCE	PRINTED ON MCCARTHY QUAD 1960			
)	DESCRIPTION	BEGINS ON OLD R.R. GRADE NEAR W. END LONG LK, IN ENDS IN SE 1/4 SEC 12 T6S, R11E	N SEC 5, T6S, R12E		
	QUADRANGLE 67	TRAIL 15			
)	NAME	инкноми			
	IDENTIFICATION	MCCARTHY B-4, T5S R17E CRM			
)	SOURCE	PRINTED ON MCCARTHY QUAD 1960			
)	DESCRIPTION	BEGINS BY GLACIER CR. LANDING AREA IN SEC 9 ENDS BY MINES IN SE COR. SEC 16 & E SIDE SEC 28			
					_
) 					
2					
)					
					<u></u>
)					
· · ·	)	)		)	

0					
С		STATE OF ALASKA DEPARTMENT OF HIGHWAYS	PAGE 178		
	the second s	EXISTING TRAIL SYSTEM			
) 	QUADRANGLE 67	TRAIL 16			
)	NAME	UNKNOWN			
	IDENTIFICATION	MCCARTHY B-5, -6,, C-5, T5S, R14, 15, E, T4S, R1	14E CRM		
)	SOURCE	PRINTED ON MCCARTHY QUAD 1960. 1901 TRAIL DESCR 1901, GEOL. & MIN. RESOURCES IN COPPER RIV. DIST SPENCER	RIBED IN USGS REPORT, T. BY SCHRADER &		
)	DESCRIPTION	BEGINS IN MCCARTHY IN SEC 16 T5S, R14E, ENDS AT MINE IN SEC 14, T4S R14E			
)	QUADRANGLE 67	TRAIL 17			
	NAME	UNKNOWN			
)	IDENTIFICATION	MCCARTHY B-5 T5S, R15E CRM			
	SOURCE	PRINTED ON MCCARTHY QUAD 1960. EARLY TRAIL DESC 1901, GEOL. & MIN. RESOURCES IN COPPER RIV. DIST	CRIBED IN USGS REPORT		_
C		SPENCER	I. DI JUNKADEK &		
	DESCRIPTION	BEGINS ON TRAIL (67-16) IN SEC 7, ENDS AT NIKOLA	AI_MINE_IN_SEC_2.		-
)					
)					
)					
)	•				
)					-
)					
					_
		-			
2				)	

0		$\ominus$	
0	STATE OF ALASKA PAGE DEPARTMENT OF HIGHWAYS	179	
	EXISTING TRAIL SYSTEM	ni - Jul II. I - FI - DE - SELIT	
0	QUADRANGLE 67 TRAIL 18		
O	NAME UNKNOWN		
	IDENTIFICATION MCCARTHY B-6, T5S, R13, 14, E CRM.		
0	SOURCE PRINTED ON MCCARTHY QUAD 1960		
	DESCRIPTION BEGINS IN MCCARTHY T5S, R14E ENDS AT CABINS IN NE COR SEC 24, T55 R13E	5,	
0	QUADRANGLE 67 TRAIL 19		
	NAME UNKNOWN (1) MAY BE PART OF 1901 TRAIL TO NIKOLAI MINE		
0	IDENTIFICATION MCCARTHY B-6, T5S, R13E, CRM		
0	SOURCE PRINTED ON MCCARTHY QUAD 1959 (1) USGS REPORT, 1901, GEOL. & MIN. RESOURCES OF COPPER RIV. DIST. BY SCHRADER & SPENCER		
0	DESCRIPTION BEGINS ON (67-2) IN SEC 27 ENDS AT CABINS IN SW COR. SEC 19 SEE (67-30)		
	QUADRANGLE 67 TRAIL 20		
0	NAME THE GOAT TRAIL		
	IDENTIFICATION MCCARTHY C-3, C-4, T4S, R17, 18E, -T3S, R1,, 19E, CRM		
2	SOURCE PRINTED ON MCCARTHY C-3, C-4, 1959 (1) ARC ANN. REPORT 1926		
0	DESCRIPTION BEGINS IN SEC 13, T4S, R17E END ON SKOLAI CREEK IN SEC 7, T3S, R19	9E	
0			
O .			
0			
0			
		1	
)			

0	Landon and L				
)		STATE OF ALASKA DEPARTMENT OF HIGHWAYS	PAGE 180	1.12	
		EXISTING TRAIL SYSTEM			
)					
	QUADRANGLE 67	TRAIL 21			
2	NAME	UNKNOWN (SKOLAI CR. TRAIL ?)			
	IDENTIFICATION	MCCARTHY C-3, C-4, T3S, R18, 19E, -T2S, R16, 17, 1	18, E, CRM		-
$\supset$	SOURCE	PRINTED ON MCCARTHY C-3, C4, 1959 ARC ANN. REPORT	19238 1926		
	DESCRIPTION	BEGINS BY LANDING AREA IN SEC 5, I3S, R19E ENDS AT SEC 24, T2S, R16E	T TINPLATE HILL IN		
0					
	QUADRANGLE 67	TRAIL 22 MINE TRAILS			
0		MCCARTHY B5, B6, C5, T4S, R14E CRM			
~	SOURCE	PRINTED ON MCCARTHY QUADS 1959			
0	DESCRIPTION	BEGIN IN KENNICOIT 145, RI4E ENDS AT MINES IN SEC	15. 22. 23		
0					
		TRAIL 23			
С	NAME				
	IDENTIFICATION				
С	SOURCE DESCRIPTION	PRINTED ON C-8, 1951 BEGIN BY CABIN ON KUSKULENA RIV. IN S 1/2 SEC 28			
	DESCRIPTION	ENDS BY CABINS UP MCDOUGALL CR. NEAR ECGDE SEC 34	an and an an an an an and a start of the second		
С					
0					
		***************************************			
С					
)					
)	- and	2		- d	

$\bigcirc$		$\bigcirc$
	STATE OF ALASKA PAGE 181 DEPARTMENT OF HIGHWAYS	
	EXISTING TRAIL SYSTEM	
QUADRANGLE 67	TRAIL 24	
NAME	GEOHENDA TRAIL SEE CONTINUING TRAIL 84-49	
IDENTIFICATION	T.15. R.20E T.1, 2, N. R.19, 20E MCCARTHY MAP CRM	
SOURCE		
DESCRIPTION	TRAIL BEGINS AT LANDING AREA T.1S. R.20E. PROCEEDS IN A NW DIRECTION AND ENDS IN T.2N. R.19E. TRAIL BETWEEN CHISANA & HEADQUARTERS OF WHITE RIVER.	
QUADRANGLE 67	TRAIL 25	
NAME	(UNKNOWN) CHISANA - HORSVELDT SEE CONTINUING TRAIL 84-45	
IDENTIFICATION	MCCARTHY D-1, D-2, T2N, R22E, T3N, R21, 22, 23E, CRM	and the second
SOURCE	PRINTED ON MCCARTHY QUADS 1959 ARC ANN REPORTS 1923, 1926	
DESCRIPTION	BEGINS ON N. EDGE OF MAP IN SEC 34, T3N, R21E - SEC (78-45) END ON N. EDGE OF MAP IN SEC 32, T3N, R23E - SEC (78-43)	
(1) (1) (1) (1) (1) (1) (1) (1) (1) (1)	)	$\sim$

		STATE OF ALASKA DEPARTMENT OF HIGHWAYS	PAGE 182		
		EXISTING TRAIL SYSTEM			_
	QUADRANGLE 67	TRAIL 26			
3	NAME	HANAGITA TRAIL SEE CONTINUING TRAIL 68-54			
<u>.                                    </u>	IDENTIFICATION	MCCARTHY QUAD, 175, R8, 9, 10E, -T85, R11, 12E CRM PROSPECTOR TRAIL	1 OLD INDIAN &		
	SOURCE	USGS REPORT 1901, GEOL. & MIN. RESOURCES OF COPPER SCHRADER & SPENCER	R RIV. DIST. BY		
*	DESCRIPTION	BEGINS IN TARAL IN VALDEZ QUAD. MCCARTHY QUAD - BE RIV. IN T7S, R8E REPORTED AS FAR AS TANA RIV. 5 MI	EGINS BY HANAGITA I. UP FROM MOUTH.		
	QUADRANGLE 67	TRAIL 27			
	NAME	BRANCH OF HANAGITA TRAIL	en en de la companya		
	IDENTIFICATION	MCCARTHY QUAD, T7S, R9, 10E, -T6S, R10 TO 16E, CRM	1		
	SOURCE	USGS REPORT 1901, GEOL. & MIN. RESOURCES OF COPPER	RIV. DIST. BY		-
	DESCRIPTION	SCHRADER & SPENCER BEGINS ON HANAGITA TRAIL (67-26) NEAR HANAGITA LAK FOLLOWS E BANK OF NIZINA RIV. IN PART TO PLACE CAL	CE IN T7S, R9E LED NIKOLAI HOUSE		
		(MAY BE NEAR DAN CR. CAMP T6S, R16E)			
					_
- 1					
· · · · ·	)	}		)	

)					
)		STATE OF ALASKA DEPARTMENT OF HIGHWAYS	PAGE 183		
		EXISTING TRAIL SYSTEM			
)					
	QUADRANGLE 67 NAME	TRAIL 28			
)		KOTSINA TRAIL SEE CONTINUING TRAIL 68-8 MCCARTHY QUAD. TIS, R8E,-T2S, R8, 9E, CRM			
)	SOURCE	USGS REPORT, 1901, GEOL. & MIN. RESORCES OF COP	PER RIV. DIST.,		
	DESCRIPTION	SCHRADER & SPENCER BEGINS IN VALDEZ QUAD (68) (SEC 68-8) FOLLOWS K VARIOUS BRANCHES TO GLACIERS	OTSINA RIVER AND		_
	QUADRANGLE 67	TRAIL 29			-
	NAME	PART OF KOTSINA TRAIL SEE CONTINUING TRAIL 68-5	6		
	IDENTIFICATION	MCCARTHY QUAD, T3, 25, R8E, CRM			-
	SOURCE	USGS REPORT, 1901, GEOL. & MIN. RESOURCES OF CO	PPER RIV. DIST.		
	DESCRIPTION	SCHRADER & SPENCER BEGINS ON 67-28 NEAR ROCK CREEK TIES TO STRELNA SEE 86-56	CR VIA DIXIE PASS		-
					-
-					_
	.)	)		)	_

0		9			
0		STATE OF ALASKA DEPARTMENT OF HIGHWAYS	PAGE 184		
0	QUADRANGLE 67 TRAIL 3	EXISTING TRAIL SYSTEM			
0	NAME TRAIL T IDENTIFICATION MCCARTH	TO NIKOLAI MINE Hy quad			
0	SOURCE USGS RE	EPORT, 1901, GEOL. & MIN. RESOURCES OF COPP ER & SPENCER	PER RIV. DIST. BY		
0	DESCRIPTION BEGINS ENDS OR	OR COUNTINUES FROM (67-1) IN T3S, R9E CRM CONTINUES ON AS 67-19, 67-2, 67-16, & 67-	-17		
0	QUADRANGLE 67 TRAIL 3 NAME OLD TRA	SI AIL TO NIKOLAI MINE			_
0	IDENTIFICATION MCCARTH SOURCE USGS RE SCHRADE	HY QUAD. EPORT, 1901, GEOL. & MIN. RESOURCES OF COPP ER & SPENCER	PER RIV. DIST. BY		
0	DESCRIPTION BEGINS KENNICO	ON 67-30 NEAR LAKINA RIV. ROUTE VIA N SIDE DTT GLACIER AND DOWN TO PRESENT SITE OF MCC	E OF FIREWEED MT TO CARTHY		
0					
0					
0					
0					
0					
0					
0					
0	2			2	

NAME IDENTIFICATION	STATE OF ALASKA DEPARTMENT OF HIGHWAYS EXISTING TRAIL SYSTEM TRAIL 32 UNKNOWN	PAGE 185		
NAME IDENTIFICATION	TRAIL 32 UNKNOWN			
NAME IDENTIFICATION	UNKNOWN			
NAME IDENTIFICATION	UNKNOWN			
0011005	MCCARTHY QUAD, T5S, R15, 16, E, CRM			
SOURCE	USGS REPORT, 1901, GEOL. & MIN. RESOURCES OF COPPE SCHRADER & SPENCER	ER RIV. DIST. BY		
DESCRIPTION	DESCRIBED IN 1901 REPORT AS BEGINNING 6 MI UP MCCA MOUNTAINS TO NIZINA RIV.	ARTHY RIV. OVER LOW	ananan on pair of concern to any the	
QUADRANGLE 67	TRAIL 33			
NAME	TANA RIVER TRAIL SEE CONTINUING TRAIL 65-4			
IDENTIFICATION	MCCARTHY QUAD T8S, R14, 15E, -T9, 10S, R15E CRM			
SOURCE	USGS REPORT, 1901, GEOL. & MIN. RESOURCES OF COPPE SCHRADER & SPENCER	ER RIV. DISTRICT BY		
DESCRIPTION	BEGINS ON CHITINA RIVER, E OF MOUTH OF TANA RIV CO EDGE OF MAP ON E SIDE OF TANA RIV. SEE 97-04	DNTINUES BEYOND S		
			2	
	QUADRANGLE 67 NAME IDENTIFICATION SOURCE DESCRIPTION	DESCRIPTION DESCRIBED IN 1901 REPORT AS BEGINNING 6 MI UP MCC/ MOUNTAINS TO NIZINA RIV. QUADRANGLE 67 TRAIL 33 NAME TANA RIVER TRAIL SEE CONTINUING TRAIL 65-4 IDENTIFICATION MCCARTHY QUAD T8S, R14, 15E, -T9, 10S, R15E CRM SOURCE USGS REPORT, 1901, GEOL. & MIN. RESOURCES OF COPPI SCHRADER & SPENCER DESCRIPTION BEGINS ON CHITINA RIVER, E OF MOUTH OF TANA RIV CI EDGE OF MAP ON E SIDE OF TANA RIV. SEE 97-04	DESCRIPTION       DESCRIBED IN 1901 REPORT AS BEGINNING 6 MI UP MCCARTHY RIV. OVER LOW MOUNTAINS TO NIZINA RIV.         QUADRANGLE       67       TRAIL 33         NAME       TANA RIVER TRAIL SEE CONTINUING TRAIL 65-4         IDENTIFICATION       MCCARTHY QUAD T8S, R14, 15E, -T9, 10S, R15E CRM         SOURCE       USGS REPORT, 1901, GEOL. & MIN. RESOURCES OF COPPER RIV. DISTRICT BY SCHRADER & SPENCER         DESCRIPTION       BEGINS ON CHITINA RIVER, E OF MOUTH OF TANA RIV CONTINUES BEYOND S EDGE OF MAP ON E SIDE OF TANA RIV. SEE 97-04	DESCRIPTION DESCRIBED IN 1901 REPORT AS BEGINNING 6 MI UP MCCARTHY RIV. OVER LOW MOUNTAINS TO NIZINA RIV. QUADRANGLE 67 TRAIL 33 NAME TANA RIVER TRAIL SEE CONTINUING TRAIL 65-4 IDENTIFICATION MCCARTHY QUAD T85, R14, 15E, -T9, 10S, R15E CRM SOURCE USGS REPORT, 1901, GEOL. & MIN. RESOURCES OF COPPER RIV. DISTRICT BY SCHRADER & SPENCER DESCRIPTION BEGINS ON CHITINA RIVER, E OF MOUTH OF TANA RIV CONTINUES BEYOND S EDGE OF MAP ON E SIDE OF TANA RIV. SEE 97-04