DSE. (.) 944 See 14 -Piletons, applies Leave & Care and

Alaska Road Commission Anchorage, Alaska August 21, 1944

المورية منهم والمراجع

🗇 Mr. Clyds V. King, Foreman 🖉 Alaska Road Commission Palmer, Alaska

Dear Siri

...**I** 

We have received a petition in this office for the improve of road leading to the Max Sharrod homestead. 

Please investigate and see what is required so that you can let m know how much of a job it will be to fix the road up as requested.

> 1 1 Very truly yours

> > •

-?

H. C. Edminde Superintendent

Palmer, Alaska, Aug. 16, 1944.

To Alaska Road Commission, Mr. M.C. Edmonds, Anchorage, Alaska.

Dear Sir:-

We, the following citizens of Alaska request that the road terminating at the Max Sherrod farm and joining the Anchorage-Palmer highway, be widened and improved so as to make it an all weather, all year 'round usable road. We the following people live on this road:

A & Heaston Mrs. L. P. Romicon . re B. R. Bouwene. マク 13ourens Bernard

Mrs. WErdling. Shenod.

877

mr. Quen mt

Jay the

Mrs. Emil Larsh

Harry J. Wimmen

0

#### DEPARTMENT OF THE INTERIOR ALASKA ROAD COMMISSION ANCHORAGE, ALASKA August 21, 1944

1.5

Mr. R. B. Heastan Palmor, Alaska

42

#### Dear Sire

This acknowledges receipt of your latter of August 16, conserving the improvement of a road leading to the Max Sherrod farm.

I will take a look at this road the next time I visit Palmer and see what can be done to relieve the situation.

It is pretty hard to make an all weather, all year round usable road in this country, as this, so far, has been impossible on the main road but if a small amount of work will help you out, we will be glad to do what we can this fall.

Our equipment is all engaged at the present time working on the main read and it is doubtful whether we can undertake any considerable amount of work.

Very truly yours

M. C. Edmunds Superintendent

-----

#### UNITED STATES DEPARTMENT OF THE INTERIOR ALASKA ROAD COMMISSION ANCHORAGE, ALASKA MAY 24, 1944

Mr. Ernest L. Olson Dillingham, Alaska

÷

Dear Sir:

This acknowledges receipt of a petition signed by various residents of Dillingham and vicinity concerning the condition of the road between Dillingham and Snag Point.

Most of the roads in this area and other parts of the country have been in very poor condition this spring which is to be expected during the time that frost goes out of the ground. This condition happens on roads which are well graveled and it seems that there is very little that we can do about it.

After awhile when the roads dry up we are able to keep them up in fairly good shape but when the frost is coming out of the ground it is hard to fix them.

We have been handicapped during recent years at Dillingham, as in other fishing areas, with lack of help to do any work on the roads. When we are not able to get men to work there is bound to be some deterioration.

I understand that Mr. Herbert Nicholson will be available for a short time this spring to look after the road and am writing to him to try and fix up any bad holes which may require attention before he starts doing other work and hope that they may be fixed so that the road will be in fair shape for the remainder of the season.

Yours very truly,

M. C. Edmunds, Superintendent.

MCEID

#### UNITED STATES DEPARTMENT OF THE INTERIOR ALASKA ROAD COMMISSION ANCHORAGE, ALASKA MAY 24, 1944

Mr. Herbert B. Nicholson Dillingham, Alaska

Dear Sirt

I have recently received a petition signed by numerous people in the Dillingham area asking that we try to put some gravel on the worst places on the road between Dillingham and Snag Point. With the lack of labor and scarcity of funds, we cannot expect to keep all the roads in first class condition but we should attempt to fix some of the worst holes so that car travel can pass over the road and avoid criticism.

If it is possible try to put some gravel upon the road so that the people may feel that we are trying to do the best we can under present circumstances.

Yours very truly,

M. C. Edmunds, Superintendent.

MCE:D

12.

, H flensoura. Nack Corr Dillingham --- h.-.akanak Alaska. Lay 16 1944. 7 SN Ged MrM.C. Edmands. Alaska Road Commissioner. Anchorage, Alaska. Dear Nr.Edmonds: We the undersigned residents and property owners of the villages of Di lingham and Manakanak, do respectfully petition you to have the Dillingham, Kanakanak road repaired as soon as possible. At the present time it is bearly possible to get through with an empty vehicle, there are several places, each a hundred feet long or more, that are absolutely imposible to get through with a loaded truck. The supply boasts are due to arrive shortly and we will not be able truck supplies to our respective . homes. The entire road is badly in need of leveling off and gravel. The road between Dillingham and Nelsonville needs graveling badly. Respectfully submitted, in E a Odica.

Ellen Gurtler Firyd D. Smith Hilliam C. Austres-- William R. Ingram Emma Olon - Friend Chon Emest Olfonfr. J. J. 65 000 2 allunt Fant J. B. B. B. B. B. mile med Peter Johnson Jamete Pelagio Lucille Pelagio Walter Menaddork Nick Johnson Cora Caluson Sassa Wallona Course Johnson Martha N. Opland Katie Hansen mary ann nelson John Allem annie nelson **∳**¶ <u>₹</u> Emmar Church Thomas Nelson KG. Surter . P

Dillingh - Alaska. April 9 1944.

RECEIVED JUN 171944 Alanin Road Co ANCHORAGE

Mr.M.C.Edmands. Alaska Road Jomn. Anchorage, Alaska.

plice

milar

retition May 24th

Rt= 92-R

Dear Mr Edmands:

We the undersigned residents and property owners of the Dillingham Community respectfully petition you to permit the Road Commission to gravel the road from the village to the airport and a short side road. The entire length of the roads mentioned is less than one eighth mile. In addition to making these roads passable at all times for the general public's use, these roads would make it possible for approximately thirty families who live near these roads to reach their homes with their supplies.

The equipment here would be ample to do the work which we would like to have done.

Respectfully submitted: Vailin 4/1211 ino LA C . Y ...

CRIMdistary. Del enson Thes A Hardines Mich fallo Vosefil Dissier N.S. Olson Doice Osternaus JAller Barney John I Person Caplipusi. Matt tensting anna P. Julson Thomas & Thoison Peter nelson Mrs. alice Braswell -Maradkison Emil Sourisen Stanley F. Hull Louis anderson Butch Smith Haril & Hull. Simeon cublak Clia Smith John R Excisel John Chinikut Elleyel, asking Chris B Danielsen Polin Walatter Edla nerguson Williams Ingram Omile 2 Brandell. fillien Habinet Henn. O. Smith ATT - Solo annaka Kiniszen Checce Simmennan Mary Smith

			<b>`</b> :	
•				
	1			
<b>)</b>			, 	 
Latie Timmedman	2	· · · · · · · · · · · · · · · · · · ·		
Fred Run				 
Jun Putvin Aabert Race	6			
Billy Quen				 <b>~</b>
Elizabeth Larson			<b>.</b>	•
Alma Rochl				
- <u></u>				<b>`</b>
	**************************************	· · · · · · · · · · · · · · · · · · ·		 
				 - <u> </u>
	· · ·	: [	• •	 

.... 246 UNITED STATES DEPARTMENT OF THE INTERIOR ALASKA ROAD COMMISSION ANCHORAGE, ALASKA February 25, 1943

Mr. I. P. Taylor Chief Engineer, A. R. C. Juneau, Alaska

Dear Sir:

T am enclosing a petition received from some residents of Homer for the construction of a road up For River which I understand is near the head of Kachemak Bay, also copy of letter sent to the petitioners

Tours very truly,

M. C. Edmunds. Saperintendent.

Rnes

Homer Alaska Nov. 12, 1942

Alaska Road Commission Anchorage Alaska

Gentlemen:

WE, THE UNDERSIGNED, having homesteads in Fox River Valley, do respectfully petition for a road from near the mouth of the Fox River, extending up the valley approximately eight miles.

COPY

At the present time all supplies must be transported by packboard, which makes it impossible to transport products to market.

The formation of the land is such that a road could be made at the base of the hills on the west side of the valley with little difficulty.

Your petitioners are:

Signed: Ethel I. Kawanaugh Cline S. Koonz John Dudas Carle M. J. Kinzel Wm. A. Eklof O. R. Russell Jay G. Bibby Mrs. Hazel Russell Chancy D. Phillips

301 030

Homer, Alaska Nov. 12, 1942

Alaska Road Commission Anchorage Alaska

Gentlemen:

×,

WE: THE UNDERSIGNED, having homesteads in Fox River Valley, do respectfully petition for a road from near the mouth of the Fox River, extending up the valley approximately eight miles.

At the present time all supplies must be transported by packboard, which makes it impossible to transport products to market.

The formation of the land is such that a road could be made at the base of the hills on the west side of the valley with little difficulty.

Your petitioners are:

Kavan aug 1 rinc

#### UNITED STATES DEPARTMENT OF THE INTERIOR ALASKA ROAD COMMISSION ANCHORAGE, ALASKA TEBEUARY 25, 1943 and a state of the state of the

Mrs. Sthel I. Kayanaugh 0. F. A. Box 939 Anchorage, Alaska 

Dear Mrs. Tavanauch:

How 12th petitioning for a road to be constructed up the Fox River valley, a distance of approximately eight miles. I regret to inform you that we are concen-

trating all our men and equipment on roads that are essential to army activities and that it will be impossible to build the road requested at the present time 

2-2-3-11

elready constructed. In the Homer District we have a small orew working during the summer months in order to take cars of maintenance of the roads already constructed. The Spit Road was badly damaged during the past few months and it will keep the road orew busy making repairs to this particular read during the coming summer.

Yours very truly 

R. C. Idmind s. Superintendent

MISty 🗠

A PARTY OF

A State

ADDRESS REPLY TO ALASKA ROAD COMMISSION

#### UNITED STATES DEPARTMENT OF THE INTERIOR ALASKA ROAD COMMISSION JUNEAU, ALASKA

February 26, 1938

Mr. Frank Clark Palmer, Alaska

Deer Sir:

Receipt is acknowledged of petition signed by you and a number of other residents of Palmer requesting construction of a road from the main highway near the Matanucka Bridge to the southwest corner of Section 25.

Present indications are that funds to be made available for road work this season will be sufficient only for maintenance and no new projects can be undertaken.

However, your request will be given consideration along with numerous others when and if funds are available to undertake new work.

Very truly yours,

Ike P. Taylor, Chief Engineer.

IPT:IW CC Edmands

Ré



#### ALASKA ROAD COMMISSION

.....

Ansherage, Alasha Neve 128h, 1942

w far

Die Pe Inylor Chief Angineer Juneme

Dear Sire

4 S. X

I am forwarding a petition sent to this office from the residents. of Mimilshik, asking for the provision of a bridge aprove the Minilshik Rivero With the exception of some logs which were to be hauled from the

woods, and about which I have not heard of recently, all of the material.

for the bridge is supposed to be on the ground. But it would be out of

the quation for no to coul anyons down thurs in the near future, and it

is recommended that this work be postposed indefinitely.

B-C-Admande Sup<sup>1</sup>te

1.1

Ninilchik November 2nd, 1942

We the undersigned petition the Alaska Road Commission to erect a new bridge across the Ninilchik River at Minilchik, Alaska, for the following reasons:--

- 1. The present bridge is hazardous to anyone crossing . on it and may result in the death or serious injury to someone if it collapsed.
- 2. A bridge is essential to the Community of Minilchik as the landing field and the Fost Office are across the bridge from the town.
- 3. Sufficient material for a new bridge is on hand in the community.
- 4. Approximately ten laborers are available in the town.
- 5. We the people of Ninilchik will assist the Alaska Road Commission in any way possible if they will consent to this petition.

K. Armstrong John J. Matson Mike Oskolkoff Stev Churrine Alex Kangin Leroy A. Erickson Mrs. Bill Kvasnikoff Ralph Cooper Mrs. Ralph Cooper Mrs. Alex Kvasnikoff Misz Pauline V. Smith Frank Cooper Joe A. Leman Mrs. Louie Kvasnikoff

Mrs. Joe Leman Mr. Chris P. Steik Mrs. Chris P. Steik Mrs. Lars A. Cdman Elmer Kelly Charley Cooper Alfred Cooper Wm. Groke John Kelly Mrs. Wm. Groke Alex Oskolkoff Simeon Krasnikoff Sam N. Kraskoff Joe Leman, Jr.

Ninilchik November 2nd, 1942

We the undersigned petition the Alaska Road Commission to erect a new bridge across the Ninilchik River at Ninilchik, Alaska, for the following reasons:--

- 1. The present bridge is hazardous to anyone crossing on it and may result in the death or serious injury to someone if it collapsed.
- 2. A bridge is essential to the Community of Ninilchik as the landing field and the Post Office are across the bridge from the town.
- 3. Sufficient material for a new bridge is on hand in the community.
- 4. Approximately ten laborers are available in the town.

5. We the people of Ninilchik will assist the Alaska Road Commission in any way possible if they will consent to this petition.

K. Armstrong John J. Matson Mike Oskolkoff Stev Churrine Alex Kangin Leroy A. Erickson. Mrs. Bill Kvasnikoff Ralph Cooper Mrs. Ralph Cooper Mrs. Alex Kvasnikoff Miss Pauline V. Smith Frank Cooper Joe A. Leman Mrs. Louie Kvasnikoff

£

Mrs. Joe Leman Mr. Chris P. Steik Mrs. Chris P. Steik Mrs. Lars A. Odman Elmer Kelly Charley Cooper Alfred Cooper Wm. Groke John Kelly Mrs. Wm. Groke Alex Oskolkoff Simeon Krasnikoff Sam N. Kraskoff Joe Leman, Jr.

#### inchorage, Alaska

December 19, 1941

## Mr. Clyde Spears Dillingham, Alaska

#### يتر المرجع ومتعلق Dear Sirs

This acknowledges receipt of your letter December 10, concerning keeping the road open between Snag Point and Kanakanak during the winter nonths.

I am contacting Elmer Michelson and will have him attend

MCRels~

HCRe1s

بدرية محمد الم 

te this work. Very truly yours, Transferrance in the state of 

> H. C. Edmude Superintendent

Anchorage, Alaska

Nr. Elner Micholson % Sergeant Oakley Anchorage, Alaska

Dear Sirt

A request has been received from Mr.Clyde Spears at Dillingham, that the road between Snag Point and Kanakanak be kept open during the winter months assuming that this road will not require to be ploughed out many times during the course of the winter. I have informed Mr. Spears that I would get in touch with you and make arrangements so that the road be kept open.

job it is to keep the road open.

Very truly yours,

December 19, 1941

H. C. Edminds Superintendent

Dillingham, Alaska December 10, 1941

Mr. M. C. Edmunds, Alaska Road Commission, Anchorage, Alaska.

Dear Mr. Edmunds:

In view of the dire national emergency which now exists and in view of the fact that the Dillingham-Kanakanak Communities are stratigically important as communication centers, would it be possible for you to make arra genents whereby we could have the road between Dillingham and Kanakanak kept open this winter?

We have a radio station here in Dillingham and the Army Signal Corps has a station at Kanakanak. If one of our stations went out of commission we should be able to reach the other in the shortest possible time.

Elmer Nicholson is now in Anchorage, but he expects to return home soon. If you could give us any assistance, you could contact Elmer through the Bristol Bay Air Service.

We sincerely appreciate your kind considerations in the past and hope that you can help us now.

Very truly yours,

Clyde Spears Clyde Spears

CS/mrs

1.2 and and a t of the Interior 

# F 2 Ë

54

11 . o Hills 105 o Red Lroads

•

2 4 ģ while the fait  $\mathbb{Z}_{2}$ THE OTHER N yonly been able to ċ 5 Ç oald be Ē 1

Ľ Tanki alled upon to b d 13 did nary bo Ċ, 1 75 🕈 🚰 (9 🔁

Ś til. CARLES DOT ON Ľ, 독 đ 510 7 **Pucking** Alter th -р. С g 7

£ F E Alasta Bally religing the untioned in the p l tition have tile F Ę 

Alaste that it wa Ę Ę Linkins 1 두 다루 경 2 

Very truly yours,

C. Ministry

8

ADDRESS REPLY TO ALASKA ROAD COMMISSION

### UNITED STATES DEPARTMENT OF THE INTERIOR ALASKA ROAD COMMISSION JUNEAU, ALASKA

September 16, 1941

Mr. M. C. Edmunds Superintendent, A. R. C. Anchorage, Alaska

× •.,

Dear Sir:

There is enclosed herewith copy of petition for road construction in the vicinity of Campbell Station.

Please let us have a report concerning this, including the probable cost.

Very truly yours,

G. H. Skinner Chief Clerk

Enc.

#### ANCHORAGE CHAMBER OF COMMERCE

Anchorage, Alaska Aug. 4, 1941

Alaska Road Commission, Juneau, Alaska.

Gentlemen:

We are enclosing a petition signed by twelve people, requesting that the Campbell Creek road be extended to mile 105 on the Alaska Railroad. This extension would be approximately four miles in length.

We had a meeting of the Chamber of Commerce this date and a resolution was passed endorsing this petition, and we respectfully request that your body give this all possible consideration.

This would be of great benefit to the people who live on homesteads in this vicinity and would open up further grounds for settlement, also for timber cutting and wood supply.

There are so many reservations around Anchorage at the present time, we are experiencing great difficulty in securing timber and wood.

Thanking you for any consideration you see fit to give this matter, we are

с о Р Ч Yours very truly,

ANCHORAGE CHAMBER OF COMMERCE

BY: <u>/s/ R. S. Bragaw</u> Secretary To the Alaska Road Commission Juneau, Alaska.

We, the undersigned, all being homesteaders or land owners in the vicinity of Campbell Station near Anchorage, Alaska, respectfully request you to extend the present Campbell road to mile 105 on the Alaska Railroad. The proposed route is as follows: Beginning at the present terminus of the Campbell road, which is at the N. W. corner of the N. E. quarter of Section 36 of Township 13 North, Range Four west of the Seward Meridian, thence Eastward one-half mile, thence Southward one mile to the Township corner, thence Southward and Eastward to mile 105 on the Alaska Railroad.

This extension would be approximately 4 miles in length.

This road would give a means of travel to us and would open up more land for settlement.

Signature:

Located on

0 0 0 0 0 0 0 0 0 0 0

Glen E. Fischer

Fred 0. Fischer

George Caras

Wm. J. Scott

Nels Axel Johnson

Jay Russell

E. Sperstad

Ann Hauge

Chris Peppademeteo

Fred C. Fischer

Nolan Hamm

Howard Estelle

#### ALASKA ROAD COMMISION ALASKA ROAD COMMISION Anchorage, Alaska

July 28, 1941

We are share a strate

Mr. Iks F. Taylor, Chief Engineer, A.H.G. Juneeu, Alaska,

#### Dear Mr. Taylor:

MCZ1E

I am forwarding a patition for the construction of a road leading from Kasilof to Kenai, which has been sent in to this office, one copy addressed to you and one to Mr. Hesse and one to myself. I am also enclosing a copy of a letter acknowledging receipt of the patition.

I understand that about 4 miles of road has already been constructed from Libbey's cannery to the wharves at Easilof to facilitate the moving of fish from the fishermen who live in this area and who fish between these two points.

direct to him without any comment.

Yours very truly,

H. C. EDHUNDS, Buperintendent

bepartment of the Interior ALASKA ROAD COMMISSION Anchorage, Alaska

1.2.3

July 28, 1941

and the second

1. 1. . . . . . . . . .

Mr. Runrad Olsen, Kasilof, Alaska.

W. S. HOW MALL Y

that want - - when is the there will be a state

Dear Mr. Olsen:

103:5

oo - Juneau

A Arry Made

Sec. Change &

55.5

This acknowledges receipt of your petition dated July 9th, 1941 asking for the construction of a road " following the beach from Kasilof to Libbey's cannery at Kenai.

This petition is being forwarded to the Juneau office for their considera-tion and your letter will be answered from there.

Tours very truly, 

States and

بالمسلم والجني والجريج بجرافة المعادي والمراجع والمجا

M. C. KDHUNDS, Superintendent

# RIVER. TO FASILOF LD COMPROTING UPPH THE RASILOF ROAD.

C. W. Forunds Sunt. Alaska Road Cornission Anchorage, Alaska Ilesilof, Alesia July 9, 1941

We the undersigned modifients of Verilof and Vendi Vicinity, do hereby Metition you to use your influence and authority in the most effective menuer to obtain the necessary stated improvement to construct a road newelleling the beach from Verilof to Libby's compare on the Verei Niver compositients (iscarce being ten miles.

- I. The importance of this project.
  - (a) No sid farmers at Masilof in distributing their farm produce to sill netters, Libby's connery and Manci.
  - (b) The assurance of foliver of fill net fish to the connery where as menu tikes due to storms the fishermen connot take their deliveries to the scows.

II. Dumber of people served by this proposed road.

- (a) Ten to fifteen farmers would benefit by making this market accessible.
- (b) The selmon crucht from approximately fifty cill netters would be transported over this road to the cannery. (Above cill netters are all residents of Facilof and Kenai)
- (c) mound 400 people in these two localities would be benefited in various ways.

TIL.Construction of road.

- (a) This rood would not be difficult to construct due to high well drained ground next to the beach.
- (b) No streams larger than culvert size.

MAITS Monroel Offen Racy Olan . P. Jinsen Et. Arekinder

ADITRESS

Kasilok

Ferre Conrad Container ninilchek Anulite Jack Coled Hinai Usaac P. Shadira Lener James & Pipinario renni alex Johansen Stenai G. J. Achausen Kasilof C. D. Carlers Hinikarta Here Oxfort MS Minilchie Larry Oskolkoff Gunden k grand Canalkelf Jena Odman Kooken Hurden 2. Amunder Kenni Tiljang Kooly formil Jandenice Kasilof Harry Hackel Kaset Edward Laudal Konidat A. C. Marniel Kasila 2.J. Berg Kenail

Ed. T. othe almans retesand Bernice Haddi frasc Martie Dabille & Freckel C.L. Hickel Co Co Jul Johanson Anchie B. Mi-fane Stanly Mi Jane Eduard 3. gette Roy S. Aven amribert C. mc Ruly ms Wallner Alask Hesmann. Hermonn "UShbg-Foreist / Ste matron Patterson

Hasilet. Karily Kasilof 1 terne Masilot Rasilal Kallol Ausilia Idenai Maselop Kacilot Jacilor Kacilof Kenai Kanai Rinai. Remai Kenni Homai Kenan 10mm Kenne

· · · · · · · · · · golin Consiel Aler & Frankfi Mys. John Consiel Gig Lindgren · · · · · · · · · · · · • • ( • ······ ..... na a seconda de la companya de la co ..... · .... and a second . • · · · ·



.

DILLINGHAM IGLOD NO. 28 PIONEERS OF ALASKA DILLINGHAM, ALASKA

OFFICE OF THE SECRETARY

JUNE 16th.1941.

Mr. Edmunds Anchorage, Alaska.

Dear Sir:

This is being written in some laste so please excuse the brevity, you will no doubt recall the request I sent you a year ago that something be done on that little strip leading from the hospital straight to the beach,

Jack Bourges told me you had given your consent that he go ahead with it but he was unable to get around to it on account of the amount of work to be done around the hospital, last night I asked Elmer Nicholson if you had notified him regarding the matter he told me he had had no word from you hence this little reminder Nr. Edmunds, hoping you will give the go ahead signal on something that is needed very badly, I will co-operate as much as it is in my power to helt the good work along.

Very truly yours,

Thos. F. Gardiner

Department of the Interi ALASKA ROAD COMMISSION Anchorage, Alaska

June 25, 1941

Mr. Thomas P. Gardiner, Dillingham, Alaska.

. . .

Dear Kr. Gardiners

In reference to your letter of June 16th concerning the extention of the road near the hospital at Kanakanak. I have informed Mr. Micholson

that he is authorized to do this work, provided that he has taken care of other projects for several various people in the locality.

We have been trying to fix up the road to Nelsonville and the one to the Scandinavian Cannery for some years, but due to helping out other departments of the Government, this important work has been delayed and I have instructed Micholson that these two projects must be completed before he starts on work which is more or less private, and benefits only one or two persons.

Tours very truly,

Superintendent

co - Kr. E.Nicholson

MCE:S

Department of the Interio. ALASKA ROAD CONMISSION Anchorage, Alaska

June 7, 1941

Second Second

Mr. Prank H. Waskey, Aleknagik, Alaska.

Dear Mr. Waskey:

ч. : <u>)</u> 4. .

This acknowledges receipt of your letter of June 3rd asking for the use of Road Commission equipment to build a branch road from the Wood River road to your warehouse.

I will instruct our man in charge to do this work for you at some convenient time, with the understanding that you are to pay all the costs. While we are permitted to rent our equipment for use on road work, we are not permitted to rent it to people for other purposes, therefore, I am sorry that we can not dig up the plot of ground you wish for a garden.

We expect to maintain the entire road from Kanakanak to Wood River and the portion of the road you mention will be taken care of by our crew the same as the balance of the road.

3 If I have an opportunity to come to Dillingham this summer, I will look you up and we can have a talk about the old times a

Best Wishes,

n N H

Sincerely,

M. C. ROMUNDS

118 Store Wish River-Caunsty Ś ·AG. Probised Wood River-Village 2'-JI:H S. abpy 'ord River Dillingham -W 1 ""/ R Garden Proposed 612

FRANK H. WASKEY Fine Furs

ALEKNAGIK, ALASKA, Jüne 3,1941

Mr.Chris Edmunds, Alaska Road Commission, Anchorage, Alaska.

Dear Mr.Edmunds :

During the summer months, the writer runs a small trading post at Old Aleknagik, justabove the Wood River Cannery of the Alask a Salmon Co. I am desirous of grading and gravelling a spur of about seventy five yards from the present road to my warehouse on the beach, as per rough sketch enclosed.

If at aconvenient time for yourwork in this section this summer, I could secure the use of the A.R.C Bulldozer and your driver, I will gladly pay the Commissions charges therefor . And also pay for the progravelling the spur after grading.

If it is possible for you to accommadate me as above, I would like also, if time and conditions permit, because the use of bulldozer and  $\frac{di}{dr}$ driver for another day, to dig up a plot of ground , near the road 12 about two hundred yards west of the village. for a garden

During the pastmonth there has been considerable traffic over the road between Wood River , and Dillingham and Kanakanak. .

Recently, I asked Jesse Palagio, who operates 4 Taxis out of Dillingham what percentage of his business was over the road to Wood River. He assured me that much more than half of his business was to and from Wood River. Several of the others operating Taxies also compete for the Wood river Business. Mattt Flensburg bases his Waco plane at Wood river, as Shelter is always to be had there and all Dillingham and Kanakanak Bound planes, when the river is rough at those two points come to Wood river to land and load their passengers.

Palagio, Flensburg and Martin Olson have brushed the road in a number of places early in the season. Now that it is dry, the road is in fair shape. When the rains start again, it will be difficult going over four or five short stretches. As the Wood river cannery is not operating this summer, during the canning seaon ,there will be little traffic ,altho the road is always a convenience to many.

But from July 25th to September 3oth or later, there will again be twenty or more families resident at Wood river. These folks and sir isiting friends do thur sing amount of travel back and forth to Dillingham and Kanakanak .

Also du ring the stormy fall weather, practically all of the gas boats from interior, down river, and westward points, anchor in Sheltered Wood re mRever and transact their business in Dillingham by plane and truck.

The writer and others earnestly trust that neeede d maintanance work may be done on the Wood river road during June or July .

Should you come to Dillingham this summer, I h ope to have an opportunity to talk over old times with you, and incidentally tell you of my placer prospects up the Mulchatna.

You no doubt have heard that the old Aralik River and Good News sections are steadily if slowly showing up new creeks.

I am told that even old Butte Creek, sho wed some good bench ground last fall.

Fearing a repetition of conditions during 1917 and 1918, when I tried to work a lease on Willow Creek at Marshall, I am going slow on my Mulchatna ground.

But if our benevolent Uncle Sam, keeps on paying \$35.00 for the yellow metal, I hope despite its distant location to once more open up a coarse gold creek.

With Kindest personal regards,

I am,

Truly, Frank H. Warkey.

ADDRESS REPLY TO ALASKA ROAD COMMISSION

# UNITED STATES DEPARTMENT OF THE INTERIOR ALASKA ROAD COMMISSION JUNEAU, ALASKA

January 23, 1941

٠,

Mr. M. C. Edmunds Superintendent, A. R. C. Anchorage, Alaska

Dear Sir:

There is enclosed a copy of reply to a petition from Ouzinkie for three miles of road thru the village and to Monks Lagoon.

I do not know whether anyone from your office has ever visited this location and unless you have definite information as to the probable location of the roadand the type of ground it will cover, it is requested that at the first opportunity an investigation and report be made. If you do not expect to get down to that territory this spring, it might be desirable to have Carl Johnson make a trip to Ouzinkie---if the work at Kodiak is completed in time---before he returns to Anchorage.

Very truly yours,

Ike P. Taylor

Chief Engineer

Enc.

ENDI

EPARTMENT OF THE INTERICR ALASKA ROAD COMMISSION JUNEAU, PLASKA

Jamuary 23, 1941

Mr. G. S. Gugel, and others Ousinkie, Alaska

Gentlemen:

- .. ----

Receipt is acknowledged of a petition dated November 25, signed by various residents of Cuzinkie requesting the construction of approximately three miles of road.

In view of the many requests for road construction and improvement and due to the limited funds available for road work in Alaska, I believe it is very unlikely that the work you request could be undertaken during the coming summer. However, at the first opportunity an investigation will be made with a view to determining just what is required in the way of road work and the probable cost.

Very truly yours,

Ike P. Taylor Chief Engineer

CCH

United Fishermen of Alaska, Kodiak, Alaska Mr. Hesse, Juneau Mr. Edmunds, Anchorage SKA RCAD

COMMISSION

Anchorage Vebruary 6th, 1941

Hr Carl Johnson General Foreman Rodiak

Second La Sultan

Dear Sirs

2.

....

12

The Juneau office has received a petition for the construction of three miles of read from Ousinkie to a place called Manks Lagoran

In case I do not got down to Kodiak before you get thro with the widening of the road to the Navy Base, I wish you would arrange to wake a trip to Gusinkie at some convenient time and make a report on this project.

The main things we want to knew about the project is as follows:

The distance of the read

a Station , esta

and the state of the second

2. What the construction of it would entail, whether it is grading work, swampy ground, the kind of timber growing on the location, if any.

What facilities and equipment are available for doing the works

3, That the estimated cost of the work would bee

The best way to get the work done, and if laber would be available and at what time it would be best to do the works If any equipment is available, what the prespect is of being able to rent it, and at what figures

The number of people that would be benefitted by the building of the road, and whether you would consider the construction justified

11 S . . .

Tours yery truly

· . . .

NoCondumned#

Coto Juncers

the second states

The name of the storekeeper at Cusinkie is Mr Grimes. petition originated with the "United Fishermon of Alaska, at Kodiaka

. The second

Kodiak, alaska mar. 17, 1941.

Mr M.C. Edmunde Supt. A.R.C. Anchorage, alaska

Alear Sir: I left Kodisk for buzenkie with Jack Benson of the Game Commission arriving there at noon march 14th and returned to Kodiak in The afternoon of The 15th. after a stay of a couple hours in the Village of augintic we went down the coast Three or four miles and camped. From the camp I walked to monks Lagoon and back over most of the way to leuzinkie. The distance between lenzinkie and The Lagoon scales 5 miles on The chart and would require about 6 miles of road. There are some short swamps and small creeks to cross but most of the route is covered with spruce timber up

to 3 feet in diameter. The Timbered part is very rough, one high knoll after another, and from the looks of the shore line which is high and rocky, these knocks may have solid rock close to The surface. The Lagron is at the south end of the island and as a high range of hills cross The island from north to south and from one half to one mile from the The shore The road would have to be located between The hills and The shore line. To construct the road would entail heavy clearing and grading and for a passable anto road would cost at least five Thousand dollars per mile. There is no road equipment of any kind in lazenkie. Some labor may he had after The fislaing season I talked to The head of The Fishermans Union in Kodiak and learned he had never been in Auzurkie but stile maintained They should have a road because roads are being built in other

sections of the Territory. His only other argument was that there was nothing but green timber for fuel around leuginkie and plenty of drift wood in monks sagoon That could be hauled over the road. - hedless to say This wood can be Towed in by boat -There are a couple hundred persons living in auginkie and a monk lives at the Lagoon. No sign of anyone living between The two places. To construct the road would benefit the people of lenginkie to the extent of having a road to joy-ride over and in my opinion is not justified.

• •

yours very Truly

lead Johnson Foreman

### MASKA ROAD COMMISSION

### Anchorage Maruh 27th- 1941

Mr Ike P. Taylor Chief Sugineer Juneau

Dear Sirt

In answer to your letter of January 23rd, concerning a petition from Ousinkis for 3 miles of road thru the villags to Monks lagoon.

reports as fellows:

\* I left Kodiak for Ouzinkie with Jack Benson of the Game Commission, arriving there at noon on March 14th, returning to Kodiak in the afternoon of the 16th.

went down the ceast three or four miles and comped. From the camp I walked to Monks Ingoon and back over most of the way to Cusinkie.

shart and would probably require 6 miles of roads

There are some small swamps to cross, probably 100 yards all told, and same small crocks to cross, but most of the route is covered with spruce timber up to three foot in dismater.

another, and, from the looks of the shore line, which is high and rosky and it is believed that rock is pretty close to the surface of the high places.

The Lagoon is at the South and of the Island, and as a high range of hills cross the Island from North to South and from one half to one mile from the share, the road would have to be located between the hills and the shore line.

To construct the road would entail heavy elearing and grading, and, for a passable auto road it is estimated that it would sost at least five themsend dollars per miles

There is no road equipment of any kind available at Ousinkie, some labor may be had after the end of the fishing seasons

I talked with the head of the fishermone' union in Kodiak and learned he had hemaxaxhemaxim never been in Cusinkie, but still maintained they should have a road because roads are being built in other sections of 2 the Territory. " His only other argument was that there was nothing but green timeber for fuel around Ouzinkie and plenty of drift wood in Konks lagoon that could be hauled over the road.

Meedless to say this wood could be towed in by bast at favorable periods.

Yours very truly

K.C.Zdmunds Sup'te

There are a couple hundred persons living in Ousinkie and a monk lives at the Lagoon. No sign of anyone living between the two places.

To construct the road would benefit the people of Ourinkie to the extent of having a road to joy-ride over and in my opinion is not justified"

Under these circumstances it is apparent that the expenditure of funds on this work is not merited. ADDRESS REPLY TO ALASKA ROAD COMMISSION

# UNITED STATES DEPARTMENT OF THE INTERIOR ALASKA ROAD COMMISSION JUNEAU, ALASKA

February 10, 1941

Mr. M. C. Edmunds Superintendent, A. R. C. Anchorage, Alaska

Dear Sir:

Reference is made to your letter of January 27 enclosing a petition about the Kodiak garbage road.

Last summer Mr. Hesse advised Warren Taylor that nothing could be done on this project until right of way was obtained along the most favorable location.

I believe your reply to the petition covers the situation and I am not writing directly to the petitioners. It is noted that Warren Taylor signed the petition and he should realize that the petition is unnecessary as the only obstacle to the construction of the road is the matter of right of way, since Mr. Hesse indicated in his letter to Taylor that he would be willing to put up the money for the road if the right of way were made available.

Very truly yours,

Ike P. Taylor/ Chief Engineer

CC Mr. Hesse

14

ETL My ADDRESS REPLY TO ALASKA ROAD COMMISSION

MG WIN

# UNITED STATES DEPARTMENT OF THE INTERIOR ALASKA ROAD COMMISSION JUNEAU, ALASKA

February 24, 1941

Mr. M. C. Edmunds Superintendent, A. R. C. Anchorage, Alaska

Dear Sir:

Reference is made to your letter of February 19 enclosing petition from Mountain View Addition together with copy of your reply.

You are correct in your statement that it will not be the policy of the Road Commission to provide what amount to City Streets for the residents of these Additions. I believe that your letter fully explains this attitude.

Very truly yours,

Ike P. Taylor

Chief Engineer

### ALASKA ROAD COMMISSION

Anchorage February 27th, 1941

Hr Iks Pa Taylor Chief Engineer Juneau

## Dear Sirt

أصربته بمجمع العتركي با

**жж**ж

108.6.0

In reference to your telegram of the 26th, concorning the proposed road to come at the City of Anchorage with Richardson field referred to in my letter of December 27th, 1939.

The situation in regard to this project at the present time is that, as anticipated, the City is unable to make any satisfactory arrangement with the land owners, and would have to recourse to legal means to get a right of way if the road is extended along Fourth Avenue.

It is now suggested that instead of soming along Fourth Avenue that the read sonn ets with FIfth Avenue, where a road is already constructed past the Aviation field being a portion of the main road to Palmer.

The changing the location from Fourth Avenue to Fifth presents some engineering problems which preclude the locating of the road along "K" street, principally on account of a high bluff which swings in close to fifth Avenue at the point where the road would take off, and other plans are now being considered to build the road along the bench in a Northerly direction instead of running straight North along "K" street.

The changing of the read will still necessitate obtaining right of way thre private property, until a survey is made the land that will be required is not known- whether the land owners will be more cooperative or net remains to be determined- it is assumed that it will still be up to the City authorities to obtain necessary right of way-

In the meantime I am going to look into the situation so that I can advise you as requested in your telegram of the 26th, concerning construction costs, and will send you a telegram this afternoon after investigating the proposed location on the ground concerning estimated costs of building the

· Yours very truly

Y.C.Idands Supit. ASKÁ ROAD COLLISSION

## Anchorage, Alasha February 18th, 1941

er Jas P. Lusers et al. Mountain View, Anchorage

### Dear Sirs

This asknowledges receipt of a petition sent in by yourself and other persons living in the "Mountain View" subdivision, Mast of the Anshorage Aviation field, to have the streets in the subdivision graded and gravelled in the near future.

While the necessity of your streets being graded up and gravelled is asknowledged, it is not felt that this is a responsibility of the Alaska Road Counission.

It is felt that persons living in subdivisions are somewhat im the same class as persons living in towns- people in incorporated towns are taxed in order to take of their needs, such as roads, sewers water and light service etc. and the Alaska Road Commission is not permitted to de work within the city limits.

While the Mountain View subdivision is not within the city limits of Anchorage, the situation is practically the same, except that you are net incorporated, you have the same problems as the people in the townsite. ويرتبع والمترج المسترك المسترك

The building of streets and their maintenance, whether a town is incorporated or not, is not permitted with our funds, therefore I regret I am not able to do maything for youe

and the second state of the second

Respectfully

· · ·

H.C.Zdmmda SED'L.

tada Junch

ISKA ROAD COMMISSION

Anchorage February 19th, 1941

Mr Ike P. Taylor Chief Engineer Juneau

### Dear Sire

I am formarding a petition received from the residents of the "Nountain New Yiew Subdivision", located approximately three quarters of a mile East of the Anchorage Avaition field, asking to have the streets of the subdivision graded up and gravelled, and a copy of my reply thereto.

They claim that ninety two homes have been created, that children have to come to Anchorage to school, that household necessities have to be delivered to their homes continuously, and that the men have to travel bask and forth to work on the mirbase projects

Thile the residents of the local subdivisions have mustly been in difficulties during the storm about ten days ago, obtaining no help from the Alaska Road Commission in opening up their streets, there is going to be a terrible mess later on in the spring, when the ground begins to theme

at this time, no doubt, there will be frantic calls and demands made for assistance, not only from this one subdivision, but several others located South and East of town.

With the entra traffic in this visinity, we will have our hands full with the main roads in the spring. it has been mip and tuck the past few years beeping the roads open during the breakup. we used two different reutes and a detour last spring to travel between Anchorage and Whitney, and conditions are going to be much more severe this year than at any previous time.

I understand we are not, it would be impossible for us to do anything at a time when we have our hands full keeping the main arteries open.

This no doubt you understand this situation, I am commenting upon it at this time so that I may be advised in time in case there may be some change in the policy of not doing any work for persons living in sub divisions outside the town limits.

While the petition states that a number of homes have been huilty the majority of the houses observed seem to be mostly shacks.

Yours very truly

M.C. Romanda, Sup't

Anchorage, Alaska January 17th, 1941

### PETITION.

The Alaska Road Commission

· . . . .

Sir

We, the undersigned, respectfully patition your department to grade and gravel the streets in the Mountain View addition to the City of Anchorage, Alaska, and in support of this petition we represent that we are bona fide residents of such addition, that ninety two homes have been erected and are now occupied, principally by families; that the present condition of the streets are such that it is an unnecessary effort to secure deliveries of houshold requirements , and is inconvenient for children attending school and for adults to reach the bus line and we recommend that an early effort be made to relieve this condition.

Respectfully submitted

Joe. P. Lucero Edmund Samve 0. Stanley Tollfsen Peggy Le Blanc Leon F. Le Blanc Henry C. Hansen John A. Vanover Ethel A. Ross Dan S. Ross Kay Westoner Roy F. Turner Thelma Sauve Mary J. Bachm Joseph F. Baehm Ora dane Collier Ernestine Adams M.E.Edmonds Mrs Simon Hebert Nellie Edmonds A.R.Wassenkan Thelma Wassenkan Norene Lacero L.N. Sprague Mr Torbergson Mrs Norman G. Lange Ann Lange Lorraine Cuendet Lamon Bayle

Clara Rosen James Rosan Frank R. Vaile Rita Hamlin Roy Hamlin Earl Petrie Mrs M.E. Petrie Willis K. Larsen Myrtle M. Larson Mr Lawrence Hutchings Vena Ida J. Hutchings Alex Jourdain Ellen Jourdain Mr W.H.Darch Mrs W.H.Darch Eva Starbard Rov Starbard Velda Starbard Roy Starbard Jr Vera Warehime Guy Mrs S.P. Garton Marie Struthenberg E.W.Hall Lowell R. Wiles T. Burrell Henry Beyer H.L.Godardun Leon L. Dudley Mrs Douglas Pranitz Donald J.

Douglas Pranitz Mrs Ken.L. Pravitz Ken L. F.D. Hancock J.T. Wallace Mrs F.D.Hancock Betty Miller Joe M V. Miller Frank Rowley

Stanley L.Rinehart Edith C. Rinehart Mr Herman Black Mrs \* Peggy Foster Eugene Foster Simon Dlafert Warron Adams Alvin J. Collier Roy L. Slyter W.F.Delap Howard L. Beebe Andrew A. Bandy Dale Pierce Arthur J. Flatt Dolly Rose Elsie M.Stanton

Neva Stiles Carrol Rolls L. Kintz Mrs Edwin Bobrofski E. A. Ester Hanson Dan McCulloubh Mrs Dam McCullough This C. Price Rob\*t H. Romig

## KODIAK PETITION Sheet No. 2.

Signers +

Ray Dell Mrs Ray Sell Alf Madson Arthur L. Beek H.R.Lander Burley G. Barton Mrs J. Laughran Nick Lahr ALS Porgramment Mrs Alfred Liam Bill Morgan Mrs Its Morgan Mrs. Ben Kraft Mrs R.F. MaDenald Hay MacDonald Harry Morrison Mrs Una McDonald Ahgel Valensucha S.H.Seard Rudolf Wukstron Perman Telder Geo. E. Waterman Chas F. Toback Dallas No Hogim C.W.Johnson Charley Ceok . Henry J. Horn Bay Hartin Tem Greats. MaJa Ceom Jack Bensen Time Pa Gilmore Clark Odehirk Harry H. Farmer O.E.Olsen Fred Folberg Saligustafsen C.B.Werren Carl Heytz T.J.Clark Jack Cousens

Oscar Sackersen Mrs Seatt Stream Scott Stream Alvim J. Noore Issas Bubley B.H.Vigas Donald Heaton Born Formon R.F.Szyder G.L.Sherman Wm Hardin Jesse Relsen Chas D. Hopp Cliff Sumerlin S.B. Thorsheim Bill Wynkoop Enoch Uniller Andrew Petersen Mrs Andrew Peterson **Eli** Matrokin Mr.s Lrocul Sears Hrs & Liets Gecar Selson Til.Terman Sig Krometad Louis Vensen Freds Blinn Marvin Lo Larson, Jro. Coeil By Bolsel Kally Grearoff Edi Monson Elvin Allenste Ralph Hansen Karl Brunstad Edward Getty Chas C. Haushton Enna Maughten Floyd Garner Joe Tyler Jurig Swam

C.Sillethnon **Sid W. 014** Tom Williams Barry A. Sank Steve Barneys Vera Pierce Wayne Walclup Mary Wilson Raymond Cole Barbara Demidoff Real L. Larsen Wilton White Dagoar Hansen William Frame Clayton Deland Walter Ottos Kraft We Willer Louis Thompson W.A. Thomas, Sre R.V.Kotoff Martin Gabrielson Smil Knudsen John Hubley John Thewik Jack Allman Frank Marshall Jessie Marshell. Clarence W. Selig Warren A. Taylor Gene D. Hotevitsky

It is noticuble that Erskins and his employees have not signed this petition, noither has Dr Johnseme

I

PETITION

#### TO THE COMMISSION ALASKA ROAD

we, theundersigned residents of Kodiak, Alaska, respectfully submit petition for the following road work, which is outside the corporate limit of the town of Kodiak; namely, an extension to the present Mission road to and thre the homestead of C.E. Bryan.

This road is needed to serve the homesteader and further serve the town of Kodiak because it is contemplated to locate the city dump at the end of the road requested in this petition

NORMAN Noble Jess Blinn J.W. Judge E. Bakke Jack Graham Al Manihant E. Mejnusen Gee. Magnusen Nicholas Duff R.H. Chadwick Carl W. Pajoman Harry Heryen Talmage L. Smith Frank M. Herman RoJa Lee. C.W.Hinds S.E Burdman LaRa Bemis Robert Mahle Charlie Marchall R.E. Naughten CLE-Alexander Jack Olsen Fred A. Henton W.E.Hansha H.G.Date J.N.Rhedes G.A.Robinsen Julian S.Ash F. Latitonen Ben Kraft Chas Ma Holdes

i da an se

🗟 W.A. Andersen Alfred Liam Clarence H. Freeman Stuart H. Mickels Lionel Shurayloff Midge Long Karl Armstrong H.F Polter Mrs O. Mahle R. Gillig Walter Panemaroff Victor Norton Anton Kwas Remot P. Conlin W.E.Jaman G.V. Hislson G.A. Phillips Wm H. Bollier Fritz Morrison Arkadie Pestrikeff Mile R. Kapp Stanley C. Gray Julian Morrison C.P. Haugen Fred Mahle John Blom Mrs Fred Mahls RC.L. Carlson Ben Guytness Sally King Skirley George 0.D. Deelly Sterling Alfred

John H Brodikorb A.H. Buseby Newt Ingersoll Nels Lantz Dan McCall D.B. McKinhay Joe Anderson ReJ. Leendertsen Jack Liptrap Mrs Jack C, Liptrap Stells Anderse Harry T. Becker A. Morrison. Mike G. Putseles Harry Brown J.N. Stoffgen Jorgen Felduska Christine Larsen Seth Fersgren: Andrew Torland R.C.King C.R.King Brs C. King Mike Agolff Jack Delane Mrs Jack Delame Dr A.Bates Jones Mrs A.Bates Jones R.L.Lunday George O. Thompson George D. Sorogge H. Olafson

Melvin Johnson John Holland David Shapiro 0.S. Campbell Miral D. Chase Archis Grebler W.E.Falconer R.F. Pollman Fred Whited Jack King LaLa Shaw Andy Jorgensen E. Sorla Helen King A.W. Combes B.E.O'Neill Fred E. Lang Ross Mutley Al King Mrs Glen Palmer Mrs C.E.Bolsel J.M.Kessler Paul C. Homes S.D.Austerman Irene Enges Sadie Herring Georgia Sumerlin Fred Sargent Lloyd W. Swam Osear Brenick Chas Madgen

PHONE MAIN 48

## ALMER J. PETERSON ATTORNEY AND COUNSELOR AT LAW ANCHORAGE, ALASKA

September 17, 1940

Mr. M. C. Edmonds Superintendant Alaska Road Commission Anchorage, Alaska

My Dear Mr. "dmonds:

Inclosed fina petition mailed to me from residents of Palmer, asking me to see that the letter got in the proper hands.

Knowing that you were the right person to send the petition to, I am doing so, hoping that you can help those people out.

I am,

Very truly yours,

Elen Aleta

sgp/AJP

ALASKA ROAD COUNTSSION

Anchorage Sept. 18th, 1940

In Almer Peterson Attorney Anchorage

Dear Mr Petersons

This seksowiedges receipt of your letter of September 17th, formarding a petition signed by various homesteaders at Palmer for the improvement of a road running North past the house of Ed Useek.

While our funds for this season are practically expended, I will look into this situation the next time I am in that vicinity with a view of making any improvements possible with our limited fundse

This road has already been graded by the Alaska Road Commission, and should not require much work to put it in good shape as far as grading is concerned, and no doubt we will be able to do something to grade it up, althe there is not much change of putting gravel on at this time-

Years very truly

H.G.Idmunds Sup<sup>1</sup>\$

### ROAD COMMISSION

WHEREAS: All public market roads are graded and surfaced in the Palmer district, we the undersigned are making a written request that the Public Road, extending due North of Falmer, and which continues North where the Palmer--Anchorage road turns to the East about 3/4 of a mile North of town, be graded and graveled for about 2400 feet, beginning at the Ed Ueak place. WHEREAS: This road has considerable traffic WHEREAS: This road is almost nom-passable during bad weather WHEREAS: this road will be used for a to market road WHEREAS: It will serve as a year around road to several home

owners, with the possibility of many more, We the undersigned feel

that this is a just and reasonable request

Mc Vicker McVie dus a Uleck. Vanine Ajodin Max Shinod Aflivanaon

# UNITED STATES DEPARTMENT OF THE INTERIOR

GENERAL LAND OFFICE

DISTRICT LAND OFFICE Alaskan Fire Control Service

CCC COOPERATION Alaska Road Commission

Anchorage, Alaska July 20, 1940

Mr. C. E. Edmunds Superintendent Alaska Road Commission Anchorage, Alaska

Dear Mr. Edmunds:

Reference is made to the road petition submitted to your office for building a road south of the Oil Well road for an approximate distance of 2-1/2 miles which would serve a group of homesteaders located in that region.

Please be advised that if your organization will make the road survey, we will be glad to cooperate with you in the construction of this road.

Our work will consist in slashing, clearing the right-of-way and other hand work, such as placing corduroy on the swampy sections.

All of the above will, of course, be contingent upon the availability of CCC labor.

Very truly yours, Tchimala

W. J. McDonald Senior Forester

Enclosure Extra copy for Mr. Edmunds

## ALASKA ROAD COUNTSSION

Ancherage Sept. 13th, 1940

Mr W.J.McDonald Senior Forester Alaska Fire Control Service

Dear Mr McDonald:

and the to de

In reference to your letter of July 20th, concerning the building of 2-1/2 miles of road South of the oilwell road to serve a group of homesteaders located in that area.

The Alaska Road Commission has made a survey for this road for a distance of one and a half miles South of the Oil well road, which takes in most of the persons who are interested at this time.

The location follows the property lines , conforming to the general practice of this office of keeping on the section or centers of sections where practicable where the locality is thickly settled.

Yours very truly

M.C.Edmunds Sup'te ALASKA ROAD COMMISSION

Anchorage August 12th, 1940

hr The P. Thylor Chief Engineer Juneau

Dear Sire

I am forwarding a petition received in recently from some homesteaders off the cilwell road, together with a letter from Mr W.J.McDonald Senior Forester, concerning the project.

As Mr HeDonald is interested in getting work for the GGC, and this road will serve the purpose of the road which was proposed to be built Seuth of the Gilwell road, but which is now abandoned on account of being inmthe Army reserve, I have informed Mr MeDonald that we would make the survey when we had a man available.

There is only necessity for two miles of road at this time, a lthe it is hard to say, the way houses are springing up all over the sountry here, how much more may be needed by the time we get a round to making the survey.

> Yours vory truly ReCondmunds Sup'te

TO THE ALASKA ROAL COLLISSION:

We, the undersigned, all settlers in Sections  $\underline{12.12} - 4$ ,  $\overline{T13N}$ , R3W petition the Road Commission for a road survey.

Mr. McDonald, of the Fire Control Office, has referred us to you.

Eline M. Cunningham Brik Hilding anderson

LOKN

Anchorage, Alaska July 16, 1940



## TO THE ALASKA ROAD COMMISSION

، ، بر ال

We, the undersigned, all settlers in Sections 12-13 and 14, in Township 13 North, Range 3 West of the Seward meridian, petition the Alaska Road Commission for a read survey to serve our homesteads.

The distance of the read is about two miles, with a possible extension of one half mile more.

Sime

Blanche Cumingham

Erik Hilding Anderson John DeLorns

Sec. Aug.

Marion Re Johnston

R.A.Fidler.

Anchorage, Alaska July 16th 1940

in in the

с, <u>, ,</u> , ,

1.000

### ALASKA ROAD COMMISSION

Ancherage August 135h, 1940

Hr Ike P. Taylor Chief Engineer Juneau

Dear Sirs

I am forwarding a petition received from persons living along the Otia Lake road and an extension towards Geose Lake, which would call for the building of a road about one and a half miles from the end of the present road near the radio beam station of the Can, which would serve about ten persons.

The clearing on this road is very light, and it would be very easy to construct, it is estimated that a secondary road could be graded up with SMM me surfacing for \$2,000-00; a bout half of this distance is already covered by the present road to Otis Lake.

A lot of people seem t o be living in this vicinity, and the building of this road is recommended.

Tours very truly

X.C.Edmunds Sup't.

August 9th, 1940

old

PETITION: To the Alaska Road Commission

SUBJECT: Improvement of the road known as the/Lake Otis Road , and its Extension to Goose Lake, and to homes en route.

We the undersigned, being residents in the district served or reached by the above named road, do petition the akawa Alaska Road Commissionte improve and maintain the above named road so that we may be able to use said road in commuting to Anchorage and to enable our children to attend school.

### SIGNED.

H. B. Sutherland

John Karth

..., •

C.B.Atkinson

C.E.Gallagher

Peter Close

Melvin D. Hermansen ) Leona Jean \* ) one family Leonard \* )

Charles Hermansen ) Julia \* ) one family Bernice E, \* )

There are three other parties interested who were not available to sign the petition

Petition for the improvement of the Lake Otis Road

H.B Sutherland lives in the	Northwest 1/4 of	Section 29
John Karth	d±	tte
Peter Close	Northeast di	tto
C.E.Gellagher		tto
Melvin D. Hermansen ?	Horthwest Southwest	Section 28 * 21
Hermanson ?	and hand have a set	ation 98

Spectary (

5 g X - 5 e

North half of section 2

C.B.Attinson

August 9th, 1940

To the Alaska Read Commission PETITIONS i da ser a ser 21.5 18 1 

Improvement of the road known as the/Lake Otis Road , and its SUBJECTI Extension to Goose Lake, and to homes on route-

We the undersigned, being residents in the district served or reached by the above named road, do petition the sharks Alaska Road Commission to improve and maintain the above named road so that we may be able to use said road in commuting to Anchorage and to enable our children to attend schools.

SIGUE

He Be Sutherland

John Karth

Concerning in

and Victory

G.B.Atkinson

G.K.Gallagher

Teter GLose

Se a contra Melvin D. Hermaneen Leens Jean ene family Leenard

- **-** -

Start Bar Charles Hern Julia.... ene family Bernice

There are three other parties interested who wore not available to sign the petition

Anchorage August 12th, 1940

Mr Ike P. Taylor Chief Engineer Junsau

Dear Sir:

I am forwarding a petition received in recently from some homestenders off the cilwell road, together with a letter from Mr 3.J.McDonald Semier Forester, concerning the project.

As Mr McDonald is interested in getting work for the CCC, and this road will serve the purpose of the road which was proposed to be built South of the Oilwell road, but which is now abandoned on account of being instha Army reserve, I have informed Mr McDonald that we would make the survey when we had a man available.

There is only necessity for two miles of road at this time, a lthe it is hard to say, the way houses are springing up all over the wountry here, how much more may be needed by the time we get a round to making the survey.

Yours very truly

M.C.Edmunds Sup't.

### TO THE ALASKA ROAD COMMISSION

We, the undersigned, allocttlers in Sections 12-13 and 14, in Township 13 North, Range 3 West of the Seward meridian, petition the Alaska Road Commissio for a road survey to merve our homesteads.

The distance of the read is about two miles, with a possible extension of one half mile more.

Signed

Blanche Cunningham Erik Hilding Andersen John DeLorne Marion R. Johnsten R.H.Fidler.

Anchorage. Alaska July 16th 1940

Kodisk, Alaska Tay 15,1340

. . . . .

Mr. Chris Edmunds Superintendent, Alaska Road Jommission Anchorage, Alaska

We, the undersigned, all residents and property owners along the hillside extending from the above the old Russian cemetery, in that part of Modiak, Alaaka, known as "Brooklyn", to that unnamed stream flowing easterly from the Frokine dam, respectfully request the Alaska Road Commission to grade a road along the said hillside for the use and convenience of the undersigned, as there is at present no roadway serving that part of the town of Modiak, Alaska.

Blance Lewis Albert Carlson Seorge O. Thompson Chris Jensen Mrs. Chris Jensen Mrs R. P. Jophey Roy P. Jophy 7. A. Petri A. J. Elf Loene Brris Betty Harron Ben Kraft Vidge Hong Phoebe Juchanan Mrs. C. McKellar Mrs. E. H. Van Meter Jarl #. Pajoman T. ---- Juith

John Stenlund Elmer 3. Harroy N. D. Harris George Dalilo B. L. Shackalforg Wanen A. Tayler H. E. Smith I. d. Aver Frank 3. Lippard Mrs. F. 4. Lippard Mr. and Mrs. Carl Hinkle R. V. Langhead Ars. S. B. Thor sheim Mrs. Jecil E. Hensel Jecil C. Hensel Margaret Roman Preelov Fell H: W. Edwarde



ADDRESS REPLY TO ALASKA ROAD COMMISSION

# UNITED STATES DEPARTMENT OF THE INTERIOR • ALASKA ROAD COMMISSION JUNEAU, ALASKA

May 10, 1940

Mr. B. J. Bingle Palaer, Alaska

Dear Mr. Bingle:

Your letter of April 29 (enclosing petition) addressed to Mr. Edmunds regarding the road to Fish Creek has been referred to this office.

The road from Knik to Fish Creek, as you state, was built by private interests, and Mr. Hesse, the Territorial Highway Ingineer, recently received a letter from Mr. McDougal requesting the territory to take over the maintenance of this road. Mr. McDougal stated, however, that he would expect to be reincursed for the cost of the construction of the road if it were taken over as a public road. There is absolutely no way in which either the Territory or the Alaska Road Commission could reimburse Mr. McDougal and others for the construction of this road. Before the construction was undertaken by private parties the project was referred to both the Territory and the Road Counission and because of the purpose for which the road was desired neither agency felt justified in undertakin; the work. It appeared at that time that the only reason for the road was to enable the mine operators to handle their freight somewhat cheaper than by way of The Alaska Railroad thru Wasilla. While this uncoubtedly made a desirable project from the standpoint of the mine operators, it did not appear to justify its construction with public funds. I am sorry that I can offer you no encouragement on this portion of the request.

The road from Fasilia to Knik will be maintained as in former years so that it is at least passable. We are not in a position to provide a surface for the entire road at this time.

Very truly yours,

Ike P. Taylor Chief Engineer

Ce champs -

1

## ANCHPRAGE MAY 3rd, 1940

TAYLOR

JUNEAU

PETITION IN MAIL FROM BINGLE RE CAINTAINING ROAD FROM KNIK TO FISH CREEK STOP SINCE MAILING HAVE RECEIVED LETTERS ON SAME SUBJECT FROM GENERAL MANAGERS OF THE COOPERATIVE ASSOCIATION AND THE ARRO WHICH ARE BEING FORWARDED JUNEAU

EDMUNDS

### MLASKA ROAD COUNTSSION

iny 2nd, 1940

Mr The P. Taylor Ghief Engineer

#### Dear Sirs

I am formarding a potition received in the last smil from the Reve BeJ-Bingle, of the Freebyterian Church, at Palmer, relative to the maintenence of the read leading from Knik to Fisk Greek, this being a portion of the read built by MeDeugal and the Caduallader interests leading from Knik to Geese Baye

They also ask for the construction of a short spur lending from the road at Fish Greek towarus deep water, so that they can get beyond the mouth of Fish Greek to do their fishing.

Tours very truly

M.C.Romunia Sup\*ta

ALASKA ROAD CONTISSION

Anchorage

Mr Ike P. Taylor Chief Engineer Juneau

Deer Sirt

In reference to my letter of May 2nd, concerning a petition started by the Rev. B.J. Bingle, of Palmar, for the maintenance of the road from Knik to Fish Creek, and the construction of a short spur from Fish Creek to the fishing grounds, I am now enclosing two additional letters received om this subject, one from Mr Stock, the general manager of the Matanuska Valley Permers Cooperative Association, and the other from Mr Herbert C, Hanson, the general manager of the Alanka Rural Rohabilitation Corporatione

Yours very truly

M.C. Manuels Sup'te ADDRESS REPLY TO ALASKA ROAD COMMISSION

# UNITED STATES DEPARTMENT OF THE INTERIOR ALASKA ROAD COMMISSION JUNEAU, ALASKA

March 5, 1940

Mr. Geo. H. Weatherell, Secretary Talkeetna Commercial Club Talkeetna, Alaska

Iear Sir:

Mr. Edmunds has forwarded to me a petition signed by you and other residents of Talkeetna and vicinity, requesting improvements of the winter trail from the lower reters Greek crossing to Cache Greek.

You are advised that this work will be included in our program for the coming season and will no doubt be carried out early this fall,

Very truly yours,

Ike P. Taylor Chief Engineer.

CC Edmunds IPT:IW ADDRESS REPLY TO ALASKA ROAD COMMISSION

# UNITED STATES DEPARTMENT OF THE INTERIOR ALASKA ROAD COMMISSION JUNEAU, ALASKA

March 6, 1940

-----

Mr. C. C. Brix Palmer, Alaska

Dear Sir:

Receipt is acknowledged of your letter of February 22 and of two petitions signed by a number of residents for the construction of a road up Moose Creek. In when of the limited funds available it is unlikely that it will be possible to undertake the construction of this road during the coming season. Practically all of our funds are required for maintenance and necessary improvements of the existing roads.

You may be assured, however, that this project will be given consideration along with numerous others which have been requested, when funds are available.

Very truly yours,

Ike P. Taylor Chief Engineer

IPT:IW CC Edmunds



W L N

LASKA ROAD CONNISSION

¥ +

2

# Inchorage

# in: The P. Taylor Chilaf Enginess Jumeau

.

Dear Sirt

Glub", conserving the macessity of doing some work between the Poters Creek bridge and Cashe Greek, particularly with reference to a winter road, with recommendations that charges are made from the present route, which goes up Black Greek, so that the road is taken out of the creek bottom and put on higher ground on their bench so that a lot of wat ground issweided which has to be bridged in many places when crossing Black Greek. I am formaring a petition sent in by the Talketn 

between Peters Greek and Spruce Grotk, rest, there would not be over the ground, to say Greek, where many high bathins are out by the stree I am aware the statements made in the petition are be much work entailed to change the winter road as what could be done but I would hesitate, without going towards going up the laft limit 607

that this read should be Peters Greek to take care of the operations of the road serves a large number of people during the summer time, and I feel this road should be gravelled as programmed to the arossing of Upper While there is some doubt take care of the numerous outfits Peters Creek Mining Co, or uncertainty concerning the there is no question Ħ this area. ruture but that

the winter or spring. te outfits above the emyon. or to operators on Gache Grask, under ordinary equilitions, as it would be too dangerous to freight thro the canyon during. wittons, as it would be It is also true that this road is of no value as a winter road

the past for years. benefit the Fairwiew district, where mining The work done along the winter route to Spruce Greek would also has been on the increase during

Muniper, operators this year, especially as very little a great help to the miners in the of the operators are in favor for many years. It is believed that the work AULX PER 2, 11 11 Cache requested to Spruce Creek would Creek district, and as an is recommended that it be dome been dane for the a largi 

Tours very truly

M.C. Admunds Sup't

Talkeetna, Alaska February 12, 1940

Alaska Road Commission Anchorage, Alaska

#### Attention: Mr. M. C. Edmunds

In accordance with the conferences with Mr. Taylor, at Juneau, and with you at your office in Anchorage, we submit herewith the outline of a program that we believe would prove beneficial to all of the interests of Cache Creek; Dutch Creek; Upper Peters Creek, and the Fairview Districts.

COPY

With the road now in existence between the Susitna River Landing, opposite Talkeetna, and the Peters Creek Bridge, good for both Summer and Winter hauling, we feel that the interests of everyone concerned would be best served by a program calling for extension from Peters Creek Bridge, directly over the high ground extending from the far end of the bridge to the Black Creek Summit; thence, by way of Spruce Creek, up the Left Limit of Cache Crek.

Under present road conditions all of our Winter freighting is by way of Lower Marten Creek and Black Creek to the Summit, and thence by way of Spruce Creek and the valley floor of Cache Creek. Use of this route entails the construction of many bridges along Marten and Black Creeks, and as these crossings go out every Spring the work must be done over each year. Also, the present toute up the valley floor of Cache Creek necessitates the building of many bridges each year.

It seems to us that if the first two hills, situated a short distance beyond Peters Creek Bridge, are bulldozed to grade, and a road bulldozed up the Left Limit of Cache Creek, that the Winter movement of freight will be greatly expedited and the per ton cost materially reduced. At the same time it appears to us that this program would be comparatively inexpensive and that it can be completed in a short time.

The extensive drag-line operation on Peters Creek, with camp at Petersville, will be finished during the Summer of 1940, and while the road now constructed between Petersville and Elwell Bridge is very valuable for Summer hauling, as you are aware the road along the Peters Creek Canyon Rim will not make a desirable or safe winter road.

In order that yoummay have a record of the sentiment of the men interested we have affixed our signatures below to indicate to you that the above plan would meet with our whole-hearted approval.

Respectfully yours,

TALKEETNA COMMERCIAL CLUB

By Joseph Kummenaker President

Geo. H. Meatherall Secretary

Cache Creek Mining Co. by C. P. Morgan, Mgr. H. W. Nagley James G. Beaver Fred Negus Bud Stanton Larry Cummins C. M. Reeve Thos. J. Thompson Geo. A. Nelson James A. Galbreath Sam E. Wagner George P. Perkins Mrs. Isabella McDonald Johan Hill J. M. McDonald Bert Haskins Albert Stinson John T. Campbell George D. Poggas Bert Fagerness Ted Wasson John Stanton Mike A. Tryste Frank Lee Walter Minano Cal Reeve Matti Hamburg

## Anchorage February 16th, 1940

Talkeeina Germorcial Club

#### Gentlemen

This exhowledges receipt of your letter of February 12th, concerning the location of a winter freighting road from the crossing of Fetors Greek to Cache Greek by way of Spruce Greek, and the dozing of a Winter road on the left limit of Gashe Greek to the operations at the bead of the creek.

The lotter is being forwarded to Juneau, and will be given sensideration when the work for the coming season in the Talkestna area is decided upon.

While I am fairly fimiliar with the ground between Peters Greek and the mouth of Spruce Greek, and do not think there would be serious obstacles to the work required between these points, I would hewitate to affer an opinion as to whether it would be feasible or not from the mouth of Spruce Greek to upper Gashe Greek along the left limit of the greeks where I believe some high banks would be ensountered.

Jours very truly

N.C.Linunds Sup\*te ALASKA ROAD CORRISSION

Anchorage Getaber 27th, 1939

tr Iks P. Thylor Chief Engineer Juneau

#### Dear Sirt

In roply to your lotter of November 22nd, 1938, concerning a petition sent in by interested parties for a branch road loading from the Archangel read up Raed Greek.

The status of the work being done on this creek consists of prospecting. There are five outfits who have been doing considerable work in this press, but at the present time only two outfits are working this winters

Considerable work has been done on a small scale, two small camps have been established in the basin at the head of the creek, and two camps constructed high on the hill sides.

The main requirement at the present time is the location of a road which later on can be made into a truck read, with enough work done on it so that supplies may be hauled by tructor to the head of the creek.

This is a comparatively simple matter, it is believed that \$1,000.00 would do this work, a road could be built on the right limit of the creak along the bench which would be about one wile long, there would be some rocks to remove but the maximum grade required would be about ton per cent- this road would leave the present road about 2.25 miles from the junction with the Willow Greek road.

Cne of the outfits have a small prospecting sill which might handle ton of ore a day, but this can hardly be classed as a real millo

The sen interested, a bout eight, said they would be glad to do any work to help out on the road during the time we had a dozer working, there would be numerous rock culvarts to sonstruct and some powder work to de-

The men concerned are very optimistic, as prospectors usually are, but Reed Greek is in a very promising area, and it is believed that the small emount of work required, which would enable them to take their mining timbers coal, powder, and other supplies to the head of the creak by tractor instead of having to pack on their back in the summer , is justified, and it is recommended that this work be done next summer when we have equipment in that yiginity.

Yours very truly

M.C.Bdanyda Sup\*t ADDRESS REPLY TO ALASKA ROAD COMMISSION

# UNITED STATES DEPARTMENT OF THE INTERIOR ALASKA ROAD COMMISSION JUNEAU, ALASKA

November 22, 1938

Mr. M. C. Edmunds Superintendent, A. R. C. Anchorage, Alaska

Dear Sir:

We have your letter of November 15 enclosing petition for a branch road up Reed Creek.

Please advise those concerned that the construction of this road will be given consideration along with numerous other requests when preparing next season's program. It is not possible to make any definite commitment at this time as the amount of our appropriation and the Territorial appropriation for next year will not be known until in the spring.

In the meantime it is requested that you determine just what actually is underway in this area; whether it is all prospecting or if there are some actual milling operations. If the latter, advise how many and the number of men employed.

Very truly yours,

Ike P. Tavlor,

Chief Engineer.

CC to Mr. Hesse, Juneau, Alaska.



#### LASKA ROAD COMMISSION

Anchorage December 2nd, 1938

Mr C.F.Paterson Anchorage

#### Dear Sirt

In reference to the petition forwarded thre this office for the construction of a road up Reed Creek, I am advised by our Juneau office as follows:

" Please advise those concerned that the construction of this read will be given consideration along with numerous other requests when preparing next season's program.

It is not possible to make any definite commitment at this time as the amount of our appropriation and the Territorial for next year will not be known until the spring"

. Yours very truly

M.C. Edmunds Sup<sup>†</sup>1

> ANCHOR 1, November 1st, 1938

X

Mr M.C.Edmunds. Sup't Alaska Road Commission

Dear Sir:

We, the undersigned, being quartz mine operators. miners and prospectors in the Willow Creek District, are veby desirous that a read be constructed about one and a half miles long on upper Reed Creek, being about one mile North of the Mabel mine, where, at the present time at least ten different groups of claims are being developed, and others would be doing considerable work if transportation could be made available by the construction of a road

W. G. SMITH

. .

RAY C. FERRIN

T. S. MCDOUGAL W. H.T. O'NEAL

SAM ERICKSON C. B. HASH

LLOYD MCNALLY LIEF JACOBSON C.F.PETERSCN MARTIN CASING OLE JOHNSON

N.J.GAIKBHA

C.E.QUINTON

Alaska Willow Creek Gold Mines Patsy Association Fish Mock Inn Bonnie Group Fern Mine Cliff Group Frickson and O'Neal

Cliff Fraction

M. P. M.

Snow Bird Group

Cornwall Group

Patsy Mine

The relief cabin Nancy-Susitna needs repairs as bears broke in, door damaged and window broken. Tripods replaced and windfalls cut out.

Susitna: Aviation field to be cleared and trail to lone island cut out, windfalls and brush.

Month of Alexandra-Tundra: Windfalls and brush to be cut.

Tundra to Theodore: Tripods replaced.

Theodore Beluga: Tripots replaced and brush cut out. Cable stretched acorst the river. Several people built a raft this winter and nearly perished in the ice flow, after the raft broke up.

THE ALASKA ROAD COMMISSION, M. C. EDMUNDS, ANCHORAGE:

The foregoing is a petition from the residents of Susitna, in which they are asking for some road and trail work and improvements generally.

There is considerable activity in that region recently, considerable placer mining, homesteading and other things of that kind.

I would like to ask your consideration and do all you can: for them. That section lies in the western part of my precinct for which reason the petition has come to me for dispatch to you. The fulks over there are <u>real people</u> and are trying hard to make a go of things.

Please give them a hand and I am sure km it will be deeply apprediated.

And I will personally thank you for all that canbe cone.

Sincerely yours

Opiqual feut to Suman with inition a nice lite, 6/9th to House Williersch. Wasiles Howard W. Wilmoth Commissioner, Wasilla, Alaska.

#### COPY OF PETITION OF MAY 22, 1939 from Susitna, Alaska.

#### PETITION FOR ROAD IMPROVEMENT.

To the Alaska Road Commission, Anchorage, Alaska, for the repair of the trail Nancy-Susitna-AlexandrapTheodore-Beluga-Tyonik.

Shem Pete Terry Stephan Billy Pete Nick Pete Fred Winter Bobby Stephan Pedro Goozmes Chris Amodt W.E.Austin Nick AntonSteven Chuitt Faul James Alex +eter R.S.Merrill Charlie Aroto S. Anderson Steve Bismark Fred Nickanorka Nick McCord Gaver (?) Steupen(?) Tim Myxim (?) George Trainer Chas Steinbaugh Mrs. Trainer Jess R. Ward Edwara J. Hansen Henry Trainer George T.B.Ryan Emil Giese Mrs. T.B.Ryam Eawara Ward Peter Constantine A.B.Anderson Annie Constantine Carl Roberts Robert Standifer Felix Casper Peter P. Nulton Howara Aroiger Nicholas -orenzo Loya dilton Loris Bismark Vernon S. Ross Fred Bismark Chester Diess Nester Chuitt Ernest Bogel Nandy Alexan Andy S. Olsen Simon Cook Tom Krause Dick Mishakoff Peter James Sergi Californsky Howard Wilmoth Lloyd -cCord Jenny Carp Nester Constantine Bill Standifer Mrs. C.A.Carlson C.A. Carlson Nickefor Alexan Tedcy Petroff Tom Stephen Harry Trenton Simon P. Chickalusion Everett accora Alex Zaschney (?) Steve E. Stephak Albert Kalog Wilson Nickoli

ALASKA ROLD CONVISSION

June 9th, 1939 Anchorag

oward T, Wilmoth

Commissioner Wasilia.

Dear Sire

.

This selmowind ges receipt of a petition forwarded thro your office for improvements on the trail imading from Maney to Tyonske and repairs to the shalter cabin between Maney and Susitum station. 

This this this trail was used to some extent many years ago, maximum as the information given to this office given taximized five would lead one to believe that the trail is practically abandoned, the only persons making use of it being an occasional trapper stationed in the vicinity during the vistor months. 

others trapping and hunting, and there is no necessity of maintaining the trails, especially such as the one between Manoy and Tyonak, where transport ation during the summer months is by water, with planes available for emerfar carrying mail during the winter months, and the discontinuance of dog teams far carrying mail during the winter months, most of the winter trails which were so important in the early days are not necessary- the numerous roadhouses and shelter cabins which were constructed at various convenient places have all been abandoned on many trails, which are now used only by natives and **بر** ۱۰۰۰ ۱۰۰۰ A STATE

residents of the Wanilla district may probably more may ever the trail and have no its condition. Tours way truly Note that the petition is signed by and have meessity for During the early fall an effort will be made to investigate the for further work on this trail, and, if found necessary and justi and justified

.

2

Sup"t.

Ganes Creek, Tacotna, Alaska. May 8, 1939.

Mr. Carl Johnson, A.K.C. Sup't. Takotna, Alaska.

Dear Sir;

We the undersigned hereby petition you to help us to open up the Takotna, Yankee, Ganes Creek road. Owing to the elements of nature last fall, we were unable to haul over the road our much needed supplies. We, all of us out here are much in need of Lumber, Fuel Oil, Machinery and Repair Parts, As well as many of our much needed camp supplies.

> Thanking you in anticipation, We beg to remain Respectfully Yours

Thinles Hally A Halty checking Trink Spelate larence Zaiser Chas Gaebel

ADDRESS REPLY TO ALASKA ROAD COMMISSION

# UNITED STATES DEPARTMENT OF THE INTERIOR ALASKA ROAD COMMISSION JUNEAU, ALASKA

April 3, 1939

Mr. M. C. Edmunds Superintendent, A. R. C. Anchorage, Alaska

Dear Sif:

Receipt is acknowledged of your letter of March 28 enclosing petition from Mr. Urban for a road. This petition will be forwarded to Mr. Hesse for his records.

It is noted from the petition that threefourths of a mile of road is needed. It was my understanding that the road to be built was much shorter than this and it appears doubtful if the thousand dollars set up will be sufficient to do the work. However, an effort should be made to get them a passable road if possible within these funds.

Very truly yours,

Ike P. Taylor

Chief Engineer

CC Mr. Hesse, with petition



#### ALASKA ROAD COMMISSION

Anchorage March 28th, 1939

Mr Ike P. Taylor Chief Engineer Juneau

Dear Sirs

I am forwarding a petition brought into this office yesterday by Mr J.D.Urban, for the construction of a short read off the Anchorage Loop read to his property.

This is a copy of the petition sent in from this office on January 22nd, 1937, and the road which we have been instructed to build this seasons

Mr Urban stated that he had been in to see Mr Hesse, and that he requested him to send in the petition as soon as possible, therefore I am forwarding it to you.

Yours very truly

M.G.Edmunds Sup!t

1. A.

**MJN** 

# UNITED STATES DEPARTMENT OF THE INTERIOR ALASKA ROAD COMMISSION JUNEAU, ALASKA

March 9, 1939

Mr. M. C. Edmunds Superintendent, A. R. C. Anchorage, Alaska

Dear Sir:

Receipt is acknowledged of your letter of February 17 enclosing petition from Homer with reference to changing the foreman there.

It now appears very unlikely that the foremen will be included in Civil Service.

While I agree that it is not generally good policy to switch foremen around just because a few people complain, I think that in this instance it might be a good plan to change foremen at Homer if you have a good man that you can send down there. You could then use McCroskey around Anchorage.

Very truly yours,

Ike P. Taylor Chief Engineer

5

ALASKA ROAD CONMISSION

Anchorage February 17th, 1939

Mr Ike Pa Taylor Chief Engineer Juneen

Dear Siri

in reference to changing the forenge, altho no reason is given except that the person wording the petition did not like hime

The petition was started up by two men who came up to Falmer as celonists, and were weeded out and moved down to Homer.

1 **\*** 8 - 1

Practically all of the signars are now people who have moved inter the district during the past two seasons, most of them live on the hills

Most of the new people moving into the district are without funde, and have to work to make a living- a lot of them have applied for work on the reads and do not like it because we are not able to take care of them. I see no reason why we should employ new comers to the detriment of man who have worked for us for years, faithfully, when they need money to supplement their incomes.

the hill straight up and down, where they wanted it, on an excessive grade and no doubt blaze the foreman because it was built elsowhere.

of this petition, and that they were not in accord with it- that as long as we worked on the reads it was immaterial to them who the foreman was, has as long as it was not a local man, who would be in het water all the time.

One of the signers , Halsted, was a man who moved down to Homer late last fall, after working for the Alaska Bailroad all summer.

Personally I see no reason why we should shange our foremen to suit a bunch of disgrantled men who may hope to obtain work if a new man is sent down. I am enclosing a letter from Chas Miller in reference to this matter

Yours very truly

HaCalidananch Sunsta

#### ALASKA ROAD COMMISSION

Anchorage December 7th, 1938

Mr Charles Miller Econore

to be dome-

#### Deer Charlie:

I received a petition in the last mail signed by 64 persons, most of whom are strangers to me, asking to have another man sent to Homer ment summer in MeCroskeys place.

they want a new man.

One of the signers of the petition is a man who was never in Hener before the end of the working season this year- he certainly is not in any position to criticise.

I imagine most of the people who signed this petition did not know what they were signing, or that a lot of them are sore because they were not able to get work.

I would appreciate hearing from you as to the person or persons whe started this petition , and what they expect to gain, whether they are sere at Jack Dists and if that has something to do with it. We have spent considerable money at Homer the past few years, and have a lot to show for the money expended- this is evident to anyone who understands construction work and the conditions under which the work has

doubtful, once the road is gravelled and graded up there is very little maintenance required, and no necessity of doing much work.

Yours very truly

R.C.Rimandi Skp\*te

. Trusting that things are going along alright with you these days

Edward Muninx in a source of the N) - on a change a change we and the second sec and the have x ack Tity-L, Fiching x marte million - Enno This Lund. Glex mathiner England A alle Christingerx git - Christenie Cliffe J' Law Anna Arain Energy and the and a second All and the second Ċ Levinger frank Satrices D

Londani E ante diamand G heralin -an and the Impediate  $\mathcal{J}$ uto ande Bound awin . Rechard K. august mander NR Hugh ma CangleyNR HE C. Hand M Cari Ladine N Les anderes Amen Tradiel Buy mallell, P I de charde Q 7 Dielanderal R Fair on Poork 5 - 2) Taline in Que tell'Elrey Х Х

April 24 07 Constall Asson factory , Edward Hendon And Shan Andrew X Delton Have C: A channel and a server of Fronto Departe Chas anderion X Lay 2 Commilly X Lee Wiedone + Charl Chicking a. a. mattal > Karl Kahler X Edward anderion h Solomon, Brocky 9. L.m. more, J De fortand 1 Flag Manseth, X Contraction X Children Constant Lin die furner m

William gelliege for the w Of Wordener ...... Indenne Fletchink A. S. Sant T Greed & Rightenhelers Aner Junkensen x and the ce John Erndrold X Concert 2, Herech William Franciscial Traik Selecties. a Frank Selecties. a F. M. Wilken + Mainhardt planeit . " Burnell Ameltyler A. A. allen. Tribert Polunt G. Cutter > Tur, end X A service of the serv Harrow Florings Parlette Y

COPY

Homer, Alaska, Jan 6,1939.

Dear Mr. Edmunds:

٩

۲

Your letter dated Dec. 7 just got here on the last boat. In regard to the petition, I don't know half the men who signed same. The most of them are fellows from the hill and are more or less sore for some reason or other. As far as I know the persons who started the petition are Davies and Pollette, formerly of Palmer. They are sore because they could not get a job. Some are sore because the road was not on the hill. I dont think Jack Dietz had something to ao with it. Tom McCroskey has his faults same as the rest of us and it would not make much difference whe is foreman, there will always be a bunch to do some kicking. I hope this petition dont prejudice you against Homer as most of the people are all right. It dont take much to start any kind of a petition, as most people are like a buich of sheep, the follow a leader. We got the boat landing now on the Homer Dock, but need a road to same very badly. Anything that you could do towards same would be much appreciated. Hoping you are in the best of health,

I am, sincerely,

Chas Miller.

Betition for change of foreman for Homer, Alaska.

1

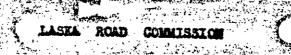
1

ł

We, the undersigned, residents of Homer, Alaska, herebu apply for change of road foreman for year 1939.

As the people of domer are very much dissatisfied with the work of Mr. McCroskey as road foreman we are sending in this petition wich the idea of getting someone elsekin his place next summer.

Harold Davis	Dave S. Jones
Lloyd Race	Karl Rosenberg
Mrs. I. Davis	Karl Nielsen
Erling Broaerson	Joyce Christian
Floyd Mauseth	Walter Christensen
George Dahlgren	A. 4. Mattox
0. S. Woodman	Mrs. Mary Price
Mrs. O. S. Woodman	Grover C. Price
Wm A. Fletcher	Edward Slavin
F.E.Nigh_enhelser	James D. Graham
Fred Harbinson	Freida Graham
John Brandvold	Stanley Nielsen
Geo. D. Earl	James Faulk
Paul W. Parlette	Mrs. James Faulk
E. L. Bunnell	J.M.Huffman
Buster Goss	H. J. Hohler
Bill Prosser	Alex Mathesem
J.F.Bergel	Velma Mathesen
D.E.Melvin	J.O.Alberson
Orvan Officer	Mrs. J.O.Alberson
F.A. dolfe	Mrs. Orvan Officer
A.L.Jones	Gust Anderson
Chris Anderson	R. L. Munroe
B.B.Smeltzer	C.E. Halsted
E.V. Kirsch	Bob C. Cutler
Mr.J.V.Tolbert	Mrs. J.V. Tolbert
Mrs. V. Parlette	M. M. Meyers
Edwin Herndon	Homer Latham
Frank Hopper	Milton Horve
Sam Gasparec	· · · · · · · ·
_	



10 . . . . . . .

. . .

Anchorage Hevenber 15th, 1938

Mr Ibs Pe Tryler Chief Engineer James

#### Dear Sire

I am forwarding a petition brought into the office by My O.F.Peterson, asking for the construction of a road up lies Greek, which would be about obtained a balf miles, long, and which would brough aff the Archangel road about mile 2.5.

Archangel Greek is a tributary of Reed Greek, which meptice into the Little Sasitum river near mile Spram the Gold Mint road. In the carliest days of the samp, Reed Greek was one of the first ereeks where prospectors found encouragement- at the present time there are tem suffice prospecting, and one small mill is operating.

Most of the operators now working are without funde, they are baily bundlampped on this account in getting supplies to their properties, as quart sizes, require mining timbers, pender, compressors eve, in addition to easy supplies, provisions and quarters , and it is patto expensive getting materials as the ground show they have be basied by pack heres and man peners

There was an old track which was used in the early days during favorable conditions by herses and vagone, but a new location would have to be mds to inhere are of new davalepuncture

while no curvey has been made of this particular ready the average cost of similar ready in the membring is approximately \$5,000.00 per mile

Tourswery truly

5

Mellelif munde

Sup†t.

#### REQUEST FOR ROAD WORK

Mr. C. M. Edmunds, Supt., Alaska Road Commission, Anchorage, Alaska.

Dear Sir:

We, the undersigned, being quartz mine operators, miners and prospectors in the Willow Greek district, are very desirous that a road be constructed about one and a half miles along upper Reed Greek, being about one mile north of the Mable mine where, at the present time at least ten different groups of claims are being developed and others would be doing considerable work if transportation could be made available, by the construction of a road.

Respectfully yours,

NAME	LOCATION
W. G. SMITH	Alaska-Willow Cr. Gold Mines
Thomas Johnson	Fish Hook Inn
Ray C. Ferrin 🦂	Patsy Association
Bonnie Marrett	Bonnie Group
T.S.McDougal	Fern Mine
W.H.I. O'Neal Sam Erickson	( Cliff Group ( Erickson & O'Neal
C. B. Rash	Cliff Fraction
Lloyd McNally Lief Jacobson	( ( М. Р. ж.
C.F.Peterson ) Martin Casing (?) ) Ole Johnson )	Snow Bird Group
N. J. Gaikema 🧹	Cornwall Group
Rupert D. Baird	Patsy Mine
C. E. Quinton	

Nov. 1, 1938.

Mr. C. M. Edmunds, Supt., Alaska Road Commission, Anchorage, Alaska.

Dear Sir:

We, the undersigned, being quartz mine operators, miners and prospectors in the Willow Creek district, are very desirous that a road be constructed about one and a half miles along upper Reed Creek, being about one mile north of the Mable mine where, at the present time at least ten different groups of claims are being developed and others would be doing considerable work if transportation could be made available, by the construction of a road.

Respectfully yours,

NAME	LOCATION
W. G. SMITH	Alaska-Willow Cr. Gold Mines
Thomas Johnson	Fish Hook Inn
Ray C. Ferrin	Patsy Association
Bonnie Marrett	Bonnie Group
T.S.McDougal	Fern Mine
W.H.I. O'Neal Sam Erickson	( Cliff Group ( Erickson & O'Neal
C. B. Rash	Cliff Fraction
Lloyd McNally Lief Jacobson	( ( M. P. M.
C.F.Peterson ) Martin Casing (?) ) Dle Johnson )	Snow Bird Group
N. J. Jaikema	Cornwall Group
Rupert D. Baird	Patsy Mine
C. E. Quinton	

ALASKA ROAD COMMISSION

# Ancherage

November 8th, 1938

Mr Hodo Anderson Garibou Jelani Shilak Lako Alasha

The ANGERTAN

Joer Sire

In reference to your petition of October 15th, concerning funds for the Rescion River-Kenni trail, I sent a message to you last might by radie station 1700 that you could spend \$200,00 on messed improvements as outlined in your latter.

With the changes in the unil service during recent years, the most for the upheep of winter trails has practically disappeared, and no provision was unde doing further work on the Kenni trail.

Our funds for this year are practically all expended, and the amount montioned was all that was available at this time-

I am semiing down a time book for you to keep track of the time of the men whe will do the work- as mentioned over the radio all men employed much be citizens, and I am enclosing forms for each employee to fill ent imreference to their status.

I am also sending down signature cards, these are to be signed in Explicate by each man, they "like show whether they have worked before for the Alasha Head Commission, and in addition a note should be shown as to wisther the man are married or single- if the forme are not filled out properly they will have to be returned, so it is important that the items are all filled into

Then the men sign their name they should sign the first some in full, an give their middle initial, such an "William Co Anderson" not "Bill Anderson" unless the forms are signed properly it will mean delay in payment.

When you are thre with the work return the papers to this office, together with a short report showing the work that has been accomplished, for mer records.

Yours year train

H.C. Romanis Sup'i+

Caribou Island, Skilak Lake, via Seward, Alaska, October 15, 1938.

STREET STREET

Mr. Edmunds, Supt. Alaska Road Commission, Fairbanks, Alaska, Dear Sir:

The recent flood has so damaged the trail from the lower end of the Kenai River Road, at Russian River to Skilak Lake, that it will be useless for travel unless some work is done on it.

The flood has also blocked the river in places so that it is dangerous to run with loads. I lost the last load in the river, and as there is now about three tens at Cooper's Landing to go down here, it must be transported with herses ever this trail.

Two bridges have been damaged, and a small part of the trail cut out. The work will consist of repairing the bridges, a little grading, and filling some of the worst mud holes. About six miles of this trail is part of the Kenai mail trail.

If we can get three or four hundred dellars to help repair this trail, it will help us considerably.

If you can do anything for us, please let me know as soon as possible by letter; or, better yet, send a message by KFQD. There are two or three boys here that will be available for work, so that the work could be started immediately if money can be raised.

Yours truly, 1 ina

We, the undersigned, residents of Skilak Lake, are very much interested in this trail:

Residents of Cooper's Landing:

#### AT.ASYA ROAD COLLISSION

Anchorage 5eptember 24th, 1938

Mr Francis M. Henry et al Palmer.

A:52345

Beer Sirs

This acknowledges receipt of a petition sent in to this office. signed by yourself and various other persons in the Matamaka valley, concorning the building of a read off the Unsilla-Estabusha read, near Que Haller's homestend, along the section line between sections 8 and 17 , thence Restorly to the dividing line between tract 9 and 10 to a road at Frank. Yerians. Carl Start Start

I will have our Kr King look into this matter, submitting a report se that I will know the amount of work involved, so that I may tall whether we will be able to de the work requested.

Yours very traly

NoColidanada Sup't

Sofe Kinge

WJ N

Mr King-

Please lask into this and lot me know what the situation is. According to our records it appears as the both the men could be served by short spurs off the farm road near Ohnsteds place, althe there may be seme reason, which does not show up on the map, why these short semmetions could not be made, on account of lakes an hills or sweepso HUE.

Some of this ground is swampy- nothing could be done about it during 1938.

The main reason why it is requested is that it is very convenient for colonists to move equipment around- if it could be done it would probably save a lot of maintenance on the roads which now have to be used to drag the equipment around - it is intended to look into this further during 1939

#### PETETION

#### TO ALASKA ROAD COLLISSION:

We, The undersigned voters of the Matanuska Valley, hereby respectfully petition the Alaska Road Commission to construct a road from the Matanuska-Wasilla road at Gus Haller's to the section line between sections 8 and 17, thence easterly along said section line to the dividing line between Tract 9 and 10, thence northerly to road at Frank Worden's, approximately 3/4 of a mile; thus making outlet for H. S. Grantham and Cecil Wells and also connect District 7 and 8.

Name Address Address. Name Hazel Klem Calmer Francis Mr. Henry Vanie Ictora La Valley mrs Francis M. Henry 1 mer Henry Jincon Palmento da aller HL Grantham, matanusles is ong ik nonden na ( Thomas a Henry anna Inn Ta Jus. Frid Larson · Ta mr. H. C. Lyne in sther Gruck Juier mr. R. E. Lyn Paine ( Trans Bruce ance no many Jul Hard Dinker Dant E.J. m Innit Jro. Harold Winkel Ma Fran k Dal my aller Sector C is church. Parmer. no martine parte mrs 14.8. yershm Mrs. -. K. - arcon Kolw. Moss Fiel Larso l. A. Ellur . Ellordia. opan 2 come C. J. Edlund Wasilla Post. The a.R. Carson Allen Deyton Rail Wricklein anna Bille Wilson aly pince

P. H. alten John G. Johnson August Swanson alaska Runal Rilghtteten Conf. This road is being laid out and bulldozed at the present time by the a. R. R. C. Perhaps the road commission would grade and gravel it.

ROAD CONTISSION

Anthonego Seytember 9th, 1938

Mr Ike P. Taylor Chief Engineer

and the state of the second second

7.

and the second second

#### Dear Sirs

يک در ان کې ه مانۍ و کې د

In reference to your letter of August 20th, from Fairbanks, regarding a proposed read leading into the J.D. Weban . homestendy leasted about 3. miles out on the Anchorage Loop rond.

While it was doubtful whether we could do much good on this road, I started a deser on it, figuring that the treater could cross some summy x ground, which was covered with a heavy growth of grace, and possibly remove some stumps on the drive grounds

Hevever, the tractor sank down a couple of times in the first two hundred yards, and it was evident that we could not accomplish anything of value, in fact we were making the present trail much worme by making large bales where the machine was stuck, sa we stopped working and roturned to terms Sec. 2

While the work that would have been done would not have amounted to men expense, before any work is done on a | location for a permutation real the rests should be surveyed so that some of the set ground sould be availed, and deels would have to be obtained from interested parties who ern the land which the road would have to traverses and the second second

No Urban, like many sthers, has no idea of suitable ground on which a denor can work to advantago- the grading that has been done w apparently, for a foot trail. 1. S. 9. 18 6 4

1.1

and the second

A letter enclosing a petition for this read was forwarded from this office on January 22md, 1937.

Lours very traly

K.C.Zduunde 500 ta-

. . . .

- 经济资本

FAIRBANKS, ALASKA August 29 1938

Mr.M.C.Edmunds, Supt.A.R.C. Anchorage,Alaska.

Dear Sir-

7-545-0- 3806\*

J.D.Urban, a brakemen on the passenger train talked to me yesterday about a short road he wants into his place about three miles out on the loop road. He said they had graded about a quarter mile and cleared another quarter. That the stumping was not very heavy and that the road would serve two or three others. If his statements are correct it appears probably one or two days with the big dozer should rough out a road he could use. If this is the case it is requested you arrange to do the work for them preably when you are thru with the dozer on the Whitney cut off and before starting on the Spenard road. If after looking it over it is evident that it is a much bigger job then year think. Wire me the actual situation.

I saw Hawley and Bill at Colerado. Told Bill about the location down Cache but didnt think to tell him about seeing Charley about getting Speck for the Park. Ghig tells me that he has also lost two motor patrol operators and didnt have anyone he could even break in on the big grader. I talked to Frank last night and he has no one available with any grader experience so I called Ghig this morning and told him to call you to see if you couldnt arrange with Charley to get Bob Speck to the Fark. It appears that is probably the most important graderwork right now and he could likely get down to Anchorage in time to do the final grading on the Spenard road.

I wired Skinner today to issue allotment forming \$1800 for 46DA which Ghig thinks will be sufficient to cover all costs. If this proves to be short charge the overrrun to Miscl Roads allotment.

Very teuly your: U) Ike P.Taylor Cheef Engineer

Wire Skinner the amount of the plane fare Ilianna to Dillingham to Anchorage for use on my travel voucher

are marshind 10.00 20 uming the Bogick Road Respersive lition VA L. Eur mas Swint at of the wind widow Roid Somession 5, cout The Twee all 14 The section in verween and some which in yes - mers and som the sam prisons with west to the Section corner the ist with where They and the main and the et over as all Sine waver of title & stores to the Rod - condis , Right with is wel chapted in a Burt strated setting 2th 1937 it while Geo. Josnier Ballard Nem. andy andersen Ma K tran 2 6 Hanisery Have water Marie RENC

ADDRESS REPLY TO ALASKA ROAD COMMISSION

> UNITED STATES DEPARTMENT OF THE INTERIOR ALASKA ROAD COMMISSION JUNEAU, ALASKA

> > January 5, 1938

Mr. Tom Caughlin Homer, Alaska

Dear Sirt

۱

H.N

Petition signed by you and a number of other residents of Homer, sent to the Alaska Road Commission at Anchorage, has been forwarded to this office for consideration.

The superintendent at Anchorage advises that there is some doubt in his mind as to the best location for a road to serve the area described. At the first opportunity in the spring when the work at Homer starts the matter will be investigated and a survey made to determine the best route after discussion with the settlers concerned.

Very truly yours,

Ike P. Taylor, Chief Engineer.

CC Edmunds: When you go down to start work at Homer next spring it is requested that you have someone go down who will be able to make a survey as requested. The matter should be fully discussed with the settlers before finally determining the location—especially if the location is elsewhere than they think it should be—an effort being made to convince them of the desirability of the route finally selected as compared with others.

IPT

Department of the Interior ALASKA ROAD COMMISSION -Anchorage, Alaska

يتقيم جذو تها بأعاش ما

June 21. 1938

. . .

1.1.1.1

1. Se 4. 1. 1

Mrs Ike P. Taylor Chief Engineer, A. R. C. Juneau, Alaska

S. 1990 Dear Sire

Reference is made to the footnote of your letter of January 5 to Mrs. Tom Caughlin of Homer in regard to a potition for a read to the Sensk at Homer to serve settlers on the high ground to the East. . . . . . . . . . المراجع المراجع

On his recent trip to Homer, Niewi discussed the matter of lecation with three of the new homesteaders most interested in the project and made a further investigation of the route proposed by them. Their idea, of course, is to have a new road constructed to the top of the bench starting at the old road about half way between Miller Rending and the present Postoffice, or in the vicinity of the Shelin contend. The main argument seems to be that it would shorten the distance to the Valley as against extending the present road already constructed to the top of the banch at the West and of the Valley-A second argument, which was contradicted by eller residents, was to the effect that snow loss deep on top of the beach during the winter-

Then MacDenald made the survey for the present road to the beach. he also investigated a route that would be more central but found it impracticable on account of deep gullies and excessive grades. This was confirmed by Miemi this spring after walking over the route as suggested by the petitioners.


It is estimated that three miles of heavy construction would be required on this new routes. It is still recommended that a read to connect with the present read to the beach would serve the purpose at less cest. The connection to the present road would be at a point about one half mile beyond the end of the present usable roade. This section is already under construction by the GCG forces at Homory(that is the half wile extension to thepresent road.)

When funds are available a survey will be made, but it is estimated that the connection on top of the bench will be shorter than any new routs that could be selected.

Very truly yours,

. C. Linned

Superintendent



ALASKA ROAD COMMISSION

Anchorage December 27th, 1937

Mr Tom Caughlin Homer.

Dear Sir:

This acknowledges receipt of your letter of December 8th, anclosing a petition asking that a survey be made to connect the settlers living in the vicinity of township 5 South, Range 13 West, from Section 35, with the existing road at Homer.

Your petition is being refer ed to cur Juneau office, who will no doubt reply to you direct.

Yours very truly - Sup to



ROAD COMMISSION

Acchorage December 27th, 1937

### Rr Wendell Thurston

#### Dear Sirt

Kamata ...

This acknowledges receipt of your letter, from Seldevia, in reference to extending the read at Houser at the East and a distance of about 300 yards in ardsr to cross a swampy area.

For your information, this office has recommended that this work be down swring the noming season, but whether funds will be provided for this purpose we do not know at this time.

I might also state that I made an investigation of the read needs at Homes' a few years a go, during this time I walked over the East end to your homestead is see you, but found that you were not living there, and that there was no sign of the usual animals I expected to see , such as cours horse, chickens and so forth

One of your neighbors was utilizing the space in front of the house for a garden, I am not positive new as to whether she was the one, but I was informed that you worked away from Homer most of the time, and did very little farming also that you had proved up on your ground and.

At that time there was only one must be the Sant of you, and drapairies between you and the roads

In reference to your statement that roads are boing built for people who just same in to the Homer district, and not to the ald sattlers.

where several people settle around a community, an attempt is made to seemest them up with the read system, so that their children can go to school and they have means of getting supplies to their hemasteads, on the assumption that they are going to be active and develop the countrys Where there are only a few persons concerned, there is not so much need of a read, especially is this true where very little activity is going on, as wer the

man East of the present terminus of the read at the time I visited there.

The greater part of the work dans last year was confined to gravelling the main read, which certainly benefitted the old settlars , as no doubt you will agree, and new that this work is done it is heped that sufficient funds will be provided to take care of the read towards the East, in addition to opening up reads for new settlaws.

> N.C.Edmands Sup!te

Seldonia alaska Que - 11-37 Mr. Edmons alaska Road Com. anchorage Wear and am writing you once more with regards to extending the cast end of the We have made our home here since 1931. Home road. There are also two others hometroders who bane lined here for three years. It don't seam fair to us who have lined in a community for so long without a road, to see roads being hilt for people who have just come in. of the road could be extended for 300 yords it mould fix up that part which is impainible to get over lefor There are other homsteads analiable that priege up. have been filled on and given up becaus of the need of a road. Then too such an extension will apen up the Me wind indell Thurston

ALASKA

ROAD CONSISSION

Anchorage December 27th, 1937

tr Tom Caughlin

Bener.

Dear Sir:

This schowledges receipt of your letter of December 8th, and osing a petition asking that a survey be made to connect the settlers living in the vicinity of township 5 South, Range 13 West, from Section 35, with the existing read at Homer-

Tour petition is being refer ed to our Juneau office, who will ne doubt reply to you direct.

Yours very truly

H.G. alidmunds Sup!t+

Homer Claska Dec 8-37 Sec. Alaika Road Com. Unchoinge Gentlemen & herewith hand In Petition for a road Survey this survey is badly needed as we now have twelve settlers on this Proposed road. From the point mentioned in Sec. 35 Such a road Can be Continued in a general northest direction all on dry from to the head of Titz Creek, thence down this ciel to an intersection with the present Trighway at its East end your very respectfully Jom Cangliling

### PETITION FOR SURVEY.

The Alaska Road Commission and the Engineering Dept. of the Territory of Alaska.

We beg leave to submit the following.

The settlers on the high land at the East Sied of the Homer Community, have constructed a roadway, seginning at a point in Section 35-Twn 5 South, Rane 13 West(?) . all on high land in a general Westerly direction to a point in Section 9 Twn 6 South, Range 14 West - Here they have constructed a side cut on an easy grade several hundred feet to the first banch.

We desire to continue this grade along the face of the bluff in the same general direction, to a point in Sec. 17, thence in a Southerly direction to the present highway at or near the intersection of said highway and the Spit road.

Such a road will enable the settlers and others who are constructly coming in to open up a vast region of fertile land, thereby adding material benefit to the whole territory.

We therefore respectfully beg to petition that a survey of the proposed road be made as soon as possible to the end that any work donated by us may be done on the permanent highway to be built later.

TOM CAUGHLIN F.C .Nightenhelser Fred Harbinson Harold Davis Frank L. Tucker Philip Diedler

Um Fletcher Um G, Sanford John Brandrold Lloyd Race G.A.Romer Karl Rosenburg

The undersigned citizens of Homer heartily endorse the above project.

Francis L. Groth Roland Lee Mrs Grover Price E.W.Kirshh Mrs Harold Davis Thos L. Shelford Harris Gordon Mrs O.R.Russel L. Moore A.A.Mattox Alfred M. Anderson Lillian Walli Carl Sholin Mrs Paul Parlette

L. Forslund Anna Forsland Ekii Lund Marie Moore Grover Price Mae Harrington H.K.Allen Geo. D. Harl Dal. Valley Milo Kallman Lydia Shelford High McCaughey Frank L. Nemer 0.R.Russel R.M.Campbell Albert Fanning Jim. Forsdahl D,Dale Pengh Nels G. Svedlund Frank A. Wolfe R.B.Gray Paul Parlette Phina Bowers Jim Waddell Chas Miller Geo. Kirkpatrick Mary Jane Harrington

#### ALASKA ROAD COMMISSION

Anchereze December 27th, 1937

Mr Ike F. Taylor Chief Sngineer Jamesa

### Dene Strt

The second second

I am forwarding a potition from residents of Hemor for a vevey of a read te connect settlers on the high bench with the present roads. N 310 252

As far as a survey is concerned, no doubt this would be advisable in case we have to build more roads on the higher benches , so that any work done by the parties interested would be of benefit to the permanent locations

While some of the settlers have done considerable work to date. most of the work dens is wasted as far as a permanent location is concerned, as grades are excessive. Sal in the state of the

The petition call for a road to join in with the present road near the Intersection with the Spit road- we looked into this proposition at the time we were considering the extension of the road to the higher bench, finding that we obtained a better location by connecting with the read thre the Malli hemestead which is about three miles to the Vestward of the junstion with the Spit roads 

The grade on the road we constructed is about a 7 per cent, while the grade on the road questructed by the settlers is many betweens fifteen and a twenty per المريد أروي المحاسي السواب المحاج والمحارب أأروان

It would appear to me that the read already constructed should be extended to the Sant to take care of settlers, instead of building a new road on an excessive grade in order to make a short out to the main roads

> - HoC - Edmands - Sup<sup>1</sup>t.

ADDRESS REPLY TO ALASKA ROAD COMMISSION

# UNITED STATES DEPARTMENT OF THE INTERIOR ALASKA ROAD COMMISSION JUNEAU, ALASKA

December 9, 1937

Mr. James L. Simpson Palmer, Alaska

Dear Sir:

Receipt is acknowledged of a petition signed by you and a number of residents in your vicinity for the construction of a road from Goose Bay to the Richardson Highway.

An additional copy of this petition was received thru the Road Commission office at Anchorage.

While a road from Palmer to some point on the Richardson Highway is included in our general plan, construction of this project will necessarily await increased appropriations. The present outlook is that it will be a number of years before such a project can be started.

Very truly yours,

Ike P. Taylor, Chief Engineer.

CC Edmunds IPT:IN

WIN

#### ALASKA ROAD COUNTISSION

÷ .

Anthorage December 21st, 1937

## Mr: Ike P. Taylor Chief Engineer Juneau

Dear Birs

. .

1 e.s.

I as forwarding a letter received in the last mail from the

Seward Chamber of Commerce, and a copy of my reply thereto, for your 

. informtion.

The Contract

second desta

-Le D

. .

A CARLE SHE

See.

1

a. A. Maria Harris

1.

S SOUTH

.

20 िन *१९७*) फार्ज्य

÷.

÷.

X.C.Bisnds Sto Sup to

CONTRACTOR ROAD

<u>Anthorace</u> December 21st, 1937

Mr AcL.Baumgartner Executive Secretary Secard Chusber of Commerces

### · Dear Sr Soungertaers

Your letter of December 15th, in reference to the proposed road between Kenni, and the road at Ansaian River, was received in the last mail.

Se fare while we have a winter trail from Kenni to Aussian River, no funds have been allotted for a survey to locate a wagen or automobile read as the funds provided for the Alaska Road Commission during the past few years provide for maintenness of our existing system only, and are not sufficent to take care of construction on any major projects

While district Superintendents make recommunitions to the main office in reference to read requirements in their districts, the determination of where funds will be spent is made by our Juneau office.

While same short surveys were made by this office some time age for road projects on which the C.G.C. farces are now working, the surveying of a road from Lenai to Russian river would have to be authorized, and funds provided for that purpose, by our Juneau office.

If the C.C.C. desire a read survey made , I would suggest that My Burdich communicate with Mr The Po Taylor, Chief Engineer, Alaska Road Commission, at Juneau in reference to projects they wish to work one

At the present time it would be impossible to make a location for a permanent road- the snow would have to be off the ground so that the engineer could determine where the location should or should not go, and this could not be done intelligently during the winter monthe.

Trusting that this gives you the information you require

Tours very truly

NoCoEdmunds Sup'te ADDRESS REPLY TO ALASKA ROAD COMMISSION

NIN

# UNITED STATES DEPARTMENT OF THE INTERIOR ALASKA ROAD COMMISSION JUNEAU, ALASKA

December 6, 1937

Mr. Thos. L. Shelford Homer, Alaska

Dear Sir:

Petition to the Governor, signed by you and several other residents of Homer, has been referred to this office for consideration.

It is not possible to advise definitely at this time the extent of the work which the Alaska Road Commission can undertake at Homer next season. This will depend entirely on the amount of money made available by appropriation in the forthcoming session of Congress.

Your request will be kept in mind in preparing our program for next season and you may be assured that your community will be given equal consideration with others.

Very truly yours,

Ike P. Taylor, Chief Engineer.

CC Governor's Office Mr. Edwunds IPT:IW



Anchorage, Alaska December 2nd, 1937

Mr Jamos L. Simpson Palmer.

Dear Sirs

This a chnowledges receipt of your letter of October 5th, forwarding a petition for the construction of a read from Geose Bay to the Richardson Highways

This petition is being referred to the Juneau office.

However, a survey will be necessary before construction work would start on this project, funds would also have to be provided, and as it would take several years to make the connection I do not think it advisable for you to figure on buying a truck for use on this project, at this time.

I do not understand why the petition call<sup>5</sup> for a road from Goose Bay, when the logical place to connect the Palmer system of roads is to connect with the Hoese Greek road .

> K.C.Edmunds Sup'te

Ansherage December 2nd, 1937

Mr Ike P. Taylor Chief Engineer Juneau

Dear Sire

mannerski rum

I am forwarding a petition received in the last mail from various residents of the Palmer district for a road from Gooss Bay to the Alchardson Highways

Just why they should want to connect the highway with Goose Bay is

M.C.Edmunds Sup'te Palmer, Alaska, October 5,1937.

Barrell Frank Don McKechnie

We, the undersigned citizens of Alaska do hereby ask the Road Commission to put a truck road through from Goose Bay to the Richardson Highway about 114 mile post so we can put our produce on the market and for such relief from the Road Commission.

- 1	
Sign here	<u>Sign here</u>
LouiszTainio	L.S.Vasanaja
E.M.Kerttula	H.C.Hoganson
Oscar Kerttula	H.C.Doughty
Wm Lentz	Ed Wineck
Elmer E. Heroux	Fred Rotz
Harold Emphanic Stephan	Oscar Eeylund
Henning Benson	Waldo Fox
Chris Anderson	Nick Weiler
Arvid Johnson	Elsa Weiler
Harry L. campbell	Beatrice Gulberg
Mrs. Harry M. Campbell	John Porter
Leonard Hereid	Clarence Quamstrom
R.L.Warner	D.W.Stebbins
Eino Wirtanen	Mrs. G.C.Broostrom
Wallen MacCullen	Harold zook
Bernard Gulberg	Mrs. Wirtanen
Mrs. Wm Lentz	Vernon Jones
Mrs. Harold Stephen	Mrs. Dan Stebbins
Mrs. james Berry	Mr. Jack Cooper
Mrs. Vera Rorrison	Mrs. Clarence Sjodin
Mrs. Sadie Quarnstrom	Mr. Martin Leppanen
Mrs. Arvid Johnson	George S. Moshier
Mrs. B.J.Lossing	Henry L. Barker
B.J.Lossing	Neal Wright.
MrS. John PORTER	Near hireno.
Vugt Eckert	
S.E.Smith	
Alice O'Neill	
D.Sullivan	
Frank Ring	
John Meehan	
Allen Sexton	
J.A.Long	
Walter Blue	
George Campbell	
C.A.Nichols	
Mrs. Grant France	
K.B.Klimpin	
Leste# Ellsworth	and the second
Kerwin M. Frank	

ADDREES REPLY TO ALASKA ROAD COMMISSION

# UNITED STATES DEPARTMENT OF THE INTERIOR ALASKA ROAD COMMISSION JUNEAU, ALASKA

April 19, 1937

Nr. Almer J. Peterson Legal and Land Department Alaska Rural Rehabilitation Corporation Palmer, Alaska

Dear Sir:

Petition for the construction of a mile of road serving homesteads in Section 32 Township 18 North Range 2 East forwarded by you to Mr. Edmunds has been referred to this office.

All the funds available for the Nasilla-Palmer-Matanuska area for this season are programmed for use in improving the main traveled roads. This is considered necessary in view of the large increase in travel over these roads and it is felt should take precedence over the construction of new roads to serve recently located homesteads. While the necessity for these new roads is recognized, it will not be possible to undertake their construction this season. As soon as the main roads are sufficiently improved consideration will be given to the construction of additional branch roads.

Very truly yours,

Ike P. Taylor, Chief Engineer.

IFT:IN CC Edmunds

tviJ №

LASKA ROAT COMPLESSION

Ancherage April 14th , 1937

Mr Ike P. Taylor Chief Engineer Juneau

#### Dear Sirt

I am forwarding a petition received from various residents of the Falmer District , thro Mr Almer Feterson, of the Corporation, for the construction of a read to the Scott and Thompson homesteads.

These homesteads are located adjacent to that portion of the Falmer-Fisheck road which we abandened several years age, when we constructed the road which at that time was called the "Sevner cut off" and which has since been included as a portion of the main read between Falmer and Fisheck.

At that time no one was living in this section, and there was messessity of keeping the read opene

Since the corporation was formed, however. the land in-all taken up, and the two farmers enumerated are unable to get to the main ready except by travelling over their neighbors land.

This I have not gone over the route suggested, it is estimated: that this mile of road , which is in heavily timbered country, would canter \$4,500.00 to construct.

While it is realised that funds are not available for new comstruction, the petition is being forwarded for your consideration as a matter of record.

Yours very truly

M.C.Edmunds Sup't.

## COPY

## Palmer, Alaska. March 22nd 1937.

Alaska Road Commission, - Anchorage, Alaska.

Don Chapman

ATTENTION MR. EDMUNDS:

We the undersigned, reidents of farms in the Matanuska Valley, Territory of Alaska, do respectfully petition for a road to be constructed as follows, to-wit:

Commencing at the SE corner of NW1 of NW1 in section 32, Township 18N, Range 2 East, S.M. thence west 1 mile, thence north 1 mile, thence west 1 mile on section line between section 30 & 31. This road will open up a territory now occupied by homesteaders; they have at the present time no outlet, and have to cross over two forty acre tracts now being occupied by Fred Rotz and Frank Ring.

It makes it impossible to fence in these 40 acre tracts, except by shutting out Mr. Scptt and Mr. Thompson, whom have homesteads in sections 30 and 31, Twp. 18N, R2E, S.M.

-	
Edw. Moss	Frank Ring
Emil Lonsh-tract	31 Fred Rotz
0. Y. Nelson	Art Thompson
David Oukka	Oscar Beylund
E. N. DeLand	Chris Anderson
Carl H. Miller	Wm. D. Bennett
J. J. Bugge	Harry Jensen
Dan Cunningham	Paul Nelson
Clair Patten	Ray Rebarchek
Horace Diglover	C. R. Monoghan
Harold Davis	Jack Borndas
W. G. Pyspel	Almer J. Peterson
Ress L. Sheeley	Jos. T. Flakse
Leo B. Jacobs	Virgil Eckert
A. B. Betts	Harold W. Moore
James Seward	Henry Laakko
Phil O'Neill	Wm. J. Bouwens
Myles Hyland	Ferber Bailey
John Porter	
J. V. Chapman	
Wm Lentz	
Wm. Taylor	
Victor John	
Jack M. Scott	
L. Z. Scott	

### COPT

Palmer, Alaska. March 22nd 1937,

Alaska Road Commission, Anchorage, Alaska.

Herr Charmen

ATTENTION MR. KIMUNDS:

We the undersigned, reidents of farms in the Matamuska Valley, Territory of Alaska, do respectfully petition for a read to be constructed as follows, to-wit:

Commencing at the SE corner of NW1 of NW1 in section 32, Township LEN, Range 2 East, S.M. thence west 1 mile, thence north 1 mile, thence west 1 mile on section line between section 30 & 51. This road will open up a territory now occupied by homesteadwrs; they have at the present time no cutlet, and have to cross over two forty acre tracts now being occupied by Fred Hotz and Frank Ring.

It makes it impossible to fence in these 40 acre tracts, except by shutting out Mr. Septt and Mr. Thompson, whom have homesteads in sections 30 and 31, Twp. 18N, R2E, S.M.

Edw. Moss Emil Lonsh-tract G. Y. Nelson David Oukka K. N. Deland Carl H. Miller J. J. Hugge Dan Cunningham Clair Patten Horace Diglover Herold Davis W. G. Pyspel Ress L. Sheeley		Frank Ring Fred Rotz Art Thompson Oscar Beylund Chris Anderson Wm. D. Bennett Harry Jensen Paul Nelson Ray Rebarchak C. R. Monoghan Jack Barndas Almar J. Peterson
Leg B. Jacobs A. H. Betts James Seward Phil O'Neill Myles Hyland John Porter J. V. Chapman Wm Lontz Wm. Taylor		Jos. T. Flakme Virgil Eckert Harold W. Moore Henry Laakko Wm. J. Bouwens Ferber Railey
Victor John Jack M. Scott L. Z. Scott	· · · · · · · · · · · · · · · · · · ·	,-• , •

Alaska Road Commission Anchorage, Alaska.

April 12, 1937.

Mr. Almer J. Paterson, Palmer, Alaska.

Dear Sir:

I wish to acknowledge receipt of your letter of April 8th with the petition for the extension of the first form road north of Palmer running west from the Palmer-Fishhook road.

This petition is being forwarded to our Juneau office for their consideration.

Yours very truly

M. C. Edminds Sapta ADDRESS REPLY TO ALASKA ROAD COMMISSION

# UNITED STATES DEPARTMENT OF THE INTERIOR ALASKA ROAD COMMISSION JUNEAU, ALASKA

April 10, 1937

Mr. R. S. Bragaw Secretary, Anchorage Chamber of Commerce Anchorage, Alaska

Dear Sir:

Petition for relocation of a part of the Anchorage-Palmer Road forwarded by you to Mr. Edmunds has been referred to this office for consideration.

You are advised that it has been plauned at some future time to construct a cut-off from the end of the so-called "Oil Well Road" to connect with the main road above Whitney. The matter of exact location of this route has not been determined.

It is planned to expend the funds available for the present season on additional surfacing and improvement of the main road and it is believed this is of primary importance and should be done in advance of any extensive relocations.

It is not possible to state at this time definitely when this relocation can be constructed but it will be considered in preparing future programs.

Very truly yours,

Ike P. Taylor, Chief Engineer.

IFT:IN CC Hr. Edmunds ASKA ROAD COMMISSION

Anchorage April 5th, 1937

Mr Ike P. Taylor Chief Engineer Juneau.

Dear Sirt

I am forwarding a letter received from the Anchorage Chamber of Commerce in reference to the extension of the Oilwell road, route 75-I, to connect up with the main Anchorage-Palmer Road.

This road was extended about 3/4 of a mile last fall, reaching the homestead of J.Lindley Green.

By extending this road due North a distance of 1-1/2 miles it would connect with the Loop road East of the railroad, at Whitney Station, and eliminate the present main road thro the Alaska Railroad yards, including two railroad crossings.

The petition, however, calls for the location of the proposed extension for a distance of about one and a half miles to the East , before running North to connect with the main road.

There are several homesteaders to the East who would benefit by the construction of a road , as stated in the petition, but if the main road were to follow to the East it would mean abandoning amile and a half of good road between whitney Station and the fransmitting station of the Signal Corps.

There is the alternative of building the 1-1/2 miles of read North from Greens homestead, to connect with the main read, and build a narrower read as a farm read which could later on be extended.

It is questionable whether the route proposed would interfere with the Signal Corps Station at Whitney- if a connection were made it would have to be at least 1/4 of a mile from the station.

As far as is known the land to the East has been burned over and should be good grading ground , similar to the Oilwell road, the it is probable we run into timber in the vicinity of Ship Greek, the same as at the lower crossing due North from Green's homestead.

According to scaling off a map the distance of the road called for in the petition would be about 3 miles.

The extension of the Oilwell road made last fall of 3/4 of a mile consisted of grading only, so it appears as the this portion is included in the 4 miles asked for.

It is estimated that it would cost \$10,000.00 to build the 1-1/2 miles of road to Whitney station, including bridging Ship Creek and surfacing, so it is believed that the amount asked for would be about half the amount required to build the rand wherev requested in the petition.

> Yours very truly M.C.Edmunds. Sup't.

Petition enclosed

## ALASKA ROAD COMMISSION

A 13

Anchorage Rprik 5th, 1937

Mr R.S.Bragaw Secretary Ancherage Chamber of Commerce.

### Dear Mr. Bragawa

This acknowledges receipt of your letter of March 24th, forwarding three copies of a petition for the extension of the Fifth Avenue Road towards the East and North to connect with the present

main road between Anchorage and Palmere

The petitions are being forwarded to the main office of the Alaska Hond Commission at Juneau, and no doubt you will hear

from them in due course.

Yours very truly

M. C. Sdunnda Sup\*t.

John for Edmades

I. LINDLEY GREEN Attorney at Law ANCHORAGE, ALASKA March 34th.1937.

Mr. William Hesse, Teritorial Engineer, Juneau Alaska. Dear Mr. Hesse:-

There has been a petition filed addressed to the Alaska Road Commission and yourself which will be referred to you by the Alaska Road Commission, there are over five hundred signers to this petation, the petation is saif explanitory and for this reason it is unnecessary for me to give a detailed discription of the pro-posed route but I will say that it will eliminate two miles of very crocked and dangerous road and eliminate two very heavy grades.

The petetion calls for the construction of about four miles of auto roadbut it will open up and make a valable a large area of the best homestead land arround Anchorage and will make avaiable large areas of medow lands near and on the foot hills of the Chugak mountains back of Anchorage that will be of great value for hay and pasture, at the point where the propose route will cross Ship Greek there is no steep hill but a gradual slope on each side of the creek rendering an easy grade from the platau to the creek on both sides.

We are ashing you to allow the Commission to use ten thousand dollars in the construction of the road, we do this for the reason that The Commission can by constructing a mile and a half of road eliminate the railroad tracks and the dangerous road refered to in the petation saving the construction of about two miles and one half of road, but the construction of that mile and ahalf of road will not open up any new country and be np benefit to the presant settlers or render the area of homestead lands and grass lands avalable, and for this reason we are petetioning you to alow the commission to use ten thousand dollars of the territioies money so that the road can be constructed as outlined in the petetion.

On account of the small appropriation made by the Government for the construction of roads in Alaska the commission does not feel that it can spare the money to construct the additional two miles and onehalf without getting assistance from the territioy and as you have the final say in these matters I do sincerely hope you cangrant this small favor. Mr. Hesse I have never asked you for any thing and would not be writion you at this time if it were not for the fact that it is a matter of vital importance to the city of Anchorage adopen up an area that is at present inaxcessable and unless it is done now it will probably be years before there will be another oportunity.

The Anchorage Chamber of commerce is behind the movement an d sponcering the petetion.

I hope I have not bored you with this long letter but I feel so deeply the necesity of this appropriation or rather allowance of the money for this work that I cannot refrain from being very insistant Respectfully tour frien,

Atomaley breen

#### 

to the Alaska Road Commission.

and WILLIAM HESSE, TERRITORIAL HIGHWAY ENGINEER Juneau, Alaska...

WE YOUR PETIONERS respectfully request that a wagon and auto road be constructed from the east terminus of the present Fifth Avenue road in Anchorage, at the intersection of Section 9-10 and 15-16 due east on the section line between Sections 10 and 15 about a quarter of a mile to the brow of the hill, thence in a north easterly direction following the brow of the hill until it reaches the section line between sections 10 and 11 to the monument marking the middle of said section line, thence east in the middle of section 11 and 12 to the center of said section 12, thence north through the middle of section 12 and 1 to the township line in the middle of the north line of section (1) there connecting with the main Palmer-Anchorage Highway on the north line of Township 15 North 5 West and the South line of Township 14 North 3 West.

The construction of this road would eliminate the present crocked and unsafe highway paralleling, and crossing, the railroad between Anchorage and the Whitney Railroad Crossing. The present steep grades would be eliminated.

This proposed road would make easily accessable a large homestead and grazing area - said area will be the most desirable lands found in the vicinity of Anchorage and if made available to homestead will greatly aid in the development of this section.

WE THEREFORE RESPECTFULLY REQUEST that the Alaska Road Commission, and the Territorial Highway Engineer, shall allot the sum of \$10,000.00 beleved necessary for the above requested two and one half miles of connecting highway:

Signed		81ened	
Otis Kjorlien,	Palmer		timeter '
Dale Applegate	1 - Carlos -	MargaretJSnodgrass .	*
Lee Klapper		L. A. Snodgrass	.∎∼ , s
Louis Burcher		Ruby Snodsmass	<b>#</b> *
Anol Walters	*	J. L. Perren	<b>*</b>
Geist Kahers		Margaret E. Snodgrass	<b>n</b> .
Wallace Shaw		W. Grew	<b>11</b>
Gordon Astrob		J. C. Grow	
Steve Moleod	· · · · · · · · · · · · · · · · · · ·	R. B. Graham	<b>#</b>
John C. Lefherz		J. E. Tuttle	
Chas. Builson	. 🗰	H.E. Winchell	11
Leo A. Koslosky	**	Bill Winchell	
Harvey Buckridge	*	L.M. Winchell	18
Henry Simnons	1	M.A. Johansen	19
Tred J. Mayo		John E. Berg	*
E. N. Allen		Mitchell Smith	

(Sheet 1)

Simed J. Swanson, Ray C. Feren George E. Temple Jack Allman Omor Wall Burt Garton Frank Ring Russell Gilbert Thos. Peterkin Thos. C. Price Wayne Priem J. P. Malinhan Angus McPherson E. L. Crawford J. N. Brown Vernon A. Johnson Nick Sculie E. A. Tarwater Paul Beran R: Lucason X. X. Sedille S. W. Ostrander T. M. Welch Geo. H. Conklin Dr. W. B. Shore H. W. Libbey W. E. Hand Herman Hancon W. L. Sherwood W. S. Hingley G. Carlson H. E. James Casey James Jean White R. J. Summy H. Lene H. J. Hoerla Bill Kolias Jim Bellos Robt. Serafim Paul Nickoll Jack Harrison Simon Olsen Hans Martinson Jr. M. J. Hear Clyde Frazee Chris Paulsen Ragming Simonaon A. B. Cuminizer Jake Erbacher Walter Brown Jr. Mrs. Leo Haskin

Signed H. M. Snyder, Phil O'Neil R. B. Horton Wm. Taylor Mrs. Grant France George E. Simons C. R. Burrill Henry Szuba Anna Peterkin Anchorace Sylvan Meier Peter Corcoran A. P. Pongratz Roy E. Bunce B. T. Fisher E. G. Barber T. E. LaRue W. N. Wells J. E. Ketohum Chris Pappademete Carl E. Martin C. E. Smith Sol Silverman W. L. Kinsell J. M. Clarke H. A. Andreson R. J. Grever E. Anndeon Wa. Vanijinkie Geo. Moon T. B. MoGreth R. Capilla Lott W. Liek Bill Baker Ira L. Losey A. N. Plomde Pat McCallem Theodore Rossis. Gust Mick Frank Collaburrato Marion R. Trout James Agostino Azel Johnson Gerald Nelson Fred Ruckart Glenn E. Tripp Devlet Kodzasaff Harry M. Trugya Edward Tarner Al Koskie H. A. Bownan Zd Bowenn W. C. Mitt

(Sheet 2)

Palmar

Anchorago

\*

.

2000
188
-

Simed	J .
G. L. Godgrey	Anchorage
Norman C. Brown	11 SHOWER 002
Ernest Miller	
W. M. Meses	
We me moduly	
Fred Citchell	
J. H. Convey	
. Up We WETHERDER	
S. L. Kraff	· · · · · · · · · · · · · · · · · · ·
Clyde R. Ellis	
L. J. Sealey	
Perry P. Thompson	<b>#</b>
M. Koss C. W. Nelson	
C. W. Nelson	
H. J. Miller	1
Tom LoRar	**
J. W. Moore	<b>H</b>
M. A. Mitchell Y. Z. Matthew	*
Y. X. Matthew	*
Mrs. D. W. Patter	601 <u>1</u> *
Z. H. Illhalth	<b>1</b>
Jack Barroth	<b>W</b> r
G. J. Abel	<b>10</b>
S. J. Hermanson	
Myrtla S. Wendler	**
Art's Tax1	1
Art's Taxi Chas. E. Smith	
Kally McCarroll	· · · · ·
Fred J. Nelson	• • • • • • • • •
Mrs., Robt.L. Wats	CO1
Gan. Weamar	₩
Geg. Wagnar R. Watson Wm. Weber	· 🖬
Waney	- Station - 🙀 👘
C. H. Phillips	🖬
Archie Lingo	• •
Kilton Boudrey	· · · · · · · · · · · · · · · · · · ·
L. A. Stephenson	
H. O. Albritton	<b>*</b>
Tanta Naturn	· · · · · · · · · · · · · · · · · · ·
Louis Nelson H. L. Hadden	
ALA AND DESCRIPTION	•
A. Charon Baldwin D. H. Morrison	
T A Thursday	
J. A. Hunter	· · · · · · · · · · · · · · · · · · ·
R. H. Nichols	· · · · · · · · · · · · · · · · · · ·
A. G. Thompson Niels P. Banson	
	<b>17</b>
James Climio	FT.'
J. E. Miller	<b></b>
Ann M. Graham	
W. J. Fritschen	19 g 🖓 🗰 🖬
R.S. Bragaw, Sec	h Laughlin"
R.S. Bragaw. Sec	Y Chamber
of Commerce	t
	the start of the s

÷., . e . i

en ittailei

	· · · ·
Signed	-
Theren Luke	Anonora
Le D. Roach	
Florence L. Kolb	1 <b>4</b> 17.
Barbara Edgar	e Marine 🗰 🖓
Chris Terry	
G. F. Manford	1 i 🗱 🖞
Frank Carouist	1 - H - 1 🗰 P - 2 - 3
Frank Carquist H. W. Barnhill	<b>₩</b> ~1 <sup>0</sup>
Cony Crawlin	
G. Sinigt	1 <b>1</b>
Gene Sherman	1997 - 🗰 👘 🖓
D. M. Weston	in the state of t
Wm. B. Condon	
Edwin J. Martinson G. H. Ruttan	14. <b>1</b>
Ge As AUTGEN	
Gordon K. MacKenz	ie Sr."
F. M. Matthew	S
Mildred Skinner	
Roland E. George	- 4: 4: <b>₩</b> 4.9;
Harry Branett	
Harry Branett Dr. A. B. Jones	
Henry E. Swanson	
Eugene C. Smith	<b>**</b> 5,
Roy W. Locler	° • : <b>∰</b> ensy
C. A. Stanford	
S. C. Raynor	- <b>*</b>
W. C. Derrenger	1997 <b>- 1</b> 997 -
Al. Otto	1
Robt. L. Watson	
H. G. DeWitt	
W. H. Richardson	
J. D. Whitney	1 <b></b>
J. S. Johnson	<b>#</b>
Thomas B. Megker	ta de la companya de La companya de la comp
Mrs. F. L. Wallac	
The second literates	GT 2.07 ∰41
Loomard Hopking	
Warren R. Fenn	· · · · · · · · · · · · · · · · · · ·
Marie Samaisen	· · · · · · · · · · · · · · · · · · ·
Charles L. Swanso	
R. W. Pringle	<b>**</b> **
G. D. Kennedy	· · · · · · · · · · · · · · · · · · ·
J. L. Simonton	
T. A. MoGlure	· •
J. J. Bugge	<b>11</b>
	<b>.</b>
Elsie Bogn	<b>1</b>
John Begoy	<b>₩</b> ~
Rome E. Soott	<b>10</b> - 1
John Bagoy Roma E. Soott Geo. J. Reynolds	
Winfied Erwin(Pres	8.C*
of Commerce.	-
······································	

47

(3)

'N'

.....

14.

1.9-12

 $\{ y_i \}_{i \in I}$ 

· ...

.

. .

	Signed		Slened	
,	Geo, Vaara	Anchorage	H. M. Hamill Anchorage	
	William Patterson	50	Mrs. Buie Goodell * Mars	
	Buie Geodell	<b>1</b>		
• •			R. M. Courtney	
	R. W. Courtney		Karl A. Drager	- 3.5 - 1
· · ·	Mrs. H. J. Grover		N. R. Noggle	
ر مود. م	W. M. Cuddy	<b>*</b>	Roy L. Dickson	
	Dr. C. A. Pollard		Louis Hissen	
	N. N. Ekrivon	🗰 🖉 👘 🖓 👘	D. O. Kennedy	· · · · ·
	John Kennedy	🗰 👘 👘 👘	Re A. Rasmissen	
	J. Munforit	<b>*</b>		
			J. A. Lawton	· " ) ·
	Jos. B. Diemond		Grant Reed	
	William Stols	19	Harry K. Wolfe	19 - P
	Lilian Stolt	1	D. F. Polk	- <b>1</b>
	Jack Markson	<b>H</b>	T. O. Edwards	
	I. C. MoFarland	11	Margaret MoFarland	
	Mabel Veara	<b>#</b>	W. D. Wandling	
	H. D. Chinman		Marie Wandling	
	Anna Cannon			: <u></u>
			Jack Natorworth	
	Harold D. Paddock		Bdw. T. Monally	201
	Elmer Eriksson	•	A. S. Erickson	Ser.
۰.	H. S. Sogn		Lillian & J.T.Bergerson"	
	Arnold Martin	17	He Le Segers	. Nikasan
	Ed McElligott	1	Win C. Cunningham	
	Geo. M. Campbell	🗰	L. E. Hanstein	(8.2.9)
·	H. M. Cullen	17	He Andrews	بالمرجع والمرجع
		1 <b>H</b>		
	B. Ogiline	· · · · ·	J. H. Romig	ં જે જ
	Wm. Maitland		Geo. E. Anderson	्रियो स्टियो स्टिब्स् (स्ट्रिय)
	Frank Casper	₩ * 	A. L. Mir	
· · ·	Bert Meeda	• • • • • • • • • • • • • • • • • • •	C. R. Richmond	1. 2. 20
1. C	Geo. Nenl	Ħ	Saw. Millow Constant	
	R. W. Kunkle	1	John Lofdahl	
	Elmer Sinco	1 <b>1</b>	J. P. Schalk	
· ·	Bennie MoCart		Howard C. Scott	
•	0. 8. G111			
	Maurice L. Sharp		Alex Lisks	#P=
		s. 📕	Frank Bayer	
	Tony Martinovich	· · · ·	J. B. Wadman	* • <sub>•</sub>
1.5	M. O. Wagar		John J. Mayer	
	Evelyn Buttan		Maria Brayford	
	Mrs. J. J. Mayor	🗰	krs. A. Reekie	
	Mrs. J. Reekie	🗯 👘 👘	Mrs. L. LeCoung	
	N. L. Shelley	🗰 👘 👘	Charlotte Simmerman	•
	Arel Nelson			÷.
	A. C. Passala at		Frank C. Barry	
	C. C. Tousley	<b>*</b>	Walter C. Mattison	
	Everatt Phillips		Chas. Harper	-
	J. F. Plein	tin a state and the state of th	A. E. Jacobson "	
	T. O. Shield		Erick Wick	
	Gus Gelles		Charles Gilbert *	
	H. Chesterman	<b>R</b>	Norman G. Lange	•
	W. A. Baylor	· •	George E. Masek *	
	A. H. Nelson			
			Chris Mosegard	
	H. C. Godfrey Stanley P. Rys		L. L. Harvey John Stahl	•

يو مرادر مرادر

1

Ŷ

 $(\cdot,\cdot,\cdot)$ 

.

÷ .

4

2

· . . .

Signad A. G. Taylor Anoborase Pete Terreni **#**2. . . . George Buoir A. J. Marino Paul L. Mathews George Lee R. J. Hangdahl P. J. Keeley Mrs. F.H. Schodde R. D. Parrott Ed Mahle Jos. Rout Bartley Howard James Boll Walter S. Jones H. Kosloskey Mrs. Grace Watson W. H. Osborne W. S. Van Voorhes "Al' Bengden Wate Hants son K. M. Lesk John Draios Vance Hitt A. O. Johnson Rob\*t. Hall Misk Kauss L. H. Koint Rob's. S. Stangly 0, Tamdheim J. K. Lohnes D. C. Mathewaon Bay Wolfe Dick Rutledge J. L. AND I.S. Simonson Trances R. Simonson Albert Tasacoon Wma Z. Smith Albert Corey Win. Ervin Jr. Ralph Michols Walter Swanson Robert Dyer L. J. South L. M. Peters Mrs. T. MoHahill Luther Holt Carl Borg M. J. Lavold Y. B. Cumilingham

James Seini A. H. Camber Jim Ivann C. G. Peterson L. J. Gangnon T. P. Konskan A. Miemi Sam Kinsler Joe Flowers Hite Kosoff C. Lune Gene Fouchin I. Kosloskey Frank Morrison Thos. K. Orr Chas. A. Watson Ray Mathewson Endi Phoil Victor Gill Rob't. H. Ronig W. O. MILTY K. M. Allenbeugh C. H. Nard E. A. Shupp W. Wagner Hanry Riss George Bulch Fred C. Judd Ed Polank J. J. MuCarty Nick Sceport Sidney Black Joe Waitek E. G. Radgin G. E. Dasz Ole Hidthum Harry Riley V. V. Gill Virgil E. Mullon Stuart A. Smith Noti Wright Mary Diamond Ben Myhre J. Parsons S. O. Day Rose Walsh N. R. Balabanoff Minnie Patterson W. J. Boudreau Q. Benninger

Anchorage

¥...

**\*** 

-6

ADDRESS REPLY TO ALASKA ROAD COMMISSION

# UNITED STATES DEPARTMENT OF THE INTERIOR ALASKA ROAD COMMISSION JUNEAU, ALASKA

March 18, 1937

Mr. B. H. Mayfield et al. Talkestna, Alaska

Dear Sir:

A petition signed by you and numerous other residents of Talkeetna District for the improvement of the route from Peters Creek to Cache Creek has been forwarded from our Anchorage Office.

The need for the improvement of this route is recognized but, in view of the limited funds available for road work all over Alaska this season, it will be impossible to undertake the improvement of this route to tractor road at this time. The funds allotted to the Talkeetna section this season will be largely used in renewing bridges on the route from Talkeetna to Peters Creek. It is obvious that this portion of the route must be kept in serviceable condition, for it would be useless to neglect this section and use the available funds in improving the route between Peters Creek and Cache Creek.

Very truly yours,

Ike P. Taylor, Chief Engineer.

**CC Edmunds**, Anchorage



ADDRESS REPLY TO ALASKA ROAD COMMISSION

# UNITED STATES DEPARTMENT OF THE INTERIOR ALASKA ROAD COMMISSION JUNEAU, ALASKA

March 18, 1937

Mr. Francis L. Groth, Secretary Civic League, Homer, Alaska

Dear Sir:

A petition for the construction of a landing field, signed by the residents of Homer and forwarded by you to the Alaska Road Commission at Anchorage, has been referred to this office.

The Alaska Road Commission at the present time has no funds for airplane landing field construction. Your petition is being referred to the Territorial Board of Road Commissioners for their consideration.

Very truly yours,

Ike P. Taylor, Chief Engineer.

CC Hesse

CC Edmunds

NLW

Mr. Hesse Petition and letter from Edmunds are enclosed herewith. These may be kept in your files.

IPT

Department of the Interior Alaska Road Commission Anchorage, Alaska.

March 10, 1937.

Mr. Ike P. Taylor, Chief Engineer, A.R.C., Juneau, Alaska.

Dear Sir:

Referring to my letter of February 18th to which was attached a petition for the construction of a road from Peters Creek to Cache Creek, known as the sled road portion of Route 51, I have just received supplementary petitions on the same subject and which I attach hereto.

Altho many of these signatures are from people in and mear Talkestna, there are many names in the lists of Wasilla and Anchorage residents.

Yours very truly

supt.

a. U. Falmbrid S

### COPY OF PETITION \* \* \* \* \* \* \* \* \* \* \* \* \* \*

We, the undersigned, respectfully request that the Alaska Road Commission construct a road from Peters Creek up Black Creek to Cache Creek, a distance of approximately twenty miles. From the Cache Creek Mining Section there has already been taken in excess of Two Million Dollars (\$2.000,000.00) in gold, and the country has scarcely been scratched. Without question it is a mining district of a nature in which mining will continue indefinitely.

At the present time there is a pack trail along this route but the same cannot be used for trucks. This trail was constructed years ago and the bridges over the creeks along the same have now broken down so that passage is very difficult. There are nine (9) hydraulic outfits working along this trail besides a number of small outfits.

The construction of this proposed road will not only materially aid the work that is now being done, but will increase the prespecting in this region. We believe that the activities along this proposed road clearly warrant its construction and that the same should be constructed during the summer of 1937.

May we have your cooperation in this matter?

Signatures follow:

	LIS	T OF	NAMES ON	SUPPL	EMENTARY	PETITION	ſS
	I. I. Adams	Talkee	tna	· ••••••••••••••••••••••••••••••••••••	Martin C	anjaun anjaun	
a kana ar	B Bjoonsgaaed	1			W. R. Cl		
the second C	J.H. Wood	. 11:	en e		Miles Pa		
	S. O. Peterson	<b>H</b> .			A. L. LO		200 - 10 State
	Bert Fagerness	#			Edwin Jo		Construction of the
	P. J. Collins	. 17		- · ·	T. J. W1		1
1	Edw. J. Stronks	#			Gene Bak		
i i i E	I. W. Nagley	<b>₩</b> ~	· ·		Earle N.		
	. M. Reeve	11				Lathrop	ار برنی محکوم کر مشاهر در مراجع
I. I.	R. L. Seizz	**			George C		
	red R. Smith	#		· · ·		ornaciari	
	Vesley G. Harrim	a <u>n</u> "	44			R. Smith	
	M. Bunnett	17			Sydney T		ي يوني بين المركزي المركز الموسطين المركزين. مركز المركز ا
	Teff Nation	17			Louie La		
	Lillian VanWinkle			<b>.</b> .	John Sty		Sec. A.
	lex Bedar	17		,	J. H. Bh		
	lack Fry	• • • <b>11</b>			Phil She	ward	
	loe Gliska	<b>* 17</b>		•	E. W. Pr	ingle	
	at Hambey	<b>98</b> 4			Sven Bod	in 👘	
	frs. Bert Olson	<b>**</b> ****	· · · · · · · · · · · · · · · · · · ·	•	Neól A.	Browne Jr.	
	Sert Olson	<b>10</b> .	•			Weatherel:	L
	oseph Kummenacto		itna .	<i>.</i> • .	Nellie M	artin	
	H. Larsson		cetna		Jack Dev	ault	
	m. Gaedeken	<b>1</b>			H. O. Ro		
	larry Kennedy				George P		A
	rank Mouimkes	11-1-1 1-1			A.E. An		
G C	eorge D. Poggas	5 <b>1</b> 7.	4 (X - )		Jacob Je		
	. L. Mayrield	π <sup></sup>		• •		yfield-Ta	Lkeetna 🛒
	. R. Weatherall	π 			Helena J		17
	Ho. M. Blair	т. 			F. W. Je		
	awrence E. Smith	1 "			Ernest B		
U 10	os. Chopek . Meise				Annie Da		
	ohan Zulick	1		*	Carl Pet	,	
	Ohan Cuculch		2		Harry Jo		
	eorge P.Perkins				H. Nauma		
	E. Nagley	<b>#</b> **		-	Floyd E.		
	eo Kohler	then a		•	Mike A. Sam E. W		<b>H</b>
	L. A. Peters	<b>11</b> *		í.			
	red Negus		an san an a	19 - 19 - 19 - 19 - 19 - 19 - 19 - 19 -	Al. A. W	A. Trepte	ى بەر 1994-يەر 1995-يەر 19
	tto Glatz	· •		. ,		Devault	
	. G. Beaver	<b>19</b>		· .	Frank E.		÷.
	lic Nicoli	- S <b>H</b>				H. Mayfiel	ia # 5
	alvar Eriskson	<b>17</b>			B. E. Mo		11 Sec. 22
	. Hammerschmidt	<b>**</b> *			G. W. La		
	. C. Bragg	· •	. *		Alex Lis		Anchorage
	alter Minano	•			Wn. W. M		XXX
	lenry Meise					Anderson	11
	oseph Anderson	· · ·			Calvin R		<b>11</b>
	llen Carlson	• • • • •			Frank Ca		
			الم	, <b>-</b> .	Trank Od	r'rdnrac	<b>ग</b> र
			the word a sume to a sugar as	an hair an training	ر. تر خاصا محمد مشار د ماند	A State Law St.	and a strategy in the second second

-

د

.

,

:

. 

.

Helen Shop Jake G. Erbacher 5 J. Kenneth Lohnes Mrs. C, M. Reeve 5 D. N. Hoytman Mrs. J. M. McDonald J. B. Gottstein W. A. Taylor W. A. Baldwin Robert B. Atwood N. F. Nelson Aleska Mother Lode Mines Co.-by Geo. Anderson Huie Goodell Harry Riley N. R. Balabanoff 01e Dahl Daisy Killaran L. A. Haley Arnold Martens Damon Palk Carl E. Martin D. E. Hewitt Roy J. Frolen A. K. Huffman R. A. Francis Harvey Rait G. F. Mumford Kenneth Brittell J. B. Wadman Fred Gitchell Myrtle Gitchell 0. S. Gill

### Department of the Interior Alaska Road Commission Anchorage, Alaska

March 10, 1937.

Alaska Road Commission, Juneau, Alaska.

Dear Sirs:

Attached hereto is a petition for a new Aviation Field for Homer, Alaska as transmitted by Mr. Francis L. Groth, secretary of the Homer Civic League, and 66 other signers.

The heavy rains last fall washed away what field they had at Homer and altho winter landing with skiis is usually good, there is no place to land with wheels in the summer time and landing on pontoons is possible only at certain times and then is always hazardous.

Romer is developing into a good farming settlement and growing rapidly in population and I recommend that an investigation be made toward a more feasible site for a field rather than improve the old one, also that an appropriation be set up for the construction of a new field.

Yours very truly

supt.

C. Edmunds

To Mr. MC.Edmunds, Alaska Road Commission.

Whereas the community of Homer is so isolated both for mail service and passenger service as well as all other modes of transportation, We the people of Homer do petition the Alaska Road Commission to construct an airplane landing field at Homer.

At present the people of Seldovia come to Homer for airplane service in the winter time, but present facilities make landing and taking off extremely hazardous for airplanes. During the past season there have been at least five

emergency calls for planes for urgent hospitalization. (signed) Francis L. Groth

Sec. Civic League

SIGNATURES

	S
Alex Mathesen	
(HIV WADDOLL	
Peter Nielsen Chas. Miller	
Chas. Miller	
W. J. Frazier	
Laura Frazier Karl Nielsen	
Karl Nielsen	
Mrs. M. Nielsen	
Stanley Nielsen	
Lloyd Forslund	
Anna Forslund	
Ford Bechtel	
Gelma Bechtel	
Adella M. Kirkpat	ric
George K. Kirkoat	ric.
W. G. Sanford	
Jack Deitz	: '
Donald Ingalls	
Haleen Ingalls	
Vilma Mathesen	

Freida Graham James Graham Bill Fletcher T. Coughlin Albert Fanning May Fanning E. S. Nordbøy Fern Nordby Mary Price Grover Price Joyce Christensen Walter Christensen Pezrl Christensen k Ann M. Sholin k C. A. Sholin Chas. Erickson Milo Kallman Greg Naslund Glen R. Bower Thos. L. Shelford Nels O. Svedlund Lillian M. Wallis Henry Strand Bert Hansen J. R. Johnson

Mrs. J. R. Johnson Mrs. Mabel Shotter Era J. Walli Ed Anderson E. Sandvik 0. G. Haarstad Orval D. Hite R. C. Cutler H. K. Allen R. B. Malone F. A. Wolfe E. V. Kirsch N. Neal Geo. D. Earl O. R. Russell Mrs. O.R. Russell R. D. Knamich Arleen Kranich Thelma Gordon Bernice Groth

Department of the Interior Alaska Road Commission Anchorage, Alaska,

March 9, 1937.

Mr. Francis L. Groth, Sec. Civic League, Homer, Alaska.

Dear Sir:

I wish to acknowledge receipt of a petition for a new airplane landing field at Homer which has just reached this office from you and it is being forwarded to the Juneau office with my recommendations. As you probably know, practically all the money spent on Aviation Fields in Alaska, is appropriated by the Territory so this petition will ultimately go to the Territorial Board for approval and funds. As soon as we are advised as to the outcome of this, you will be notified.

Yours very truly

supt.

M. C. Edmunds

# ALASKA ROAD. COMMISSION.

Ancherage March 5th, 1937

### Mr. J.D. Urban Anchorage

Dear SITE

Sonstruction of a road off the Anchorage Loop road , near mile three , dated January 13th, 1937 , to your and other homesteads in Sections 29 , 38, and

by this office.

informations. The following reply has been received, and is quoted for your

signed.

Reference is made to your letter of January 22nd enclosing a petitien from certain homesteaders near Anchorage. Due to the limited funds available it is not probable that this work can be invluded in our program.

Commissioners for its considerations"

Yours very truly

Ike P. Taylor Chief Engineers

It appears as the funds for roads for this summer inxgoing to be very small- after the large appropriations we have had for the past two years it will be very noticable in this district.

I am sorry we will not be able to do anything for you this summers

Yours very truly

M.C. Edmunds

Sup!t.

IL IN

# UNITED STATES DEPARTMENT OF THE INTERIOR ALASKA ROAD COMMISSION JUNEAU, ALASKA

February 6, 1937

Mr. M. C. Edmunds Superintendent, A. R. C. Anchorage, Alaska

Dear Sir:

Reference is made to your letter of January 22 enclosing a petition from certain homesteaders near Anchorage. Due to the limited funds available it is not probable that this work can be included in our program.

The petition is being referred to the Territorial Board of Road Commissioners for its consideration.

Very truly yours,

Ike P. Taylor

Chief Engineer.

# UNITED STATES DEPARTMENT OF THE INTERIOR ALASKA ROAD COMMISSION JUNEAU, ALASKA

### February 24, 1937

. •

Mr. R. S. Bragaw Secretary, Anchorage Chamber of Commerce Anchorage, Alaska

Dear Sir:

Peccipt is acknowledged of petition indorsed by your Chamber for the improvement of the Peters Creek-Cache Creek Trail to road standard.

It now appears that Federal funds to be available for the coming sesson's work will be sufficient only for maintenance and some minor improvements to the existing roads. For this reason it will not be possible to undertake the construction of a road to Cache Creek. It is planned to make some improvements, however, on this route to that it will be usable as a tractor road. The funds available for this particular section will largely be used in replacing bridges on the section of the road from Talkeetne to Peters Creek. It is of course necessary to maintain this portion of the road so that any traffic destined for points either up Cache Creek or Peters Creek can be assured of getting over the routs.

Very truly yours,

Ike P. Taylor, Chief Engineer.

IFT: IN CC Edwards

N1H

WJN

# UNITED STATES DEPARTMENT OF THE INTERIOR ALASKA ROAD COMMISSION JUNEAU, ALASKA

May 26, 1936

···~

Mr. M. C. Edmunds Superintendent, A. R. C. Anchorage, Alaska

Dear Sir:

Receipt of your letter regarding the extension of the road around Lake Spenard is acknowledged. Under our present program we are unable to undertake any new work.

However, copy of your letter together with petition is being sent to Mr. Hesse who may be interested. It is suggested that should he visit Anchorage you apprise him of the petition. He may be willing to allot a small amount. Mr. Hesse left by airplane for Fairbanks and Nome today.

Very truly yours,

Hawley Steyling,

Assistant Chief Engineer.

CC Mr. Hesse with copy of Edmunds' letter & petition

### ALASKA ROAD COMMISSION

# Mr Ibs P. Taylor

### Chief Engineer

The Annual Contents

Dear Sirs

I am forwarding a letter and petition received in the last mull from the Anchorage Chamber of Commerce relative to the read leading from the Peters Greek readhouse to Cache Greek.

Anchernge February 18th: 1937

As you are aware, the route followed from the end of the ungos road at Peters Greek, to Cache Greek, during the summer, follows up Black Greek, crossing the black Greek summit, and drops down into Gache Greek at Windy Greek.

This route was built as a pack trail in the first place, and numerous wooden culverts and bridges were built to take onre of drainage. These wooden structures are now, generally speaking, unsafe, and, sinds tractors have been freightingover the route , are continually breaking down-

During the past few years a minimum amount of work has been done upon this route so that traffic may keep moving , both to the upper part of Cache Greek, where a number of small outfits are mining, and to lower Cache Greek, where the Morgan interests have had a crew of about 15 mms working during the past two years.

Tours very truly

Y.C.Zamada

Sap'te

# UNITED STATES DEPARTMENT OF THE INTERIOR ALASKA ROAD COMMISSION JUNEAU, ALASKA

January 28, 1937

Mr. Herman Reft Karluk, Alaska

Dear Sir:

Receipt is acknowledged of your letter of December 21 with regard to a bridge across the Karluk River.

A potition was sent to this office in November 1934 signed by a number of residents of Karluk and vicinity requesting this bridge. The matter has been delayed pending a report from our district superintendent at Anchorage, who was requested to visit Karluk and investigate the conditions. We now have a report from Mr. Edmunds giving us the information required. While the amount of funds to be available for next season is not yet definitely known, it is believed that favorable consideration can be given to this project in preparing a program for next season's work. The matter is being referred to the Territorial Board of Road Commissioners for its consideration.

It is noted that you refer to a section of two miles across the spit but nothing is said as to what is required on this section. For your information, the Alaska Road Commission has never had a project at Karluk and for that reason I am at a loss to understand your statement that this section of trail across the spit is supposed to be kept up by us.

Very truly yours,

Ike P Taylor, Chief Engineer.

IPT:IN CC Mr. Hesse Edmunds

15

1:11

14

# UNITED STATES DEPARTMENT OF THE INTERIOR ALASKA ROAD COMMISSION JUNEAU, ALASKA

January 5, 1937

Mr. M. C. Edmunds Superintendent, A. R. C. Anchorage, Alaska

Dear Sir:

I am enclosing a copy of a letter from Foss together with my reply.

In writing Foss last summer I did not think it policy to tell him that Severson was the one from whom we had gotten the information regarding the trail.

The petition he sent in was signed by some 22 so-called "residents of Iliamna Village and Pedro Bay."

It is requested that you have whoever goes to Iliamna next summer look into this matter and if it is found the trail would be used and even \$500 would do the work we will make an allotment.

Very truly yours,

Chief Engineer

Enc. 2



Pedro Bay, Alaska November 12, 1936

i

Mr. Ike P. Taylor Chief Engineer Juneau, Alaska

Dear Sir:

I am enclosing a petition signed by the resident who live on this end of the lake or east end of lake.

I dont recall anyone making any inquiry about the proposed winter trail, and there is no need for a winter trail at Iliamna Bay as stated in your letter of August 19, 1936.

Now we dont ask for much and it will do good as stated I know you have been mininformed in this, and hope you will reconsider.

Yours truly

(s) Samuel B. Foss

# UNITED STATES DEPARTMENT OF THE INTERIOR ALASKA ROAD COMMISSION JUNEAU, ALASKA

January 5, 1937

Mr. Samuel B. Foss Fedro Bay via Ilianna Alaska

Dear Sir:

Receipt is acknowledged of your letter of November 12 enclosing a petition signed by yourself and others for a trail from Ilianna Village to Knutsen Bay, as requested by you last summer.

My letter of August 19, 1936 was in error in mentioning Ilianna Eay as Ilianna Lake was intended. I know the general location of the trails you request. I still can not see how even \$300, as mentioned in your last request, can accomplish the work desired as your petition indicates at least 20 miles of the trail would be thru timber.

Since no funds are available at this time, your request will be given consideration in preparing next season's program and an investigation will be made on the ground at the first opportunity.

Very truly yours,

Ike P. Taylor, Chief Engineer. いたのである

IPT:IW CC Edmunds Anchorage, Alaska, January 14, 1937.

Mr. M. C. Edmunds, Supt. A. R. C., Anchorsge, Alaska.

Dear Sir:

We, the undersigned, apply for an auto road to be built to our homesteads, a distance of about three quarters of a mile on Sections 31, 32 and 29. We can not improve our land as it is now for the lack of a road. This road will benefit five homes and cross the land of all five applicants.

Map will show exact location of said road. We would like to have this road built this spring as we intend to do extensive improvements on our land this year.

Yours truly,

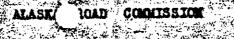
J. D. Urban		
Geo. Rosenbohm		
0. Korhonen		
Jas Dunn		
Werner Ohls		

;

.

JOP

Y



Anchorage Japuary 22nd, 1937

### the The P. Taylor Chief Engineer

Juneau

### Dear Sirt

I am ferwarding a petition signed by five interested parties for the senstruction of a road leading from mile 3. on the Anchorage-Leop read, in a North Easterly direction , to the homesteads of J.D.Urban and Gee.Resembaha.

While the petition is builded by 0. Karhenen and Werner Ohls , the read in question would be of no particular benefit to either of these men , but would benefit two other homesteaders in this visinity, whose mames do not appear on the

petition. Se far as I am able to determine, none of the signers have done much farming to date, but all have substantial buildings on their property, and have taken up homestende, and will no doubt have to farm in order to prove up on their land.

At the present time it is hard to get into these properties, the locality is heavily timbered, and a marrow road has been slashed so that a wagon can get three. It is estimated that it would cost \$3,500.00 to build a 24 ft read as requested, including clearing, grubbing grading, culverts and some gravelling in most places. The land adjacent to the proposed road is being taken up by settlers and it is believed that this is a meritorius project. Two of the signers are married, and the Urbans have several children of school ages( At present they live in town during the school terms.

Tears very traly

H-Califmonds.

# ALASKA BOAD CONDISSION

Ancherage Nevember 24th, 1936

# Mr Hawley Sterling Ass't Chief Engineer

Deer Sirs

I am enclosing a petition signed by 37 residents of the Honse district, in reference to gravelling the roads in that locality , and, astanishingly, approxiating the work done in that district during

### the past seasons

Tours very truly

M-Goldmands Sap'te

The first signer of the petition, Mr Francis L. Groth , represents the Jours Lee have in their extension project at Henere

and the second state and the second with the second with the second second second second second second second s

# 0 P T.

# Mr H.C.Edminds

Alaska Read Commission North State . Oak was

# Hr: Edmands:

Whereas, the reads of Hemor are in such had condition during the and the second of the second Hainy season, Wey the people of Homer de ask and petition the Alaska Read Commission to gravel the read now constructed , during the coming seases, the loss a manufacture the . . . 4 Same and State

# the summer of 1937.

We wish to thank the Gesskationgood work done on our reads during - S. S. the past seases and hope that it will centinue under the same or similar 

. . .

MRS CARL SHOLLE

#### يدرو مس . . . . . . administration.

The fellewing signatures represent the people of Hemer in this ويتعمدونه والمتع applie the pay of the same washi s

## MRS BERNICE E. GROTH FWARCIS L GROTH CREVER C. FRICE

The Martine State C-A-SHOLIN FRAME S. NEWER G.M. HUFTHAN ED SLAVIN BERT HANSEN المر. تركي المجرَّب الموني. متوار T.R. HATTER Sr St CLIDFORD SATHER Second of the second GEO KIRKPATRICK FRED . SVIDLUND WALTER CHRISTENSE · · · · · · · · · · JOYCE CHRISTINSE ويتجاره والمجتوعات والمترد والمجرد وأنتج and the state of the state TLETCHER CHAS MILLIER. T.EZ. WATHESEN and the second VILNA NATHESEN and the second second LAURA TRAZIER Y.J. THAZIER ANNA FORSLUSID And Mary and State DOHALD ZEGALLS. . TOSSLUND والمجترعة المراجع ويتجاجع والمحا Sector Sector ZELHA BECHTEL TOR LUNU وأستريده وأسترك فأتج المجاهبين والمتعين WART PRICE FORD RECHTEL Wind the start way she with the TISTE LIND PETER NEILSEE HETLSEN

Service the August and STANLEY MEISLEN JACK DIETZ GLADYS DIETZ And a serie of the series WHE G. SANFORD 52 C. F.

eived Nevember 20th, 1936

# UNITED STATES DEPARTMENT OF THE INTERIOR ALASKA ROAD COMMISSION

JUNEAU, ALASKA

December 17, 1936

Mr. J. J. Doyle 1227 Bank of America Building Seventh and Spring Streets Los Angeles, Calif.

Dear Sir:

Receipt is acknowledged of your letter of November 24 in regard to the road from the Gold Bullion to the Marion-Twin Gold Mine property. It is realized that this piece of road requires improvement. In fact, very little money has been spent on it and it is really nothing more than a track.

We have no information as yet regarding the amount of our appropriation for next year. Whether or not any work can be done on this project will depend entirely on the sufficiency of funds available.

The project will be kept in mind in preparing our next year's program and if at all possible an effort will be made to provide some improvement to this route.

Very truly yours,

Ike P. Taylor, Chief Engineer. トン

LPT:IW CC Edmunds



# UNITED STATES DEPARTMENT OF THE INTERIOR ALASKA ROAD COMMISSION JUNEAU, ALASKA

December 17, 1936

Mr. Francis L. Groth et al Homer, Alaska

Dear Mr. Groth:

Receipt is acknowledged of a petition signed by yourself and 36 other residents of Homer requesting additional surfacing of the road in that locality.

While it is probable our funds will be quite limited again next year, it is planned to continue surfacing operations, in a small way at least.

We appreciate your statement that the work done last year was beneficial and well done.

Very truly yours,

下いる

Ike P. Taylor, Chief Engineer. .. ....

CC Edmunds IPT:IW



NE IVJN Department of the Interior ALASKA ROAD CONSITSSION Anchorage, Alaska.

August 12, 1936

Mr. Ike P. Taylor Chief Engineer, A. R. G. Juneau, Alaska

Dear Sir:

I am forwarding a petition signed by various residents of Kodiak concerning the improvement of the road from Kanatak to the Fish Village.

Ascording to the petition, these men are mostly fishermen who go to Bristol Bay during the summer months for the fishing season.

,4

Very truly yours,

M. C. Edminds, Superintendent.

HCE ipp

#### Kodiak, Alaska

Mr. M. C. Edmunds, Supt. Alaska Road Commission Anchorage, Alaska

Dear Sir:

In behalf of the residents of Kodiak, Alaska, Third Division Territory of Alaska concerning the construction of the right-of-way and road from Kanatak up to and including the Fish Village, and now known as the Fish Village Trail, and used by the undersigned, all of whom are engaged in the fishing industry in the Bering Sea district, and who individually use this trail in coming and going from the place of their occupation to their homes and We herewith respectfully request that you favorably consider the herein petition, which is unanimously indorsed by the undersigned.

Dated this 5th day of August, 1936.

Heino Schneck John Paulson Cliff Sumcelin Bill Sargent Ed MacKenzie Arnie Vogen Allan Petrie Fred Mahle Alfred Torgramsen Thos. Swanson Henry Neseth George Moe Knut Thievik Claudia Walker Jake Amucknuck Glenn Palmer Mrs. C. Leite Allen Guest Anton Kvas George Dalsbo Fred Noren Louis Jensen Wm. Englehart CENTER OF BIG GAME HUNTING

BEAR. MOOSE, MOUNTAIN SHEEP

KACHEMAK BAY AND HOMER "Alaska's greatest potential Naval Base" - Admiral Rodman

# Seldovia Chamber of Commerce

MEMBER

CHAMBER OF COMMERCE OF THE UNITED STATES

### SELDOVIA; ALASKA

Office of the Secretary

## - HOMER, ALASKA --

REPORT: - Setting forth the reason and requirement for the construction a mile and one half of roadway, leading back from Homer sea level low land country up on to the highland country, and the plateau, which ranges immediately back of Homer and extends for miles in open rolling land.

DATE OF REPORT: Soldovia, Alaska April 18, 1936

SKETCH MAP: Roughly indicating terrain and elevations of this short piece of roadwork that will open up and make accessable many thousands of acres of choice land to settlement and homesteaders. (attached hereto)

LIST ENUMERATING THE POPULATION of Homer as of present date. (attached)

LIST OF PERSONS with names and addresses who have written during the <u>past two</u> <u>months</u>, March and April, for all information concerning Homer, Alaska. A number write to say that they are arriving here during May and June. They are financing themselves entirely. This list is attached to indicate the amount of interest actually taken in this Homer country, by persons over a wide range of the United States.

HOMER, ALASKA, compromises an agricultural community ranging around the base of Homer Spit, a natural breakwater extending some 5 miles across the entrance of Kachemak Bay that leads off Cook Inlet waters. HOMER is an area in which the entire population are land settlers and farming minded. This district extends along the shoreline of Xachemak Bay and also adjacent to Cook Inlet. It is a comparatively narrow strip of land extending back from the water edge to an average of from one mile to one and a half miles. There at that point, occurs a very sharp rise and elevation of the land. It continues to a point where the land is some 700 fest above sea level. From thence on the entire country constitutes an open plateau of wide range and fine rolling country.

It is on this elevated land and beyond reaching miles into the back country that is the only land available to homesteaders. All the land of the lower level, as now constituting Homer, has been taken up and homesteaded. There remains nothing left for new arriving persons. This situation can only be remedied by the building of about  $1\frac{1}{2}$  miles of road that will provide means to settlers getting to and opening up of the land situated on the Homer plateau areas.

There are right now, nine settlers located up on the highland back of Homer. They have established there only recently. They have roughed in a roadway and are now transporting up their material and effects comprising lumber, stock feed, equipment, furniture, wire fencing, and one homesteader is taking in a new portable saw-

14

### HOMER, ALASKA

mill to cut all lumber for dwellings, barns and extensive sheep sheds. They have roughed in a roadway up the hillside themselves and at their own expense. It is very steep and requires a four horse team to transport a load of 500 pounds of material and goods. The putting in of a "switch back" to the present roughed in road up Bydarky Canyon would establish a fairly good road, having only a six per cent grade. This is the opinion of a man who has homesteaded land within the past three months. He is a surveyor, and was engaged during the past several years in land survey work in the Matanuska Valley area. This indicated road, properly completed and with switchback of not more than 1500 feet in length, would open up all of the highlevel ground situated on this plateau country.

Once on top of this highland, settlers could break their own trails to whatever point they desired to go and without much difficulty. This method would serve to meet general needs until the advent of a more embracing program of road construction work at a later date.

During the present month of April, one settler alone had some 10 tons of freight landed on the beach at Homer, including 5 head of horses. He has transported everything, under the most difficult circumstances, up on the highland area. The type of men and their families are a determined lot. They finance their own way from the States and elsewhere, to Homer. They meet their difficulties and surmount them. They ask no odds or cry for help. The merits of Homer, its climate and situation, appeal strongly to them. For that reason, a survey or study should be made to examine into the present requirements of this area, from the angle of what is needed to assist in the immediate development and making the open homestead land accessable to those wanting it and willing now to take it up.

During the past two years there is no known instance of persons, having gone to Homer intending to look over the land, who have gone away disappointed. They have all either stayed right there, or left only to secure their equipment: and return.

There are 14 newcomers known to be coming from the States to Homer during the month of May. In many instances they have stated the finances that they have in hand — it ranges from \$2000 to \$5000. One newcomer this last week went to Homer with the avowed intention of starting a Greamery. He has bought outright 145 acres of land for the purpose.

With these new arriving prospective settlers, it is to be desired that at least a readway leading up on to the highland back of Homer, should be put in at as early a date as is possible. There has been done a meager amount of read work at Homer, designed to serve the immediate needs of present settlers. All of what has been done is to a major extent ungraveled and most difficult at times to traverse. NOTHING WHATEVER has been attempted to provide to make available to new settlers the additional land they are now needing, and to which they can get only under the most difficult circumstances and retarding influence.

- 2

#### HONER, ALASKA

The means to do this is by the putting in of the roadway here suggested and indicated. This roadway of under a mile and one half in length, is neither difficult, costly or elaborate and moreover, there is no rockwork to be encountered.

This readway constitutes a matter of vital and major importance to this locality, and it is contended by all persons at Homer that something in this direction should be undertaken at the carliest possible date, to accommodate and make attractive to new settlers who are coming from distant places at their own expense with the full intention and expectation of finding suitable land on which to take up and file homestead rights thereto.

It is for the foregoing reasons that this subject is being addressed to you, Governor, the Honorable John 2. Troy, that due a review of the subject can be made, and according to your judgement, and in line with what merits this case may suggest to you as having, be directed to that department having the administration of such work.

As an additional significance of the importance of and for opening up this Homer area, we attach hereto list of names of persons from all parts of the States, who have written in to the Chamber of Commerce, for information relating to Homer. These listed names are of letters received during the months of March and April of this current year. These are unsolicited and we have issued no publicity that would encourage such interest.

> Respectfully submitted Seldovia Chamber of Commerce.

J. H. Malcolm ----Secretary.

Department of the Interior ALASKA ROAD COMMISSION Anchorage, Alaska.

May 15, 1936

Hr. Ike P. Taylor Chief Engineer, A.R.C. Juneau, Alaska

Dear Sir:

I received a petition in the last mail signed by 15 persons who have homesteads or homes in the vicinity, concerning extending the Spenard road around the Lake. A couple of years ago the persons interested cleared and grubbed about one mile of road which we graded up for them. No surfacing has been done on this section.

This road is used considerably during the fall and spring and becomes badly rutted. Then running the motor grader or maintainer over the Spenard road we generally cover this section also, which leaves it in fairly good shape during the summer time. There is one section of road about 500 ft. long where the road runs along the rim of the lake but should be changed, as cars traveling over this road endanger the lives of children playing around the lake. This, however, is only a small job.

With the settling up of the land around town more people are moving out towards the lake with the idea of having summer homes and also homesteading. At the present time the settlers are clearing for a road and are asking that the road be extended and also surfaced. While no investigation has been made of the possibilities of getting gravel south of Lake Spenard, there are no gravel pits containing suitable gravel on this road. Most of the good gravel has been obtained from the gravel pit near the Alaska Railroad offices and the surfacing of this road will probably cost in the neighborhood of \$4,000.

I am forwarding a copy of the petition for your information.

Very truly yours,

M. C.Edmunds, Superintendent.

HCE : PP

Lake Spenard Anchorage, Alaska ----

2

Mr. M. C. Edmunds, Supt. Alaska Road Commission Anchorage, Alaska

AS !

Signatures of settlers to benefit by two miles of new road graded and graveled. Impossible to travel on now until improved in some way.

G. G. Collins	Pete Cavanaugh
A. H. Dyer	Lee Hartley
Carl G. Osterlund	John Stahl
Peter Ericksen	George Blackman
A. N. Brown	J. S. Preston
J. S. DeLong	Dave Patterson
Adolph Olson	Frederick Hansen
W. A. Wills	

# UNITED STATES DEPARTMENT OF THE INTERIOR ALASKA ROAD COMMISSION JUNEAU, ALASKA

January 29, 1938

Mr. R. S. Bragaw Secretary, Anchorage Conmoer of Commerce Anchorage, Alaska

Dear Sir:

The petition requesting that the Wasilla mine roads be kept open in winter hus been forwarded here by Mr. Edmunds.

As you know, the funds of the Alaska Road Commission have never been sufficient to accomplish the construction of numerous roads which have been asked for and which are actually required. This year our appropriation is smaller than usual comparatively due to several hundred miles of road which have been built with energency funds. It will burely cover maintenance.

We have on this account never been able or felt warranted to do snow removal work on any scale. In fact the only road we feel obligated to keep open is that between Fairbanks and Chatanika and that only because it was so agreed before the railroad took up its steel between these points. We do cooperate with the school authorities in a small way so that the children can get to school.

As Mr. Edmunds states, keeping the road open from Wasilla to Willow is a large order, to say nothing of being hazardous on account of the road being marrow. However, since it does mean so much to the district and since we have a machine on hand which is made for the purpose, we are willing to offer cooperation to the extent of furnishing the machine. The operators and others interested would have to furnish all other expenses, driver's wages, gas, oil, grease, and make deposit to cover. We would select the driver.

In making this offer, it is conditional that the machine can be used only when not required in the valley and that we find it practicable for the machine to do the work. That is, it may prove it can not negotiate the turns or that the glaciers are prohibitive to the point of danger.

Should those interested accept this offer they should be notified that we make a rough estimate that the road could not be opened for less than \$30 a mile average and that the work might have to be repeated the next day if a wind storm comes up. From two to four men would be required, depending upon conditions.

If the operators are interested on the above basis, get in touch with Mr. Edmunds.

HS:IW

ЛÌ

Very truly yours,

CC. Mr. Edmunds If they accept set deposit first, try it Hawley Sterling, and if not found practicable tell their so. Depreciation would be charmensety Raute. Department of the Interior ALASKA ROAD COMMISSION Anchorage, Alaska.

March 30, 1936

Mr. Ike F. Taylor Chief Engineer, A. R. C. Juneau, Alaska

Dear Sir:

, **.** . **.** 

I am forwarding a petition received in the last mail from the residents of Wasilla in regard to the installation of fire protection for the town, together with a copy of my letter to Mr. Howard Wilmoth, the Commissioner.

Very truly yours,

M. C. Edmunds, Superintendent.

MCE abb

Department of the Interior ALASKA ROAD COMMISSION Anchorage, Alaska.

Com

March 27, 1936

Mr. Howard Wilmoth U. S. Commissioner Wasilla, Alaska

Dear Sir:

This acknowledges receipt of a petition signed by various residents of Wasilla in regard to the installation of a pump, tank, etc. for fire protection in the town of Wasilla.

While it is remarked that two fires started in the Alaska Road Commission garage which might have caused a lot of damage around town, at the same time the installation of fire protection is somewhat outside the line of activities usually undertaken by the Alaska Road Commission. I am forwarding the petition to our main office in Juneau so that it will be delivered into the hands of those concerned.

Very truly yours,

M. C. Edmunds, Superintendent.

MCE:bb Copy to Ike P. Taylor Department of the Interior ALASKA ROAD CONMISSION Anchorage, Alaska.

January 7, 1936

.

Mr. C. L. Cadwallador Easilla, Alaska

.....

Dear Mr. Cadwallader:

This acknowledges receipt of the petition sent in from Wasilla concerning the opening of the woad to the Willow Creek Mining district during the winter time.

This petition is being forwarded to our main office at Juneau for their consideration.

Very truly yours,

M. C. Edmunds, Superintendent.

HOE: bb

### Department of the Interior ALASKA ROAD COMMISSION Anchorage, Alaska.

January 7, 1936

Mr. R. S. Bragaw Secretary, Chamber of Commerce Anchorage, Alaska

Dear Mr. Bragaw:

This acknowledges receipt of a petition sent in by various miners, and other interested in the Wasilla district, concerning keeping the road leading into the Willow Greek mining district open during the winter time. I am forwarding this petition on to our Juneau office for their consideration.

While we have a new snow plow in the "asilla district, this is the first one of this kind we have had and I am not able to state just what the machine will be able to do. However, I doubt very much whether we could do any good trying to plow out the road to the Willow Greek Mining district during the winter time. The road is very narrow, with numerous curves and excessive grades, which would make it a hazardous undertaking to try to clean the road off under the present conditions.

Very truly yours,

M. C. Edmunds, Superintendent.

HCE .bb

Department of the Interior ALASKA ROAD COMMISSION Anchorage, Alaska.

January 7, 1936

Mr. Ike P. Taylor Chief Engineer, A. R. C. Juneau, Alaska

Dear Sir:

/ -

I am forwarding a petition received from some of the residents of the Wasilla district asking that the road over the Hatcher Summit be kept open during the winter time; also the roads to the other mines in the district, including the Gold Chord and the Fern Mines.

I am also inclosing a copy of a letter sent to Mr. Bragaw, secretary of the Anchorage Chamber of Commerce who have endorsed the petition. In addition to the remarks in Mr. Bragaw's letter, I imagine there would be considerable ice in places along the road and no doubt rock would be mixed up with the snow, making it hard to do snow plasing on this route.

Very truly yours,

M. C. Edmunds, Superintendent.

HCZ: 3Db

To the Alaska Road Commission Juneau, Alaska

We, the undersigned, realizing the urgent necessity to have the road leading into the Willow Creek Mining District, kept open during the winter months, respectfully petition your Honorable Organization, to grant us this needed relief, and in support of this petition we submit the following reasons for presenting same;

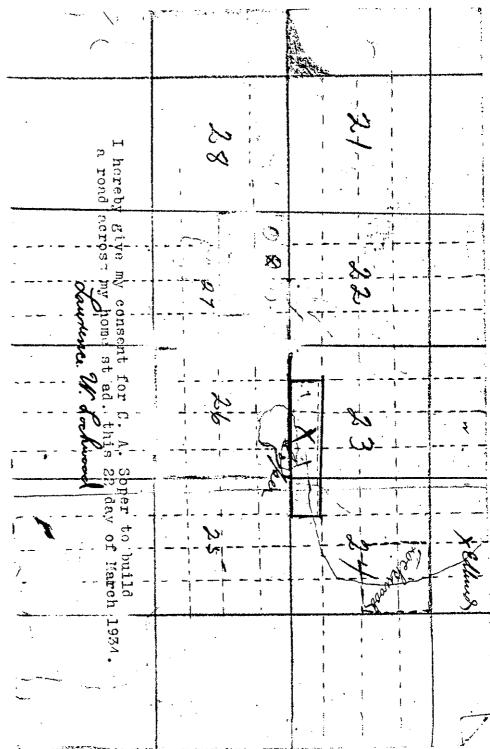
There is now several properties operating in the Mining District mentioned, others carrying on development work, with the expectation of early operation, there is now and will be during the entire winter season, a great number of persons employed in the District or carrying on development work for themselves, that this work can be prosicuted during the winter months, if said roads were kept in condition, so that necessary supplies can be carried to the properties, that the cost of keeping said roads in condition will be slight in comparison with the benefits that will accrue to the parties using the roads, that if the roads are not kept open, it will be necessary to close much of the work that is now going on in said District, therefore depriving a large number of men continuing their employment, and delaying development work that is now being prosicuted, that your consideration of this request will be greatly appreciated by the undersigned.

(Signed)

Ready Bullion	Sidney E. Black, Mgr.
Bralaska Ming. Corp.	James M. McDonald, Supt.
Fern Gold Mining Co.	T. S. McDougal
New Bullion Mine	G. S. Herning, owner
Freighter	Gus Swanson
Masilla Service Company	C. L. Cadwallader, Mgr.
0. G. Herning	Mgr, Knik Trading Company

(Endorsed by the Anchorage Chamber of Commerce at a regular meeting held December 12, 1935

Certified by R. S Bragaw, Secretary Anchorage Chamber of Commerce.



## ALASKA ROAD COMMISSION

Anchorage, Alaska May 7, 1934

Mr. Jack Lean,

Lawing Alaska

Dear Sir:

In reply to your letter of the first, we expect to do some work down your way this season, and would like to accomplish the greatest possible amount of work with what funds we will have available. Please let us know about what time in the season it will be possible to get the most work done.

Yours truly,

Superintendent

JB/RW

 $\mathbf{J}_{1}$ 

hy is in this first and it work with what finds he will have " Alcouring a mining a mining a stand the week have about " and the work between the will be the dead the dead the dead the dead the stand the the most the work down which the most the work down which the most the work down in the stand the s unahing to Prospect nor will. Quilly to you better of the first down your income in the interior of the second with the point of the sound with to be income to be in Jack frigen litter of the first and the stand of the stan epicer pranip leaves in comment and than hang you in a hunner I've thing the second scale κ. K . . . elect. An places he sound Martin Calindanta Dear de 1924 : Alash March Court a set a segue of hears The second and 

• •

is light torthe previous dille in all accretion, and herey the state small bring in martin and hail It is more sine or light georgenie any work was mut on the upper end og their in a dit word greatly appreciated by much former the athles ing energies in you could allotte fortion of some function for maintainge work mit our furmer. It is the consence of pionion? by those who herow the trill that A would a will en allatment event 5000, 15- put it beck into Jessable condition. I have attempted to sim the segmetures of the various met leining where - hive of the truit autas sent the inter in termited ). - a gof the say and to work interviews what's quilt not be able to all thim we have the second second and your that englator anothed in this trail this ammer will be guate appriced

Kenni Jake. april 24-34 . The, the undersigned residents, 2 ... living enrouts and duly affected by mail delivery between moose pars and Rusiloff hereby ask your cooperation in securing funds for repairing of trail between Russian River and Kenee: Wcknack Onen Christian Juncan Little gach Lean

Chas C Lean Frank E. Torole Jean Bolam Phyllis Down andrea Hiles Gler Balan " j.Kn. Bateman Eoris Bateman William J. Bayd Jagle Towle Everet E. Simpson Ruth J. Simpson de i ستدسد ج ..... Frank Roy wolt Mrs. Frank Royeroft. mrs. 21 m 24. Es

WE THE UNDER SIGNED MINING CLAIMS OWNERS, OF THE SIDNEY BASIN REGION, IN THE WILLOW CREEK MINING DISTRICT, WASILLA, ALASKA, HEREBY PETITION THE ALASKA ROAD COMMISSION, TO BUILD A FOT AND PACK BRIDGE ACROSS ARCHANGEL CREEK, THIS WILL MAKE TRAVEL AND PACKING OF SUPPLIES EASIER AND FASTER INTO THIS REGION, THIS BRIDGE WOULD BE BUILT FROM THE FERN MINE AUTO ROAD ACROSS THE ABOVE EMENTIONED CREEK.

	Name	Name of Mine	Address
1.	P. A. Marion	Gold King	Wasilla
2.	G. S. Herning	Gold King	Wasilla
3.	C. A. Bartholl	Pay Day	Wasilla
4.	C. W. Isaacs	Bonanza	Wasilla
5.	F. Isancs	Bonanza	Wasilla
6.	L. J. Gram	Golden Eagle	Wasilla

. . . . . . . . . . .



ALASKA

ROAD COMMISSIO

Anchorage February 28-1935

Mr P.A. Marion et al Wasilla.

Dear Sir:

This acknowledges receipt of your letter enclosing a petition for a bridge across Archangel Creek, to provide access across Sidney Basin.

I am forwarding the petition to our Juneau office, and will investigate the crossing at the first opportunity.

Yours very truly

2

M.C.Edminds Sup't.

Route 35-A

ALASKA ROAD COMMISSI

Anchorage February 28-1935

Mr Ike P. Taylor Chief Engineer Juneau

Dear Sir:

I am forwarding a petition received in the last mail from some prospectors asking that a bridge be built across Archangel Creek, suitable for pack animals.

Archangel Creek runs approximately parallel to the Archangel road, where the Fern mine is located, and the bridge asked for is about half way between the Willow Creek extension and the Fern mine.

Whthout making an investigation, which is out of the question until the snow is off, I would estimate the bridge required would coat \$300.00.

Yours very truly

M.C.Edmunds Sup!t. ADDRESS REPLY TO ALASKA ROAD COMMISSION

# UNITED STATES DEPARTMENT OF THE INTERIOR ALASKA ROAD COMMISSION JUNEAU, ALASKA

April 30, 1934

-19

Mr. C. A. Soper Masilla, Alaska

Dear Sir:

Receipt is acknowledged of your letter of April 25 with reference to a petition for a road into your homestead.

There was a limited amount of funds available for construction of farm roads in the Wasilla section last fall. These funds were alloated by the Public Morks Administration and it was endeavored to use them for the construction of roads serving the greatest number of settlers.

As these funds are practically exhausted and our regular appropriation is limited to maintenance of the existing roads it does not appear probable that we will be able to undertake construction of the road you request this season. However, if additional funds become awailable your request will be given consideration.

Very truly yours,

Ike P. Taylor, Chief Engineer.

IPTIIE CC Mr. Edzunds, Anchorage

an an an an Strandstrift in a Maister

ADDRESS REPLY TO ALASKA ROAD COMMISSION

## UNITED STATES DEPARTMENT OF THE INTERIOR ALASKA ROAD COMMISSION JUNEAU, ALASKA

April 25, 1934

Wr. Charles Walker et al. Kodiak, Alaska

Gentlemen:

Receipt is acknowledged of a petition signed by numerous residents of Kodiak and vicinity, forwarded to the district superintendent at Anchorage, requesting a road from Kodiak to Sycamore Bay.

You are advised that, in view of the limited funds available, which are sufficient only for maintenance of the existing roads and trails, it will be impossible to undertake construction of the road you request.

Should additional funds be made available on Public Works or through the regular appropriation your request will be given consideration along with numerous others which have been received.

Very truly yours,

Ike P. Taylor, Chief Engineer.

IPT:IT

CC Mr. Edminds, Anchorage

ADDRESS REPLY TO ALASKA ROAD COMMISSION

# UNITED STATES DEPARTMENT OF THE INTERIOR ALASKA ROAD COMMISSION JUNEAU, ALASKA

April 25, 1934

Mr. Chris. A. Opheim Ousinkie, Alaska

Dear Sir:

Petition signed by yourself and others for a road from Ouzinkie to Opheim Cove, addressed to Governor Troy, has been referred to this office for reply.

You are advised that, in view of the limited funds available, which are sufficient only for maintenance of the existing roads and trails, it will be impossible to undertake construction of the road you request.

Should additional funds be made available on Public Works or through the regular appropriation your request will be given consideration along with numerous others which have been received.

Very truly yours,

Ike P. Taylor, Chief Engineer.

IPT:IN

CC Hr. Edmunds, Anchorage

~ ~.

ADDRESS REPLY TO ALASKA ROAD COMMISSION

# UNITED STATES DEPARTMENT OF THE INTERIOR ALASKA ROAD COMMISSION JUNEAU, ALASKA

February 23, 1935

Mr. A. C. Manser et al Maknek, Alaska

Gentlemen:

Receipt is acknowledged of your petition for a road from Naknek to Egegik.

The funds available for road work in Alaska this year so far as now known will be sufficient only for maintenance and it will not be possible to undertake new projects of this type unless considerable additional funds are made available.

In order that this office may have as much information as possible in connection with this project it is requested that you advise the number of people who will be served by the road and the estimated probable tonnage which will be moved over it.

Very truly yours,

Ike P. Taylor, Chief Engineer.

IPT:IW CC Edmunds

## ALAJEA ROAD COMMISSION

Anchorage April 21-1334

Mr C.A. Soper Wasilla.

Dear Mr Soper:

This acknowledges receipt of your letter of April 16th, concerning the granting of a right of way for a road thro Laurence W LUckwood's property, leading to your homestead.

Since the petition was forwarded to Juneau, I have not been advised that there are any funds with which to build your road, and so far I understand no Public Works funds are available, so unless further funds are appropriated for Alaska there will be no chance to start work on this project.

Yours very truly

M.C.Edmunds Sup't.

april 16-34

Mr. Edmonds, iluchorage, alaska, Lear Sir I am encloseing plat of road to my place. includency Lockwood Coused & cross this Homestead he wants road as he has no out-let from Homesterd This would give road for several other Homestead a I remain yours July · . .

•

. . .

6 a Soper Wasilla

ALASKA BOAD CONVISSION

Anchorage April 16-1934 Contraction of the contraction of the second s

OF Kraft and Son Kodiak

. . . .

العمم وي

1000 - 1000 -

Gentlemen:

Tais takened bring to the set the set the set the set of the set o

concerninging the building of a proposed from Modiak to Symemore Bay.

The petition has been forwarded to our main office at Juneau

Years were state

Tours very truly

M.C.Forunde Sup<sup>\*</sup>t.

#### ALV'KA ROAD COMMISSION

Anshorage Anril 16-1934

Hr Ike F. Teylor Chief Engineer Juneau

Dear Sir:

I am forwarding a petition received in the last mail from Kodiak, in reference to building a proposed road from Kodiak to Sycamore Bay.

While no survey has been made of this project, it is estimated that it would cost approximately \$25,000 to build this road to the same standard as the local roads at Modick

Ŧ

Yours very truly

"I.C.Edmunds Sup't.

See Reconn May 29th 1928

## Petition

We, the undersigned, request that the following described road work be done by the by the Alaska Road Commission during the coming season. To build a road approximately three miles in length from the town of Kodiak to Sycamore Bay. This road would serve the H.P.Walker patented home estead on Sycamore Bay and open up the country between the two points. It would further serve the people of Uzinkie, permitting them to row to the Sycamore Bay and walk over the proposed road to Kodiak at such times as they could not make the trip by water due to rough weather.

Susan Shuravloff Mrs Alex Simeonoff Chas Walker C.C.Buchanon Albert Wraft Norman Noble Anton Xvas S.B. Thorsheim Fred Mahle Eugene D. Weaver Oscar Bostronin Ben J. Sholl Tom Karsh Walter Sargent Peter L. Unger Loyd B.Hardy Chas Madsen Mrs Walker Mrs Elizabeth Andersen Mrs Chas Meyer D.W.May W.C.Anderson Fred Sargent Paul Walkoff Louis Jensen T.Flynn Wm Sundberg W.J.Erskein R.P.Atkinson M.J.Loughran Albert Lind J.B.Brown Hilbert Andersen George Hendrickson C.A.Mattie Mrs Lee Pryer D.L.Pryer Clarence Selig Gabe Karluk Edwin Cetah W.Ekstvonn Mrs A.E.Can Mrs B.J.Sholl J.M. Blinn Karl Armstrong Nick Shuravloff Walter Shuravloff J.W.Walker

John Norton Mike Kerr Mrs Mike Kerr Miss Marian Kerr Emil Christoffersen Mrs E.C.Christoffersen Bill Simeonoff jr Mrs Fred R.Sundberg Otto Mahle jr 0.C.Olsen W.A.Anderson Mrs W. Anderson Harry Morrison Alex E. Simeonoff Charles Norring Mrs Charles Norring Chas Huotarie Henry Johnson Louis Thompson Mr & Mrs Petroff Mr & Mrs Krogstad Alfred Torgramsen W.H.Troutt Dick Wasbrekoff Samuel Kolkoff Oscar Andersen P.B.Woche Benjamin Woche Mrs A. Peterson Andrew Peterson Rev N. Kashevaroff Betty Kashevaroff Dick Paterochin Arkadia Pestrikoff Augusta Yevicaloff Annie Yevicaloff Mrs Fred Fomin Val Morrison D.E.Simeonoff Ernst Magnusen Chas Skinner C.R.Anderson Geo O.Thompson Jessie Nelson Helen Anderson

Max Shuravloff Efrem Shuravloff Larry Morgan George Dalsbo Mrs H. Morrison Wm J. Robertson Mrs Wm J. Robertson Mrs Emil Olsen V.P.Morrison Masiave Vills Hauster Mrs L. Hardy Efka Pestriakoff Ele Metrokin Ennis Nekeferoff Ed Bensen Ernest Danielsen Nels Christianson A.Riddell O. Gisule August Heitman Mrs Efka Pestriakoff Natalie Pestriakoff Mrs Agnes Feeney Florence Ponchene Speridan Patarochin C.Haritonoff Nick Karluk Mrs Chernoff Miss Mary Yecociff John Hubley sr Kia Hubley Hans Gerdrum John Morrison John Lohr J.P.Anderson H.H.Lancler Peter Gregoroff Mrs Senafont Gregoroff Ben Gregoroff Herman Ponchene Tim Chernoff Chris Andersen Mrs Chris Andersen Mrs S.B.Thorsheim A.F.Demidoff Susie Peterson Mrs A. Johnson Mrs C.C.Buchanon Kelly Simeonoff Peter Romanoff Senofont Malutin Jaa Lohr Andrew Kashevaroff Nicholas Chernoff Fred Malutin Mrs S Malutin Andrew Lohr

K.J.Huseby Mrs Curley Hendrickson Mrs Val Morrison Mrs Geo Christofferson Martin Larsen Bill Heitman George Nekeferoff Joe Amuknuk Frank F. Wills Jacob Amuknuk Fred Fomin Pete Heitman C.R.Xing Harry Norton Archie Kellog John Hubley jr Costia Yoseda George Yoshida Louis Dumas Mrs Walkoff Mrs J.C. Kristensen Bill Zharoff Wm Shreeve Mrs Chris Leite Gust Goodmansen John Goodmansen Mrs Thos Swenson Mrs Costia Yosheda Mr Sergay Walkoff Thos Swensen Carl Brumstad Douglas McLean Wm Romanoff Mike Metrokin Walter Poole Chas G.Anderson Mrs Chas G. Anderson Chris G. Mattsen Marie Mattsen John Paulson Harry Brown Mike Shuravloff Mrs Hartman Mrs J. Heitman Joe Heitman A.F.Lyman Fred Kvasnikoff Harry L.Holt Oscar Helson Mrs Edward Cohen Wm Simeonoff Mrs P.L.Unger Emil Olsen

## ALA EN ECAD CONLAR INN

Anchorage Avril 16-1934

Mr 1ke P. Inylor Chief Engineer Junsau

Deer Sir:

I am forwarding a potition received in the last mail for a road from Cusinki, on Surnee Labad, Notick group, to Culture cove.

I have no knowledge concerning this route.

Yours very truly

S S

U.C.Fdmunds Sup't.

## ALASKA ROAD COLLISSION

Anchorage April 16-1934

Mr O.L.Grimes et al Ousinki.

Dear Sir:

This acknowledges receive of a petition received in the last mail concerned ing a proposed road between Ousinki and Onheims Cove.

I have no knowledge of this road, the distance or the kind of ground traversed, so have been unable to make any statement regarding the estimated cost to our head office, but have transmitted it to Junean for their consideration, and no doubt you will hear from them in due course.

Yours veryb truly

Sun<sup>\*</sup> t.

U.S.Road Commission Anchorage, Alaska

Dear Sir:

Sometime ago there was an application sent in from Ouzinkie Alaska for a road, when this application was sent in I was not there. But my wish is that this road will be extended as far as my place or farther.

I am a citizen of the United States and a pioneer of Alaska since 1902.I am located about on the middle of Spruce Island on the south side about two and a half miles from Ouzinkie. I have a homesteadhere which I a patent on and I also have a saltery there.

And this has been my home since 1922.

I have brought up a family of four children and three of them have had their home with me up to last fall and would still have their home here providing we had a road to Ouzinkie.

Two of the boys are married and have children and would like to move back to Opheim's Cove.One started to build a house.

The reason that they moved away from here last fall is that their wives are from the States and they think it too serious to live so farfrom people without a road.

For to make you understand that a little clearer I will explain that here is hardly anybody in this part of the country that can make their full living right at home-so the men folks have to go out and fish and trap and maybe work. And this leaves the women folks home alone with their children.

Now if we have a road it will take them only a few minutes with a horse or a small car if help or something is needed. The south side of SpruceIsland is situated with many nice covesand small harbors suitable for people to settle and they know many people would like to move in here along this island providing we can get a road.

The road would only not benifit the settlers along this island but also the people of Ouzinkie to get their cattle and to get their wood.

The road from Ouzinkie to my place which is known as Opheim's Cove or Nelson's Cove will not be hard to put in as there isn't any high elevation or any rock to go through.

I have spent all my earnings in these years to build this place- I have an eight room living house- dock and saltery-woodshed-wash-house-and modern chicken-house-barn-cattle and chickens.

Ouzinkie is our closest trading place and P.O. and school. Uncle Sam has tried to introduce people to settle this

country and I have tried to do my best as I have built up five different places in Alaskawhich there is people living in. And we are trying to make a settlement of this place, if you people will kindly help us in getting a road in.

We thank you for the same in advance.

Yours very truly,

Chris A.Opheim

Copy

## Ouzinkie, Alaska April 4 1934

4

U.S.Road Commission Anchorage, Alaska

Dear Sir:

We wish to say regarding the road that our father has made an application for a road from Ouzinkie to Opheim's Cove will be granted as soon as possible as we have moved back to Opheim's Cove for to make that our future home.

Thanking you for the same.

Yours very truly

Edward Opheim Mrs E. Opheim Roy A. Opheim Mrs Roy Opheim

copy

Ouzinkie, Alaska April 4 1934

U.S.Road Commission Anchorage, Alaska

Dear Sir:

We citizens of the United States and residents of Ouzinkie wish to say regarding Chris A. Opheims statement regarding his application for a road to Ouzinkie is true and we also all as one wish this must be grantedat once as it will be to a great benifit to all of us to get our wood and our cattle and furthermore it will help us toattend our church at Monk's Lagoon which is located on the other side of Opheim's Cove on the other end of the island.

Monk's Lagoon was an old settlement but was abandoned about four years ago on account of sicknesses and no road to get the people there

If this road will be granted it is no doubt that this place will be settled up again as it is a nice place for to live in.

O.L.Grimes
Charlie Gilbert
Mike Chernikoff
Mrs Mike Chernikoff
Tichon Chernikoff
Charles Jerling
Mrs George Chernikoff
Mrs Zack Chickenoff
Alex Katelnikoff
Nicholai Katelnikoff
Mrs Nicholai Katelnikoff
Johnny Katelnikoff
Miss Parascovia Katelnikoff
Stepan Katelnikoff

Mr Stepan Aplon Mr Pete Squartsoff Mr Nicholia Sucherenkin Nick Sucherenkin Mrs Nicholia Sucherenkin Mr Innocent Squartsoff Mrs Innocent Squartsoff Mrs Charlie Gilbert Mrs Pauline Paul Mrs Stepan Panamarioff Mr Sergay Panamarioff Miss Luba Panamarioff Mr John Panamarioff Mrs Dick Squartsoff No 2

Mr Sergay Panamaric Mrs Sergay Panamari.f Miss Mary Panamarioff Miss Alexandria Panamarioff Martin Panamarioff Walter Panamarioff Tim Panamarioff Simmie Squartsoff Mrs Simmie Squartsoff Fred Lukin Mr William Squartsoff John Anderson Mrs John Anderson Julian Muller Jennie Pestrikoff Nettie Anderson Mr Fred Torsen Mrs Fred Torsen Sam Wasbrekoff Fred Muller Mrs F. Muller

Mr John Nau If Mrs John Naumoff Mr William Torsen Mrs Wm Torsen Mrs C.Jerling, Mr Trafine Shangin Mrs Verna Shangin Miss Sophie Shangin Mrs Pete Squartsoff Peter Squartsoff Egbert Intvelt Nick Boskofsky Albert Torson Fred Pestrikoff Mr Mike Wasbrekoff Mrs Mike Wasbrekoff Mr John Katelnikoff Mrs John Katelnikoff Bill Katelnikoff Fritz Maure Mr Wake Panamarioff John Orloff Peter Orloff Wasillie Apalon

No 3

Q.F.Hamerly Mrs Paul Katelnikoff Nick Katelnikoff Ernest Lachinsky Mrs Ernest Lachinsky Abram \_ Gregorioff Mrs Abram Gregorioff Mrs Stepan Apalone Mrs Parascovia Panamarioff Karl Peterson Arthur Marzan Frank Schey E.M.Davis Mrs E.M. Davis Annie Davis Harry Eden Charley Marshall Mrs Chas Marshall Mr Seafon Yaksoff Mrs Seafon Yaksoff John Peterson Arthur Levine

Mrs Arthur Levine Freida Johansen Philip Katelnikoff Zack Chickenoff Dick Squartsoff Nick Pestrikoff Mary Pestrikoff

Seldovia, Alaska April 12, 1934

Hov. 7

of sut To for

Alaska Road Commission Anchorage, Maska Dear Sir:

On a recent visit of a committee of the undersigned to Ninilchick on Union matters, this request was handed to us by the Ninilchick Welfare Organization and our assistance was requested, in this matter as a union. It was taken up at our regular meeting and this letter was instructed as the names of men in want are members of this organization.

As a union we request an investigation of this situation for humane, American, political, and clean fair square dealingreasons. And such relief as is nessary be given.

We understand that Ninilchick has received relief funds this winter, Were they adequate? Were they misappropriated? Is this village politically recinded? If so by whom? Or if neither of these show us where these people are wrong in their demands.

As a committee we seen that the village is in want. And we seen the actual signatures of the statements. Whereas we refrain from vouching for anyone in particular on the Ninilchick Welfare Committees personal. The signatures to the the personal statements represents the majority of the families in this village.

Much as we dislike finding fault anywheres and work for harmonious results. Kindly regard this as a business letter on behalf of this association and answer our questions. And take the nessary measurers for a solution of this problem.

Thanking you,

Committee

The Cook Inlet Associated Fishermen And Workers Union

Ninilchik, Alaska, March 31, 1934.

Hon John M. Troy, Governor of Alaska, Juneau, Alaska.

Dear Sir:

I came to Minilchik to officiate as a missionary of the Russian Greek Orthodox Church, I found many people in bad condition. They are in need of immediate help in food and clothing. I urge that you will give your order that relief be sent immediately.

Respectfully yours adura

Friest of Kenai Parish.

# Minilchik, Alaska, March 51, 1934.

TO WHOM CONCERNED:

WE have signed statements to the following:

Have almost nothing left in the house. Just some odds and ends to last a few days.

Flank Cooper.

Out of everything. Living on what I am getting from neighbors. Family is short of food and clothing. and about next week I will have to keep the children home from school.

C. Steik.

By stretching things out as far as pessible will hold out till about April 15th. SO will have to have a job.

Joe Leman.

Look ours over and you'll see but little. I hope something will show up soon.

Mrs. Chirkin.

GOod for one month yet.

Alex Colgin.

May hold out for one month but need work badly.

Chas. Cooper.

GOOD for about one month. Am looking for something to show up.

Elmer Kelly

GOT to have work in about three weeks, or 1 will be down. Lars Odeman.

Supplies will end up in a week or two. Got to have a job.

Ted Crawford.

Have practically nothing left. Hope a job shows up.

Simeon Oskolkoff.

will last about one month. But there will have to be a job or will be all out.

Louis Avasnikoff.

Eventy four hours is my limit.

#### lex Oskolkoff.

Can't figure nothing ahead. Got to have a job right away or starv John Matson.

Starving right along. Got flour is about all.

## Walter Kotoff.

dost of these are fauil, men men with as high as ten hids. There are a number of others in the near neighborhood whoe need help baly.

Signed: Executive Committee of Welfare.



ADDRESS REPLY TO ALASKA ROAD COMMISSION

## UNITED STATES DEPARTMENT OF THE INTERIOR ALASKA ROAD COMMISSION JUNEAU, ALASKA

April 6, 1934

Mr. Carl R. Trowbridge et al Dillinghan, Alaska

Dear Siri

Receipt is acknowledged of a petition dated January 20 signed by yourself and others for the construction of a road from Dillingham to Wood River Lakes.

In view of the limited funds available for the use of this Commission it will not be possible at this time to take care of the work you request. The funds available are sufficient only for maintenance of the existing system. Allocations have been made by the Public Works Administration for specific projects and these latter funds are not available for any other work than that specified.

If additional Public Works funds are made available for Alaska your project will be given consideration.

Very truly yours,

Ike P. Taylor, Chief Engineer.

IPT:IN CC Edmunds

ALAJKA ROAD COMMISSI.

Anchorage March 30-1934

Mr Carl R. Trowbridge et al. Dillingham.

Dear Sir

This acknowledges receipt of your letter of January 20th, 1934 concerning the building to forming of a road from Dillingham to Wood River Lakes.

The petition has been forwarded to our head office at Juneau, for consideration.

Yours very truly

M.C.Edmunds Supit.

TOOTON

Anchorage March 30-1934

Mr Ike P. Taylor Chief Engineer Juneau

Dear Sir:

I am forwarding a petition signed by 79 persons, concerning the building of a road from Wodd River Lakes, to Dillingham, in the Bristol Bay Area.

I have no knowledge of the route proposed, but according to the petition it would be about 15 miles long, which would entail a minimum cost of \$5,000.00 per mile, making a total of \$75,000.00.

Yours very truly

M.C.Edmunds Supit.

Dillingham, Alaska J. ary 20,1934.

Alaska Road Commission, Juneau Alaska. Gentlemen:

We, the undersigned residents of the Woodriver district of the Bristol Bay, do hereby petition the AlaskaRoad Commission to build a road from Woodriver Lakes to Dillingham.

At the present date there are seventy five residents making their homes along the proposed site of this roadway whose only means of communication with Dillingham where their mail, telegrams and supplies are received, is by water. Woodriver is affected by the tide to the mouth of the lake, often necessitating night travel which has proven fatal to two residents within the past three years . Because of this, in case of sickness or accident it is exceedingly difficult to get to the hospital. It is equally so in winter, for the ice is seldom safe on the river and the overland trail winds four miles thru the timber. It is of importance to state at this time that at no place does the overland trail cross swamps or tundra, but is over good solid ground the whole distance.

This highway would openup fifteen miles of ideal home sites which would give Bristol Bay a stimulus for colinization equal to any part of Alaska, at a timewhen such is needed. Within five years the fishingindustry of Bristol Bay will be restricted to residents only; and those fishermen who depend entirely upon this industry for their means of support will settle in Alaska at that place which presents the best inducements for home sites, with schools and favorable living conditions.

We in all honestybelieve this will be one of the most important roads of Alaska, immediately affecting the seventy five present residents and creating an inducement which will bring hundreds of settlers to Bristol Bay within the next few years.

Respectfully. Henry O.Shade Marvin L.Smith Floyd D.Smith Mrs Marvin Smith Albert A.Larson Louisa: Anderson John inderson Mrs Mary Shade August Hoseth jr Mrs Anna Sorensen Emil Sorensen Fred F.peterson Mrs Bessie Peterson Mrs Frank H.Waskey Albert W.Ball Eleanor Olive Clemens Mrs W.F.Moody Roland F.Moody Loyd Moody Harold Ball Mrs S.E.Smith Clarence Wren Rey Smith Sherby Smith Mrs Ray Smith Charlie Fred Hanson Merle Smith B.H.Folley Mrs Merle Smith Mrs B.H.Polley by B.H.Polley James Christensen William Johnson Clyde W.Smith 19 Naty Johnson Elmer L.Smith 17 Mrs Floyd Smith signed by Mrs R.E2 Smith Carl R.Trowbridge D.Beckman L.E.Slumberger Mrs Beckman T.Carlson G.T.Thomas Charles Mulkeit jr O.E.Eskola Herbert Nicholson Adolf Peterson John Anderson J.B.Fleckenstein J.W.Anderson Herman Schroder Charlie Nielsen Victor Dallschneider Harold Eskimo Herman Andersen H.P.Nicholson

Holge J.Jonsson Peter Nelson Martin Johnson Frei Carlson John Nelson D.Lopez Alex Nelson Flia Akelkok

Emil Pgeland Herman Schroder sr George Smith Robert C.Kellenberg Mike Golic Thomas Christensen

The largest part of the residents of this district are now trapping.

× •

.÷ <

Carl R. Trowbridge

#### TO WHOM IT MAY CONCERN:-

We the following residents and property owners of Naknek, Alaska herein petition you for assistance in securing funds to the amount of seven hundred and fifty dollars (\$750.00) the same to be applied in sinking a well for drinking water and other domestic purposes.

We herein pray that our recuest for the money asked for in this petition will be granted, as a very serious situation confronts the welfare, health and happiness of the residents of Naknek.

The only available water now to be obtained here for drinkingand domestic purposes, is, obtained from a water hole, the same being contaminated by sewerage waters and other sepsis matter, this water has been condemned by Dr Bergdorff of the Kanakanak Hospital, as avery serious menance to the health of this community, and should be rectified as soon as possible, in order to avoid epidemic of sickness.

Sickness has manifested itself to an alarming extent recently by reason of being compelled to use this water.

Therefore we earnestly plead with youto lend your assistance in our hour of need, for the betterment of our water system, by preserving the lives and health of our children, death has taken its tollpften, from the fact of using this impure water.

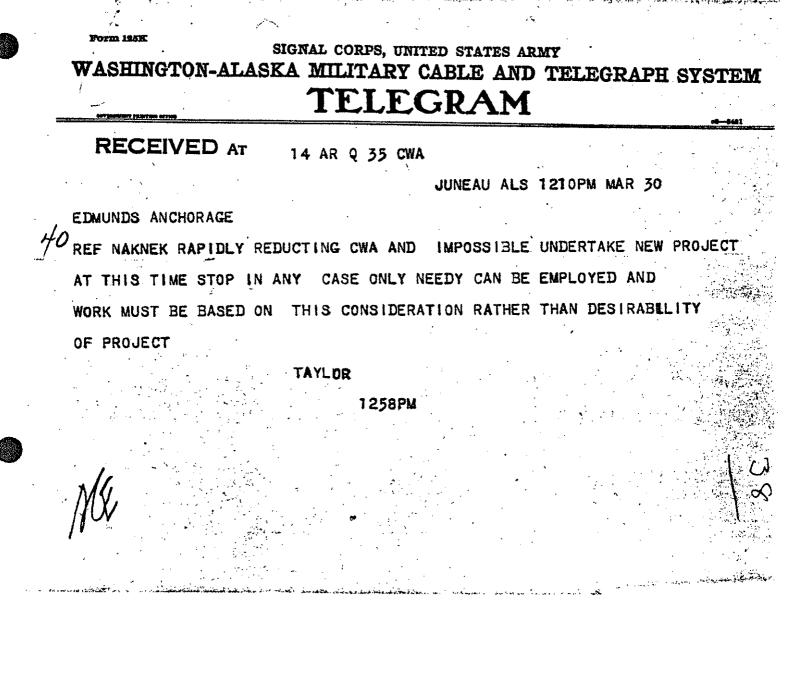
We the following residents of Naknek implore you to hear and grant this request of this petition, by so doing you will help preserve our lives and the lives of our children, the rising generation of young "Americans".

John D.Morgan Deputy U.S.Marshal

V.N.Reed Mrs W.N.Reed Martin Mansen Mrs Martha Monsen John Monsen Chas A. Johnsson Mrs Sara Johnsson Feckla Johnsson • Santa Kayander Edla Kayander Karl W.Aspelund Mrs Anna Aspelund Oscar Lundgren Mrs Elsa Lundgren R. Osberg Axel Orling Sigurd Lundgron John Markstrom John Lundgren Waldemar Nelson Carl Monsen Dorothy Monsen Wm Monsen Victor Monsen Albert Davey Mrs A.Davey

Oscar Kajander Carl P.Nunn Wm Hill Emil Gustafson Clare Mendenhall Mrs Clare Mendenhall





.

Anchorage March 30-1934

Mr John D. Morgan U.3. Marshal Naknek.

Dear Sir:

In reference to the petition sent in to this office concerning the drinking water at Naknek, I have received an answer to a telegram I sent to Juneau reporting the condition shown in the petition, and have been informed that, owing to the C/A activities being rapidly reduced, there was no chance of starting any new projects at this time.

The petition will be forwarded to Juneau, however, in the mail, and no doubt you will hear later whether anything can be done in this matter

Yours very truly

M.C.Mdmunds Supt.

Anchorage March 29-1934

Mr Archie P. McLane Kasilof.

Dear Mr McLane:

This acknowledges receipt of your letter of March 16th, enclosing a petition for the construction of a bridge across the Masilof River and the construction of three miles of road to connect the present road with the school on the Jouth bank of the river.

I have sent the petition on to Mr Taylor, at Juneau, and no doubt you will hear from him in due course.

The relief money we have been supervising is about all gone, the funds are being restricted each work now, and we do not know when they will be cut off entirely, so that there is not much chance of getting any now for new work.

As far as we know, the Public forks fund, which is the source of the additional money we were given last surmer, is also exhausted, and unless additional money is appropriated by congress we will not be able to start new work under this fund.

It may be possible that Congress will appropriate more money for public works, in which case some funds any be available, but so far as we know at this time we have last years funds only to go upon, and they are all obligated.

However, you will hear from the Governor or Mr Taylor, with whom the distribution of funds rest, and the first time I have an opportunity I will look into the situation.

Trusting that Mrs McLane and the family are all well

with personal regards

Sincerely

M.C.Edmunds Sup't.

Kesilof, Llaska.

Murch 16,1934

Mr. M. C. Dimonda Supt. of Roads, mahoruge, mlacha

Deur Mr Edmonds:

Inclosed y a will find a copy of a petition sent to the Honorable Rovemor, John J. Troy, sponsored by the realients of Zasilof Lasta. We have that a will approve of such a project and will م کار کا سالم report fuvoruble on th

We have an onthe serve of this petition to The Taylor, head of the masks Road Jumispion, and after it has been given your consideration we would appreciate your forwarding the petition to Mr. Taylor, We trust in your support due to your being familiar with the permanency of this corruntly and nesecoity of this project.

Sinderely yours,

accine & Mehane

Anchorage Harch 29-1934

Mr Ike P. Taylor Chief Engineer Juneau

Dear Sir:

I am forwarding petition received from Kasilof, and signed by 46 persons, in reference to the construction of a bridge across the Kasilof River, and the building of 3 miles of road to connect the present road with the school house and settlement of the South size of the river.

Yours very truly

M.C. Edmunds Sup't.



## ANCHORAGE MARCH 29-1934

رم م

TAYLOR

JUNEAU

AM IN RECEIPT OF PATITION SIGNED BY THIRTY THREE RESIDENTS OF NAKNEK ASKING FOR SEVEN HUNDRED FIFTY DOLLARS TO DIG WELL FOR DRINKING

WATER STOP STATE PRESENT SUPPLY BADLY CONTAMINATED AND HAS BEEN CONDEMNED BY DR BERGDORFF OF KANAKANAK MID THAT SITUATION IS VERY

SERIOUS STOP HAVE NO DATA SHOWINGX SUPPORTING ESTIMATE STOP SENDING PETITION TO YOU NEXT MAIL

EDHUNDS

Anchorage March 29-1334

Mr John D. Morgan U.S. Deputy Marshal Naknek.

#### Dear Sir:

This acknowledges receipt of a petition signed by residents of Naknek, in reference to a proposed improvement of the supply of drinking sater for for the settlement.

I have sent the petition to Mr Ike P. Taylor, Chief Engineer of the Alaska Road Commission, at Juneau, for presentation to the proper authorities, and no doubt you will hear from them in due course.

Yours very truly

M.C.Edmunds Sup<sup>\*</sup>t.

÷.,

े. जू. २.

Anchorage March 29th, 1934

Mr Ike P. Taylor Chief Engineer Juneau.

Dear Sir:

I am forwarding a petition received from residents of Naknek, Bristol Bay, in reference to the drinking water used by the people of this settlement.

I suppose it was sent to me for consideration under the CWA funds, but as these funds are about exhausted and there is very little use in asking for money for this project at this time, I am forwarding the petition to you in order that you may refer it to the proper authorities.

Yours very truly

١

M.C.Edmunds Sup't. \*PETICION FOR BRIDGE AND ...

ILES ( ROAD\* Kasilof, Alaska

March 2,1934

The Honorable Governor

#### John J.Troy

Junean, Alaska

We the undersigned residents of Kasilof, Alaska, do hereby petition the Honorable Govenor, John J. Troy, of Alaska to use his influence and authority to construct a bridge suitable for vehicles across Kasilof river, the approximate distance from bank to bank at high tide is 300 feet; with three miles of road, 1 mile of road on the north sideof the river to connect with the present road at Kasilof, and 2 miles of road on the South side from the bridge to the present school site. for reasons hereto appended:

- 1- Inconveniences of the school
  - (a) Owing to pupilsbeing equally divided on each side of the river.
  - (b) It is alwaysnecessary to assist children in the crossing of the river at all times.

(c) And times that the river is impossible to cross on account of the flowing ice. II- The access of the residents on the south side of the river to the Post Cffice

and docking facilities located on the North side of the river.

(b) These said residents have difficulty in obtaining mail for a considerable length of time due to the river crossing and,

(c) Freight also is difficult to obtain during the late autumn and early spring. (d) Connecting the South settlement of the river with the North settlement by Means of this proposed road with the present road on the North side.

- III- A much neede project for the convenience of Mail Carriers and Travelers from other points.
- IV- The proposed project would aid and encourage settlers to locate homes on the south side of the river.
- This project would be an asset to the proposed Homer, Kenai, and Seward Road. ₩....
- VI- Kasilof has received no relief fund or Recovery benefits and there are several in the community who are in need of work, having had little opportunity of earning in the previous year and no prospects for the coming year.

NAME Archie P.McLene	ADDRESS	
Mrs Archie P.McLane (and 3 Children) Samuel L.Pratt	Kasilof "	Alaska "
H.P.Jensen	2 <b>1</b>	11
Elmer Stohl	<b>††</b>	**
Gilbert Johnson	HT.	r.
F.W.Rising D.V.S.	11	••
Monrad Hansen	19	**
T.M.Odale		11
Abram Erickson	r#	18
Rob. Kohrs	**	18
Ed Lovdahl	11	••
John Sandwick	19	<b>۲</b>
Mrs John Sandwick	18	••
Alex Lind	r#	· ••
Frank Harpham	11	·†
Perry A.Cole	1t	<b>!!</b>
Dorothy Cole	**	18
Mrs Perry A.Cole	( <b>1</b>	74
	' <del>*</del>	19

NAME

### ADDRESS

•		
Mrs Edw.E.Zettle	Kasilof, Alaska	
Jean Zettle	19	11
Molly Zettle	18	11
Edward A.Zettle	1t -	H
A.M. Crocker	FR.	11
Peter Madsen	19	r#
	18	14
Alex Johansen	11	r#
John Hammer	18	18
Victor Holm	14	17
Mrs G.Ness	18	19
Grace Johanson		17
William Ness	11	
Winnie Ness	11	71
Andrew Ness	**	11
August Ness	19	17
Irene Ness	11	18
Edward Ness	11	11
Gust Ness	17	71
Robert Hall	fŧ	H.
Cherles E. Sands	78	17
	18	11
Odman Korley	14	rt .
Mrs Odman Korley and four children	rŧ	18
Edward Rothe	म	19
Joyce Sandwick Alice W.Crocker	19	**
ALLUM NAVIVUAUI		

## UNITED STATES DEPARTMENT OF THE INTERIOR ALASKA ROAD COMMISSION JUNEAU, ALASKA

#### February 9, 1934

Mr. Nels Anderson Chairman, Chamber of Commorce Bethel, Alaska

Dear Sir:

Receipt is acknowledged of petition dated January 16 requesting the construction of a landing field at Bethel.

You are advised that the Alaska Road Commission's regular appropriation is not available for the construction of landing fields. Prior to last year, all the work on landing fields had been done with Territorial funds. ' However, last summer funds were made available from the Public Norks appropriation for the improvement and construction of certain fields, the specific fields being designated in the allocation of funds, and no funds are available at this time which could be used for the work you request. If additional Public Norks funds are made available for landing fields the field at Bethel will be considered.

Your petition is being referred to the Territorial Road Commission for consideration.

Very truly yours,

Ike P. Taylor, Chief Engineer.

IPT:IW CC Mr. Hesso Mr. Spach

## UNITED STATES DEPARTMENT OF THE INTERIOR ALASKA ROAD COMMISSION JUNEAU, ALASKA

January 9, 1934

Mr. H. H. Nagley Talkeetna, Alaska

Dear Sir:

Receipt is acknowledged of your letter of December 29th enclosing a petition for the extension of the present road up Peters Creek to Cache Creek.

You are advised that this project has been included among others submitted to the Public Works Administration requesting additional funds for roads in Alaska. As yet no action has been taken on this request and it is not known at this time whether additional funds for these projects will be made available.

Unless additional Public Works funds are made available especially for this project it will not be possible to extend the road as our normal appropriation is available only for maintenance and minor improvements.

Very truly yours.

IPT: MJ CC Edmunds (/

Ike P. Taylor Chief Engineer



# UNITED STATES DEPARTMENT OF THE INTERIOR ALASKA ROAD COMMISSION

JUNEAU, ALASKA January 22, 1934

ir. H. C. Henricksen, et al. Kodiak, Alaska

Dear Sir:

Petition signed by yourself and others submitted to Mr. Edwards at Anchorage has been forwarded to this office for consideration. Peply has been delayed as it was considered at one time that it might be rescible to include this project in the CTA program at Kodiak. Due, however, to the limited funds available for this type of work, this was not nessible.

Funds available for the work of the Commission are sufficient only for maintenance of the existing system and unless additional Public Works funds are obtained it will not be possible to undertake the work you request next sesson. However, in the mentium, the project will be investigated and will be considered in the allotment of fund. when available.

Very truly yours,

CC Edminds

Ike D. Raylor Chief Engineer

# UNITED STATES DEPARTMENT OF THE INTERIOR ALASKA ROAD COMMISSION JUNEAU, ALASKA

January 22, 1934

Mr. Jack Devault, Secretary Talkeetna Commercial Club Talkeetna, Alaska

Dear Sir:

Tour letter to Dr. Smith which was referred to the Governor's Office has been referred to this office for reply.

You are advised that the project to extend the present Cache Creek road up Peters Creek to Cache Creek has been included in a program of road construction submitted to the Administration of Public Works. As yet, no funds have been allotted for this project and it is not known at this time what action will be taken. It is evident, however, at this time that our regular funds will be sufficient only for maintenance of the existing system and the extension of the Cache Creek road cannot be performed unless funds are made available by the Public Works Administration.

It is noted that you state that the balance of roads in the Territory obtained funds for work. This is not entirely correct. There were a number of projects, however, for which funds were definitely allocated by the Public Forks. This group did not include all the meritorious projects by any means and it was necessary for the Road Commission to expend these funds on the projects to which they were definitely allocated.

Very truly yours,

The P. Taylor Chief Engineer

IPT:MJ

CC Edwards CC Sovernor's Office

# UNITED STATES DEPARTMENT OF THE INTERIOR ALASKA ROAD COMMISSION JUNEAU, ALASKA

December 25, 1933

Fern Gold Mining Company Wasila, Alaska

Gentlemen:

Peccipt is acknowledged of a petition signed by your company and others requesting improvement of the Palmer Fishhook road from the Matanuska trunk to the junction with the Wesila Fishhook road.

We have had a number of requests for new road projects in the Kasila-Killow Creek area and previously have attempted to provide such roads. We have felt that this was more to the advantage of the district than raising the standards of existing roads so long as they were in reasonably good shape for the existing traffic.

The work you request will be considered in preparing our program for that district this spring.

Very truly yours,

Iks P. Taylor Chief Engineer

IPT:NJ cc Edmunds

Anchorage, Alaska Dec. 8-1933

Hr Oscar Tryck Foreman Tasilla.

Dear Sir:

We are in receipt of a letter from 3d Holland and others asking for a two mile extension to the Ready Bullion road in the wasilla district, claiming that such a road will benefit certain mining properties.

You might plan on including this road in your recommendations for next season, so that we have it in mind, and at the same time I would like to have a report concerning the situation, what we are up against and whether there are any mines in the vicinity, or just prospectors.

You should also include the apur to the Eartholf mine on the upper end of /illow Greek, as the chances are that Horning will go ahead with the proposition himself if Milo Kelly is not interested.

Yours very truly

M.C.Edmunds Supt.

Anchorage, Alaska December 8-1933

Mr Hawley Sterling Ass't Chief Engineer Juneau.

Dear Sir:

I am forwarding a petition received in the last mail from Kanatak, in reference to the improvement of the road between that point and Becharof wake, together with copy of my letter to Mr H.N.Evans, and two pictures sent with the petition.

Yours very truly

N.C.Edmunds Sup't.

Anchorage Nov. 26th, 1933

Mr Hawley Sterling Acting Chief Engineer Juneau.

Dear Sir:

I am forwarding a petition received recently from Kodiak concerning the building of a road locally.

The road referred to branches off from the Mill Bay Road at the North end of town near the old experiment station, and would run about one and a half miles Lasterly towards a community potato patch where two homesteaders are located. It would probably benefit about twenty residents, and would

cost in the neighborhood of \$4,000.00. At the present time work is being prosecuted towards Kalsin

Bay, and I believe the present work is far more meritorius than the road proposed in the accompanying petition.

Yours very truly

M.C.Edmunds Sup't.

Kodiak, A 3ka Nov. 8-1933

To: M.C.Edmunds Sup't ARC Anchorage

Dear Sir:

The undersigned, your petitioners respectfully represent and show that, outside of the lisits of the village of Kodiak, and and to the Northeast there are anout fifteen families living, and that there are two homesteads on which the owners are living: that the children of one of the homesteaders and the other families durig a rainy spell are compelled to wade thro the mud to attend school: that there is dire need of a road about one and a half milew long being constructed over what is now a muddy trail: that with his present force of men we do not believe it would take your foreman but a short time to construct the road and relieve the situation and we emestly request that you instruct your foreman to perform the work.

We believe it certain that many more people and the community at large here will be more beneffited by the building of the road for which we are making this petition than by the construction of a road in any other location of Kodiak Island.

Respectfully submitted

	H.C.Henricksen Charlie Gilbert	Mr & Mrs Ed.E Odinson Henry Johnson	X
		Ernest Danielson	
	Mr *	Oscar Anderson	x
	Ben Knafs	Vm Shreeve	
	Norman Noble	Louis Dumas	x
	Albert Kraft		X
	A.G.Stowe	Bill Zharoff Mrs Paul Wokoff	X
	Pete Magnusson		X teader 5 children X
	Gus Gertson	Mrs Chris Lietz ( homes	
	Chris G. Anderson	Mrs J.C.Christenson	X steader X
X	Costia Yosheda	Ernest Magnusson home	steader A
x	Katie Olsen	Rmil Christoffersen	*
	Harry Morrison	Mr & Mrs Chris Mattsen R. Gellis	
	Fred Mahle		X
	Ed Higgisner	Harry Brown Chris Skimen	
	Mel "ant	Mrs Chas Skinner	Annie Zharoff
х	Mr & Mrs Thor Swenso		MILLE MIGTOLT
x	Ennis Nekeferoff	Mrs *	
x	Mrs Costia Yosheda	Helmer Hansen No	te: Names marked with
x	George Neheroff		iving on proposed road
x	Geo Moe		of them have whildren
x	Mrs George Moe	Dr J.N.Cannon	
X	Mr & Mrs Eli Mekroki		
X	Mike Metroken		
X		John Norton	
<u>.</u>	Martin Vilson	Harry H. Lander	
·	Larry Kukkila	Anton Krvis	

Anchorage Oct. 30th, 1933

Mr Ike P. Taylor Chief Engineer Juneau.

Dear Sir:

I am forwarding a petition received in the last mail from Ninilchik, concerning the bridge to be built and the amount of money required for relief purposes.

The project as adopted was taken up with some of the business and cannery men in the locality, and they are well pleased with the proposed work as outlined.

I am very much of the opinion that the persons with whom this petition originated are inclined to be agitators, and that the majority of the signers, who are apparently natives, do not know what it is all about.

It is evident that the people who made up the petition have xe little idea of what they are talking about when mentioning costs.

Yours very truly

M.C.Edmunds Sup\*t.

Anchorage October 21st, 1933

Mr Oscar Anderson Wasilla.

Dear Sir:

This acknowledges receipt of your letter of October 17th, concerning the grading up of your road.

We will not be able to do what we had outlined.

There one road serves several people, we have to give this road preference to one that serves a person only, and it is foolish to say that Mr Tryck will not build your road, as he is like the rest of us, and has to do what he is told.

He has spoken to me about your road, and it was understood that we would grade it when he had a chance, but the additional work we have been doing has held up the private roads.

If there is any chance we will do it for you, this fall, we will fix you up, but it will depend upon the weather.

Yours very truly

M.C.Edmunds Sup'T.

2/ icily; acaska actalies 17, 1133 ma é en en de I am mitting you a few lines Concerning my hand, I Talked ead he more ant grade my - and my their fact, and I don't really know me at where I have public the stemps is alifetely saft when the frast its sur. I have this to have it for the years and my Tryches data it seens to mant Il do it. I same ather negotiles and I can't get it but to the main stand the 9 much, you would melily Trijck dunit my soad

This fall, heaving theres no use farme to talk The their chart it as of man Then I was in d'hance They that and enclosed That any time The gavcoment same mand actioning wach me mere not to be dried to ask. now I ask far my had gradded up, which will Vanly Take 2013 day In git it all sticked dut y termined and ano the side Acade for the gradder and I will help all 2 can free I change petching all ed El do any thing do get ?. my raad graded up this fall because I meet it Had. I dant see That it is any use for me to muite the plance formuch a little jak Inder The Standings

ANCHORAGE OCTOBER 1-1934

- --

e.

30

HERMANSEN OUZINKI VIA KODIAK

**3** 

REURIEL TE HAVE NO FUNDS FOR PURPOSE ( UOTED AND IT WOULD BE BETTER FOR YOU TO

TAKE UP THIS MATTER THRO KARNES

.

EDHUNDS

# WASHINGTON-ALASKA MILITARY CABLE AND TELEGRAPH SYSTEM TELEGRAPH SYSTEM

# RECEIVED AT

18 WZA N 40 NL

KODIAK ALS SEPT 29 1934

M C EDMUNDS

-----

ARC ANCHORAGE ALS

WOULD IT BE POSSIBLE YOUR FOREMAN KODIAK COME TO OUZINKIE SUPERVISE DRAINAGE OFF SCHOOL GR-OUNDS IF ANY FUNDS AVAILABLE STOP ABOUT SIX HUNDRED FEET DITCHING TO BE DONE GROUNDS IN BAD CONDITION STOP ESTIMATE COST ABOUT TWO HUNDRED DOLLARS STOP JOE HERMSEN JR

748P

## ANCHORAGE SEPTEMBER 19th, 1933

A. R. C.

#### JUNEAU 20V'T

HAVE YOU ANY RECORD OF ANY PETITION OR REQUEST FOR ROAD FROM NORTH SHORE OF ILLAMNA LAKE NEAR SUVERSONS ROADHOUSE TO POINT ON METHALEN RIVER NEAR NONDALTON STOP BOATS UNABLE TO USE RIVER BETWEEN THESE POINTS AND ROAD FOULD BE MATERIAL ASSISTANCE TO RESIDENTS OF

LANE CLARK DISTHICT STOP REPORTED GRAVEL PRACTICALLY ALL THIS WAY STOP BUREAU OF EDUCATIONI INTERSTED ON ACCOUNT SCHOOLS STOP IF INSTRUCTED

COULD MAKE RECONNAIDDANCE ON TRIP TO DILLINGHAM STOP BELIEVE THIS MERITORIOUS PROJECT AND IF UNDERTAKEN FORK SHOULD BE DONE

14.1

BUFORE SQUIPELINT IS TAKEN FROM ILLININA,

Edmunds

Jupit, ARC.

Anchorage, October 8th, 1933

3 A. W. Level

Mr C.V.King Jasilla. Mr Isaac Moore

Gentlemen:

This acknowledges receipt of your letter concerning the location of the proposed road connecting the Bogard road with the Wasilla Fishook road.

In the event that the road is built the Road Commission will build it where, in their opinion, it will do the most good in the long run, irrespective of individual opinions.

It is obviously impossible to build roads right to the door of each person signing a petition that may be sent in, which, apparently is what some people desire.

Yours very truly

M.C.Edmunds Sup<sup>†</sup>t.

Wasilla, Alaska, Oct. 6, 1933 Mr. Edmunds, Some time ago me wrote. you asking for an outlet road Later the community sent a patition expressing a mish for a road cometing the Bogard Road and the Willow Creek Road and going through this section. If you can give us such a road me will be helped and benefited in developing our farms more than we can tell you -In order to do us any good, however, the road must be on the south side of the lakes. a road on the north side would leave us in as bud shape as mean at present. We have talked with Mr. Tryck about the road and he understands the situation and know The lay of the land. We are sure he can advise you where the road should run to

benifit all of us and to assist in developing this section of the valley. Very Truly yours Mr. and Mrs. C. V. Sting Mr and Mus Isade moose • · · · · 

الم المحمد الله الم المحمد ا

stor, Road Commission, Anchonage, Alaska. Dentlemin: a little to have univertimply signed a petition she previously signed for me in connection with proposed road to connect Gogand Load with Willow Curk Road. I undustand from ting that the of the pist petition was altered front pape after being tigned. Little you Kindly thoughe consider this as al request that our hames be removed from both Auch latters a fet tions, as what we desure to a passable road accessible to Wasilla from the Bogand Road to the wielow Cruck Masilla burning as near our home as passible, and mould like for it to serve our nighbors. This was the essence of both the letters we signed yours truly, & ac mean This Isaac move

Anchorage October 3rd, 1933

Mrs Carl A. Olson et al. Wasilla.

Dear wadam:

This acknowledges receipt of your letter of September 19th, concerning the building of a road between the Bogard road and the Sailla-Fishook road, in the vicinity of Mrs Anderson's homestead.

لوالواحد اربها الرا واليحر فتحالصه اليه

I expect to be visiting the valley before very long, and will investigate this matter at that time, so that we may have an idea of what work will be required and the cost thereof., and thus be in a position to see what can be done with available funds

....

Yours very truly

M.C.Edmunds Sup't

c.c Mr Tryck.

Warela alaska. September. 19 4 1933. The alaska Road Canimission. anchabage, alaska. Wear Siro: We are in need of road in the Sakenegel district five miles frame Wasilla This road is to sain the Bagaard Road between mile & and 5 on The Section line between Sections 32 and 31, fallouing the Section line to the lake, from these to the School Chause at Mis. anderen + then to the Willow Creek raad . I will benish 7 families. This road is aband two miles long, has been slacked mach of the may, It will save us approximately 10 miles if anyone wishes to go to the mines. It well also herefit

aheven School Children. the glan on building a school hause this winter, The Children must travel now, either by lake at trail. Please Consider This as soon as passible. Signed by: Mrs. Carl a Mr. Harry D hille Ssade Hoose le Hansen Mrs & Anderson Ser S. Mashier

Anchorage, Alaska August 30th, 1933

Mr Ike P. Taylor Chief Engineer Juneau.

Dear Sir:

. . . .

I am forwarding a petition received in the last mail concerning a road built South from the Edlund road, to the homestead of Mr C.A.Soper.

This is the road that Mr Edlund spoke to Sterling and myself about, running down towards the Inlet from his place.

It is noted that Mr Soper states three homesteaders would be benefitted by the road, whereas the petition only mentions the road as going to the Soper ranch.

I would guess that this road would cost \$5000.00, altho I have never been over the route, but this amount is approximately correct.

I am enclosing copy of my letter to Soper.

Yours very truly

M.C.Edmunds Sup't. Homer Alaska. Aug. 33.

The Alaska.Road Commission.

Juneau Alaska.

We the undersigned residents of Homer and vacinity wisk here-by to call to the attention of The Alaska Road Commission that there *been* is now, and has for some years past, an urgent need of repair, or maintainance work, most especially and specifically, on the west end of The Homer road. This west end of the road here designated has not at any time been repaired, or was it constructed, by The Alaska Road Commission time been repaired, or was it constructed, by The Alaska Road Commission although an especial request, or petition, was sent in two years age fight

this purpose in view.

This west end of the road here designated starting on the west side of The Homer Slough, and running appreximately two and one half miles in a north-westernly direction ends at, or near Stanton Shafer's residence. This road for ever half of its length is less than half of its necessary width and is entirely lacking in drainage or culverts, so its necessary width and is entirely lacking in drainage or culverts, so its during nine or ten mentas at the year it is very difficult, and almost impassible for vehicles or intervents.

The side of the people of this community, as the post office and the usual boat landings for passengers, freight and mail are located on the west side of The Slough. And se, it would seem obvious that this west end of the road, before designated, be adequately repaired for the needs of the community and more especially for the needs of the people living on the west side of this district. We therefore respectfully request The Alaska Road Commission to consider this matter at their earliest con-

venience

6. J. Walli PHenny Bower T.J. Shelford. Oscor Munson Jawun al Slanm Stanley Shafer Mus Munson Tomi Collina Mr. Hannah Rlockenteger Mac Harrington Afred anderson Chas. Miller. Hadys decty albert Farming Bertha Munam mas albert Farming Jan Barrow d. Thurston Soul Bechteli Sust anden 1 A Can fima. Bechter Robert Hum Jose S. Lund War Hunter Chie Lund 1 Condina Stanley Millen Chor. 14: Departe Piter Mulsins Mas Nilsing

MMMal Cum Seldour Mu E. J. Halli Ech Underson Chas Caricked and in R.B. Gray, E geffin H. Ohlsen Mir p. M. Mardand m. mlia Million Onling Marcuss A. R. Cuillerre

Wasilla alaska aug 25 - . 3 Mr. Edwords auchorage, alacka, Dear Sir I am enclosing Petetion for for . There are three Homesteader to Benevit by this road at present and will open up The Homesterd land also is good location for road to Tide Water. I will appreciate it very much if you can assist me in giling a road. I remain yours They 6 a Soper Wasilla ohusen

یک د محسب میچند از این از آموان از داد کارده در محسب این از به از میشونده و به میکندهگی محمد میک میکند. میکند میرمد می این

- ----

Anchorage, Alaska, July 7, 1933. ····

Hr. Ike P. Taylor, Chief Engineer, Juneau, Alaska.

Doar Sir:

# Fick Hoad (proposed) Spur off Fishbook-Falmer road.

Four families are petitioning for a road North of route 35-B, Palmor Fishhook, between the Fasilla-Fishhook road and the Matanuska Trunk road, as follows:

> - Falk Harried (two children) X.B.Tilson Bachalor Wa. Grow • J. C. Grow •

It would take  $1\frac{1}{2}$  miles of road to serve these people, but construction of 3/4 mile would be sufficient for the time being.

The estimated cost of building 3/4 mile of road is as follows:

3/4 miles clearing, 40 ft. wide 3.6 acres 3 \$80.00 .... \$288.00 " grubbing 2.8 125.00 350.00 grading 1262.00

3 1800.00

Yours very truly,

N. C. Edmands, Sup't.

MCE:BC

ALASK ROAD

Anchorage July 7th, 1933

Mr Ike P. Taylor Chief Engineer Juneau

Dear Sir:

Spur off Moose Creek road- 27 miles.

There are five active settlers laying to the lest of the old Palmer-Moose Creek road, and North of the Palmer-Fishook road, who are in need of a road, as follows:

	- Nonahan - Lossing Horace Defoe - Lawrence - Torsak		Marri Batch		three chidren two "				
	The esti	imated	d cost	of this	road	is as	fol	lows:	
••••	Clearing Grubbing Grading	2 '	les 40 • 30 • 24	ft wide "	9.7 7.3	acres "	3	3100. 150. 1517.	\$ 970.00 1095.00 3035.00
	and the second	· · · · ·		•	:'	-			\$5,100900

This road would not be a continuation of the road built thro the Adam derner homestead, but would branch off the old Moose creek road about one half mile from the Palmer-Fishook road.

Further investigation would be made before this route was definitely decided upon, this seemed to be Mr Snodgass's preference, but it might be that the continuation of the Werner Branch towards Moose Creek might be serve the different parties interested, also a considerable number of others not mentioned living to the North.

Yours very truly

M.C.Edmunds Sup't.

Anchorago, Alaska, July 7, 1933.

Ur. Ike P. Taylor Chief Engineer, Juneau, Alaska.

Dear Sir:

#### Extension of Edlund Road - West.

There are four families homesteading to the Wast of the Edlund road who have petitioned for a road, as follows:

- McHenry	backelor
J. T. Silson	married (two children)
- Alonzo	bachelor
Jacobsen	•

It would take 12 miles of road to serve these people. Some years ago a right of way was cut along the section-line for a road, this work being done by parties interested, in good faith figuring this as a contribution towards roadwork.

The route along the section line, however, follows along the lower end of a slope and appears to be very swampy, and a poor location, about the worst place one could find.

Another route could be followed along high ground; this would require additional clearing, but as the route along the section line is not grabbed this would be the only additional expense.

The route along the ridge goes through ground belonging to J. F. Edlund, who stated he would have no objection to the road going that way.

The estimated cost of this road follows:

12 miles of road; clearing 40' wide, graded 24', no surfacing.

Clearing	74 acros	\$ \$100.00	3 725.00
Grubbing		150.00	825.00
Grading,	12 miles	1500.00 mile	2250.00

TOTAL \$ 3800.00

#### Yours wory truly,

Anchorage June 7th, 1933.

Mr Ike P. Taylor Chief Engineer Juneau.

Dear Sir:

. . . . .

In reference to the work on the roads around the dasilla district.

While the Gold Chord interests have signified their willingness to contribute towards the cost of the proposed fillow Creek spur, no word has been received as to Mr Mblo Kelly being in a position to put up his share of the money, and it does not appear as tho this project will be started this summer.

Even with the construction of the /illow Creek spur, the amount alloted for the Jasilla district provided for a very short season this year, and, if this road is not started it is estimated that the money for this locality will be exhausted at the end of July.

If this money could be used on another route it would provide a months longer employment for a crew, and could be used to very good advantage on the Vasilla-Knik road, which needs regrading badly.

In conversation with Mr Hesse when he visited Anchorage last month, he said there was a possibility of some money being available for some roads serving new settlers in the valley, therefore I am forwarding estimates for projective roads which are needed and are recommended by Mr Snodgrass as being the most important projects to be considered when funds are available, and which I also think are very deserving.

The estimates consider a graded road only, with clearing 40 feet wide and a 24 foot roadway.

Yours very truly

M.C.Edmunds Sup'tl

#### April 17, 1933

Sr. Chas. W. Smith et al P. O. Box 9 Anchorage, Alaska

Dear Sir:

A petition signed by yourself and a number of other residents of Anchorage and vicinity for the extension of the Blueberry Lake Road has been referred to this Confission by Hon. Robert S. Bragaw.

You are advised that in view of the very limited funds available for our work this season, it will be impracticable to undertake the construction of any new mileage, the funds available being required for maintenance and improvement of existing projects.

Your petition is being referred to the Territorial Board of Road Commissioners for its consideration.

Very truly yours.

Ike P. Taylor, Chief Engineer.

IPTIIN CC Territorial Board Senator Bragaw Mr. Edmunds

Wasella. alaska. apu. 13. - 3 3 My dear mu. Edmande. We new settles in the Fairview district hope you will co-operate with us and use you influer co in Lelping is get a rope into our section. allas Will you not pay us a disit while in our vicinity and look over our protoced roadway. and get act quainted. I We are the to keep develop the valley not first to work an hill aled leave it. and hope to interest you in our behalf- yours Truly Mut Mrs J. J. Wilson't Earl Mc Henry

March 6, 1933

Col. O. F. Ohlson, General Manager The Alaska Railroad Anchorage, Alaska

Dear Sir:

Receipt is acknowledged of your letter of February 25 inclosing a petition signed by residents of the Matamuska Valley for new roads in that territory. A similar petition had previously been forwarded to this office by Mr. Snodgrass and we are inclosing a copy of our reply to him, for the information of the petitioners.

The desirability of constructing these short roads is recognized by this office but in view of the reduction in the funds available for such work, it is very improbable that it can all be undertaken during the coming season. An effort will be made to provide a part of the roads requested providing the residents are willing to cooperate on the basis outlined in our letter to är. Snodgrass.

Very truly yours,

Ike P. Taylor, Chief Engineer.

LPT:IN CC Mr. Edminds Inc. 1 (copy of letter)

March 8, 1933

Mr. George T. McMahon, President Alaska Exploration and Mining Co. Peters Creek Placer Company Box 136 Pullman, Washington

Dear Sir:

This will acknowledge receipt of your letter of February 24 concerning the Peters Creek Trail.

I am glad that the improvements we were able to accomplish last season on this trail proved of some value in your operations.

We shall have approximately the same amount of money available for all of our work this year as last and have tentatively allotted to the Talkeetna section the same amount of money as was allotted last season. We hope to make further improvements on the Peters Creek Trail to facilitate the movement of freight by tractors.

Very truly yours,

Ike P. Taylor, Chief Engineer.

IPT:IW CC Mr. Mcannda

NG

Anchorage March 6th, 1933

Mr Milo Kelly

Wasilla.

7

Dear Sir:

In reference to our conversations last fall, concerning the building of a road from somewhere near mile 7, on the road leading from the Fishcok Inn to the mines on Craigie Greek, to the head of Tillow Creek.

Wy understanding was that you would be prepared to cooperate in the building of the road, and I would like to be advised concerning the amount of money you would be prepared to contribute, as soon as convenient, so that I might transmit this information to our main office, for their consideration during the time the various routes are being considered, and plans made so that the work can be started when the season permits, provided, that financial arrangements are satisfactory.

Yours very truly

M.C.Edmunds Supit. San Francisco, California IOI Cervantes, Boulevard. February 14th., 1933.

Mr.M.C.Edmunds Sup.Alaska Road Com. Anchorage,Alaska.

Dear Sir:-

The Cache Creek dredge will be operated this season by Mr.F.J.Engelhorn and he plans on hauling his supplies to Peters Creek with a ford truck and from there will wagon in to GacheCreek with a team of horses but I understand from Peters Creek to Cache Creek the earth has sluffed along the grades, especially on the Nindy Hill. If not asking too much of you I wish you would have the road commission clear out these places as much as possible. Mr.Engelhorn will have several tons going in during the Summer and anything you can do to assist him will be appreciated. Mr. Engelhorn will call on you some time around the first of March, when he stops over in Anchorage to have the dredge and power plant insured with Mr.Farwater .

I plan on going North some time in July and will give you a call when I pass through Anchorage.

Very truly yours

J.C. Murray fle Mucan

#### ALA 3KA ROAD COLLISSION

Anchorage, Alaska March 4th, 1933

Mr J.C.Murray 101, Cervantes Boulevard San Francisco, Cal.

Dear Mr Murray:

In reference to your letter of February 14th, concerning Mr Engelhorn and the dredge operating on Cache Creek this summer, I have it in mind to make repairs to the road from Peters Creek to Cache Creek this summer, especially the grade along /indy Creek, the road down on the right limit of the creek, and repairing of the bridge across Cache Creek, provided there is no hitch in our appropriations.

So far Mr Engelhorn has not shown up at the office to date but I will be very glad to do anything possible to help him out. In regard to putting a truck on the road, I think this would be a mistake, as the road is not surfaced sufficiently to carry a truck.

We have a truck on the road, but it is used only in the spring, and then adjacent to gravel pits, where it can make its own road as it goes, otherwise we lay it up, as it would spoil the road and be the means of wasting a lot of time getting stuck in the many soft places located along the road.

The only equipment suitable for this locality is a tractor, which will go places where a horse cannot go, and, if it does get stuck, can always be gotten out under its own power.

There are two energetic outfits working on Peters Creek, and both of them have tractors to do their freighting, besides many other jobs in their mining operations, and I am sure the only suitable equipment for the Cache Creek dredge company would be a tractor, and I would recommend getting nothing smaller than a Best thirty.

Thanks for the card you sent at Christmas, we will be very pleased to see you later on in the season, on your way in.

Yours very truly

M.C.Edmunds Supit.

Anchorage March 6th, 1933

Mr Horning Gold Chord Mines Wasilla.

Dear Mr Horning:

In conversation with Mr Chas Bartholf last fall, he informed me that your company would be opening up some ground at the head of Villow Creek duringnthe coming summer, that you would want a road built up the creek, and that, in order to get the work started, you would be prepared to contribute towards the cost of construction.

I would like to be advised whether you are still interested in the construction of this road, and, if so, how much money you would contribute towards the cost, so that I may transmit this information to our main office, during the time funds are being apportioned to the various routes.

If satisfactory financial arrangements can be made, plans can then be formulated for doing this work as soon as the season permits, so that you get the benefit of the work as soon as possible.

Yours very truly

476

M.C.Edmunds Supit.

February 27, 1933

Mr. M. D. Snoggrass Agricultural Development Agent The Alaska Railroad Anchorage, Alaska

Dear Sir:

Replying to your letter of February 17 with attached petition concerning three proposed roads in the Matanuska Valley, we can only say that funds will undoubtedly be less this year than last and that the numerous roads in the Matanuska Valley are yearly becoming an increasing burden on maintenance funds.

All of the roads in the Matanuska Valley are either cooperative or territorial projects and the petition has therefore been taken up with Mr. Hesse, Territorial Highway Engineer, who is in accord with the Alaska Road Commission in feeling that if the citizens are willing to do all of the clearing and grubbing to the satisfaction of the Alaska Road Commission the work on new projects in your section should then be completed with government and territorial funds.

You are authorized, therefore, to tell any of the petitioners interested that new projects will be taken up on this basis if and when funds are available and after money has been provided for maintenance on existing roads.

Very truly yours,

Ike P. Taylor, Chief Engineer.

CC Mr. Hesse Mr. Edmunds

Anchorage February 6th, 1933

Mr Ike P. Taylor Chief Engineer Juneau.

Dear Sir:

I am forwarding a petition received in the last mail from various residents of Wasilla and the Matanuska valley, relating to keeping the road between Wasilla and Matanuska open during the coming winter, and a copy of my acknowledgment.

Yours very truly

M.C.Edmunds Suptt.

Anchorage February 6th,1933

Mr Jas.3t. Clair et al Wasilla.

Dear Sir:

This acknowledges receipt of your letter enclosing petition requesting that the road between Jasilla and Matanuska be kept open during this winter, signed by numerous persons living in the valley interested in keeping the road open.

At the request of the Matanuska School board, some time ago, instructions were given to the person in charge of plowing out the Matanuska School route, to open the road between Matanuska and Masilla, in order that high school children might continue travelling between these places, and attend school.

while it is the intention to keep this road open, if reasonably possible without the expenditure of too much money, the Matanuska School route will be given the preference when it happens that both roads need plowing after storms.

Yours very truly

N.C.Edmunds Supit.

#### PETITION

TO THE TERRITORIAL ROAD COMMISSION and PARTICULARLY TO MR. EDMUNDS and MR. TAYLOR, COMMISSIONERS.

337

WE THE UNDERSIGNED, homesteaders, farmers and citizens of the United

States, do hereby respectfully petition you for the following described road service during the winter season of 1932 and 1933.

WHEREAS: It appears that communication, transpostation and mutual business affairs is necessary between WASILLA MATANUSKA and the PALMER communities and that there is a milage of approximately six and one half miles of roadway between WASILLA and the junction of the MATANUSKA-PALMER road and that of the WASILLA-FINGER LAKE road at a point usually designated as the "Forest Hall" near the Matanuska-Palmer road:

THEREFORE: we petition you, to use your equipment in keeping the milage open from Wasilla to the point above mentioned, it appears to all of the undersigned, that using the equipment of the Commission that this could be cared for at a very reasonable expense and that the great benefit which would accrue to the undersigned homesteaders and farmers would mean the upbuilding and betterment of the entire Matanuska Valley, a considerable number of the undersigned would be completely without transportation and contact with points where supplies and mail could be had unless the service asked for can be had.

THEREFORE, we very repectfully petition you that during the present winter months that, using your tractors or plows etc., that you endeavor to keep the above mentioned roadway open for the use of automobiles and other means of transportation.

NAME	OCCUPATION	ADDRESS	····
Jas. St. Clair	Farmer	Matanuska	
Swan Edlund		Wasilla	
Oscar W. Anderson		Latanuska	
J. R. Griffith	<b>10</b> 7	H Constant	
Paul Stringfield	*	•	
Chas. Marino		` <b>n</b>	
B. B. Veeck	•	<b>H</b> _	
John G. Johnson	-	Wasilla	
Nellie St. Clair	M · · · ·	**	
Hugo E. Ueeck	Trapper	21	
ars. 0. 0. Arogh		<u>Matanuska</u>	
0. 0. Krogh	Pestmaster	±4	
A. M. Trent	Gen. Merchant		
B. J. Lassing	Farmer	*	
C. E. Curtis	Teacher	*	

Respectfully submitted by the undersigned: Homestadders, Farmers and residents of the Matanuska Valley.

		a galaxies	<i></i>	••
a ser a re		· •••		4.
	•·		· ·	· · / ·
				· · ·
		· ·		
				•
			~~~~~~~~~~~~~~~~~~~~~~~~~~~~~~~~~~~~~	
	NALE	OCCUPATION	ADDRESS	
	L. E. Ely	Foreman	Matanuska	
	J. B. Edmundson	• • • • • • • • • • • • • • • • • • •	tê.	
	G. D. Cope	Rancher	<b>H</b>	•
	Jim Sherlock	Laborer	**	
	M. J. Edmundson	Rancher	<b>14</b>	
	C. J. Hunt	Exp. Farm		
	S. B. Cook	Rancher		
	L. U. Cole	Unemployed		
	E. C. Lamp	Farmer		•
	B. B. Burroughs	Exp.Farm (Supt.)	Wasilla	•
	Gerrit & Mrs. Snider		W&Slila W	
	G. S. Herning	Clerk in Store		
	Clyde Burkett	Miner & Millman Laborer		
	Thomas McNeil P. J. Nuslark	Laborer Liner	**	
	C. L. Cadwallader	Freighter & Hotel	4	
	Gus Swanson	Freighter	, ti	
	A. Hendrickson			
	Eva Herning	-	₩.,	
	Mrs. C. L. Cadwallade	<b>r</b>	*	
	Howard W. Wilmoth	U.S. Commissioner		
•				
			•	
	. <b>-</b>	·		

• .

,

.

.

. . .

· ·